Communities in Motion (CIM) Development Review Checklist

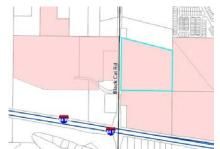
Development Name: Avani Neighborhood

CIM Vision Category: Future Neighborhood

Consistent with <u>CIM</u> Vision?

New Households: 256 New Jobs: 0

YES





Safety

How safe and comfortable is the nearest major road (minor arterial or above) for bicyclists and pedestrians? Analysis is limited to existing roadway conditions.

Black Cat Road

Pedestrian level of stress

Bicycle level of stress



Economic Vitality

To what extent does the project enable people, government, and businesses to prosper?

Economic Activity Center Access

Impact on Existing Surrounding Farmland

Net Fiscal Impact







Convenience

What services are available within 0.5 miles (green) or 1 mile (yellow) of the project?

Nearest bus stop

Nearest public school

Nearest public park



Quality of Life

Checked boxes indicate that additional information is attached.

Active Transportation

Automobile Transportation

Public Transportation

Roadway Projects



Improves performance



Does not improve or reduce performance



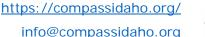
Reduces performance

Comments:

Based on the site plan provided, COMPASS has no additional comments.

Who we are: The Community Planning Association of Southwest Idaho (COMPASS) is the metropolitan planning organization for Ada and Canyon Counties. This review evaluates whether land developments are consistent with <u>Communities in Motion</u>, the regional long-range transportation plan for Ada and Canyon Counties. This checklist is not intended to be prescriptive, but rather a guidance document. Past checklists are available <u>online</u>. See the <u>Development Review User Guide</u> for more information on the red, yellow, and green checklist thresholds.







Complete Network Appendix

Checkmarks (✓) below indicate suggested changes to a site plan, based on the <u>COMPASS</u> <u>Complete Network Policy (No. 2022-01)</u>. Both the Complete Network Policy and site-specific suggestions are intended to better align land use with identified transportation uses in the corridor. Please see the Complete Network <u>map</u> for primary and secondary uses for roadways (minor arterial and above) in Ada and Canyon Counties.

Corridor Name: Black Cat Road

Primary Use: N/A

Secondary Use: N/A


Bicycle and Pedestrian Infrastructure

✓ Provide sufficient and covered bike parking near destinations

Fiscal Impact Analysis

Below are the expected revenues and costs to local governments from this project. The purpose of this analysis is to help the public, stakeholders, and the decision-makers better manage growth.

Capital and operating expenditures are determined based on service and infrastructure needs, including persons per household, student generation rates, lot sizes, street frontages, vehicle trip and trip adjustment factors, average trip lengths, construction values, income, discretionary spending, and employment densities.



Disclaimer: This tool only looks out 20 years and does not include replacement costs for infrastructure, public utilities, or unfunded transportation needs in the project area. More information about the COMPASS Fiscal Impact Tool is available at: https://compassidaho.org/fiscal-impact-tool/