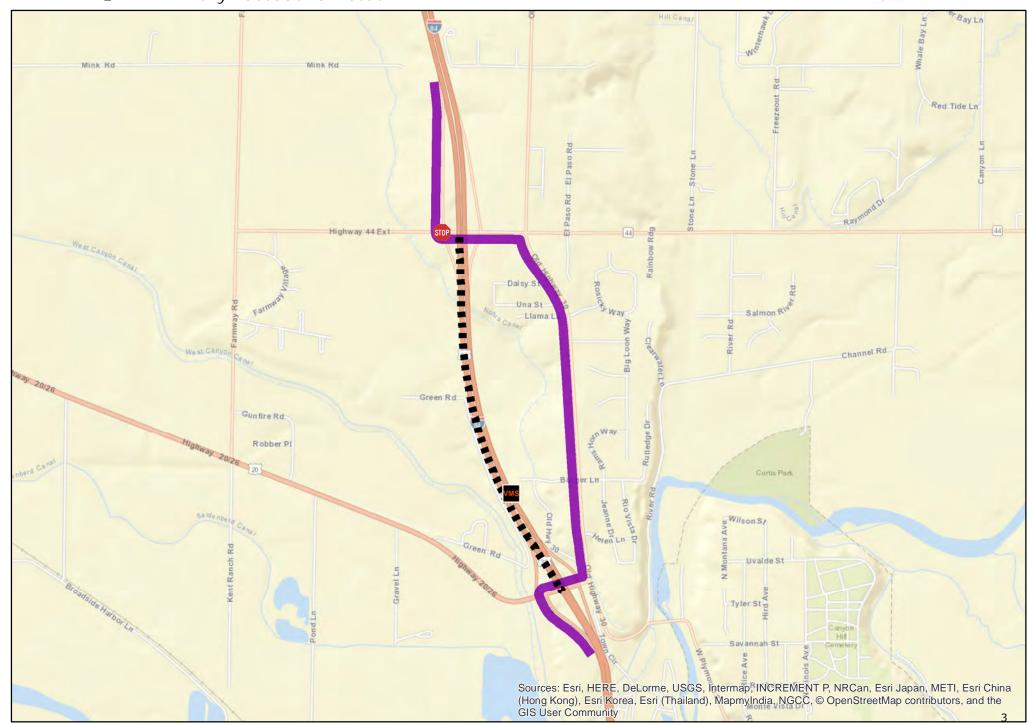


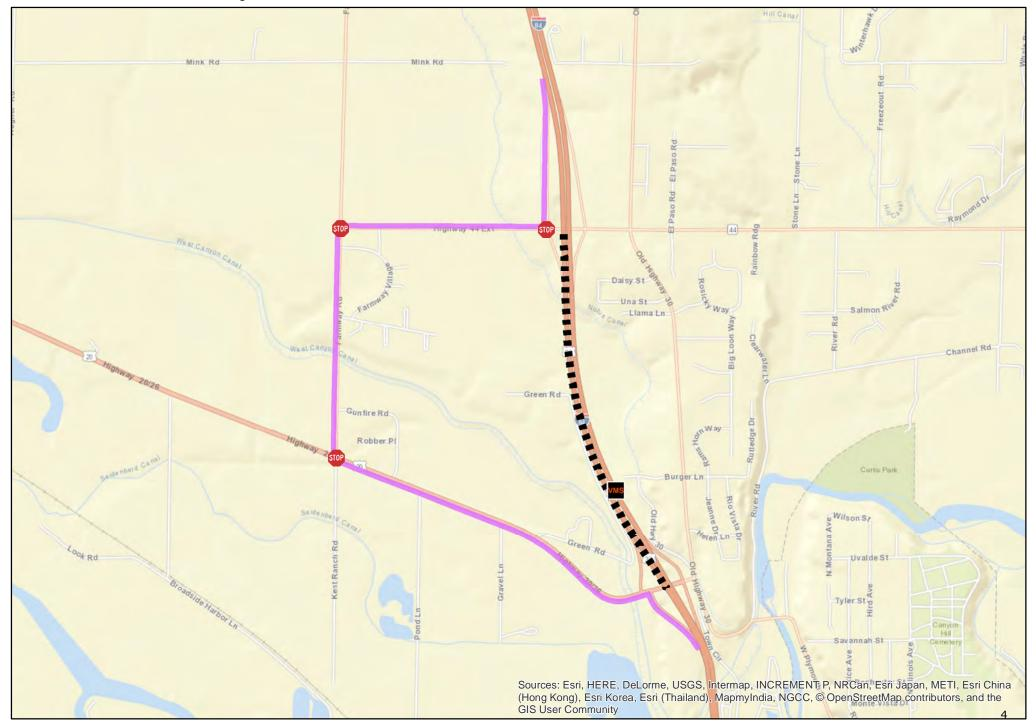
Hwy 44 to US 20/26 : MP 25 - 26 Primary Eastbound Detour





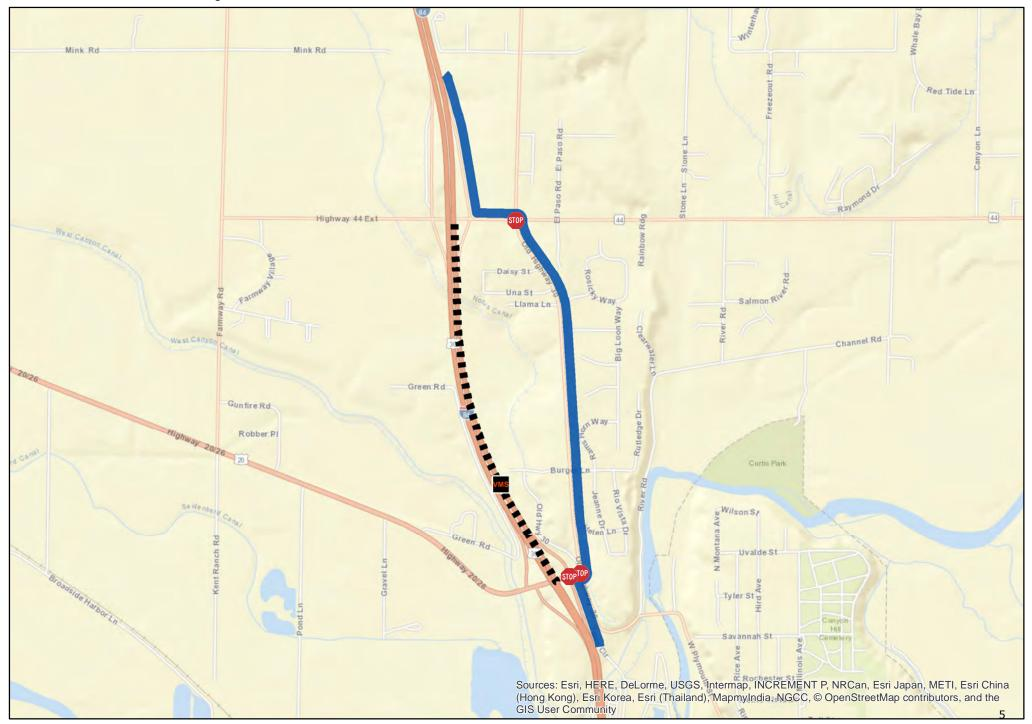
Hwy 44 to US 20/26 : MP 25 - 26 Secondary Eastbound Detour





Hwy 44 to US 20/26 : MP 25 - 26 Primary Westbound Detour





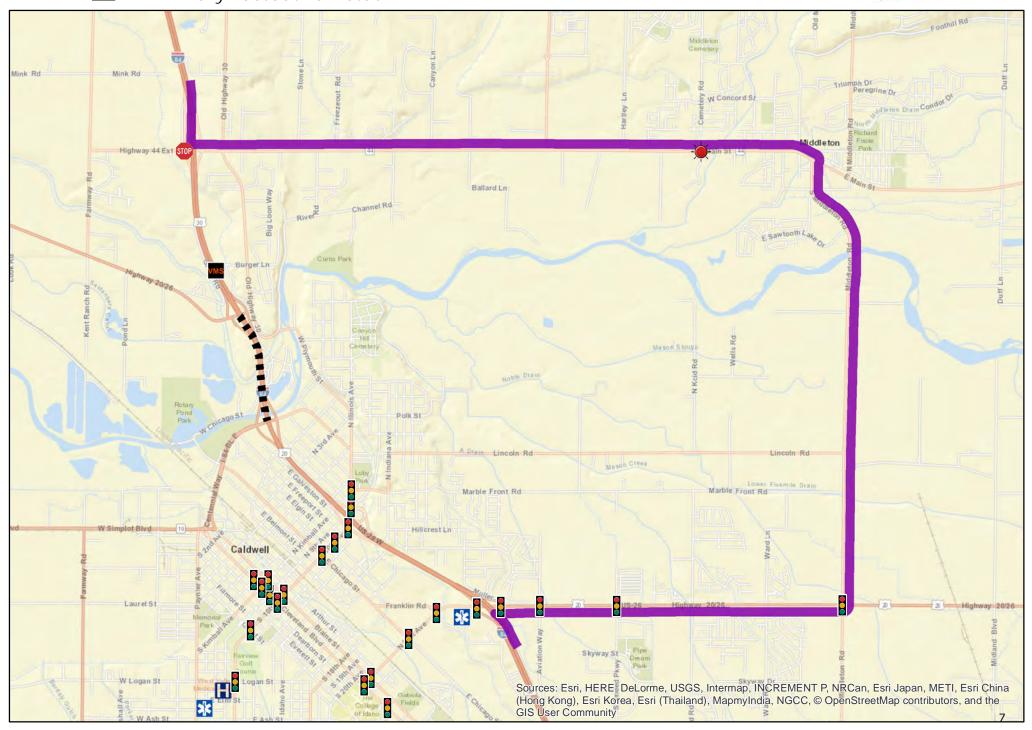
Hwy 44 to US 20/26 : MP 25 - 26 Secondary Westbound Detour





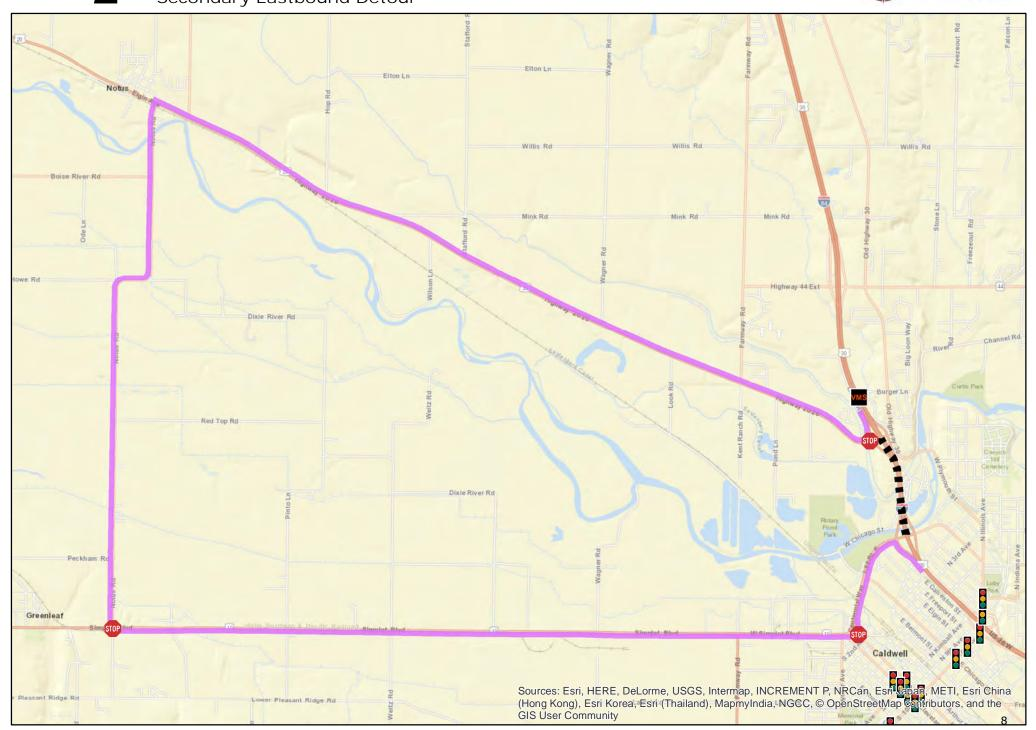
### US 20/26 IC to Centennial IC: MP 26 - 27 Primary Eastbound Detour





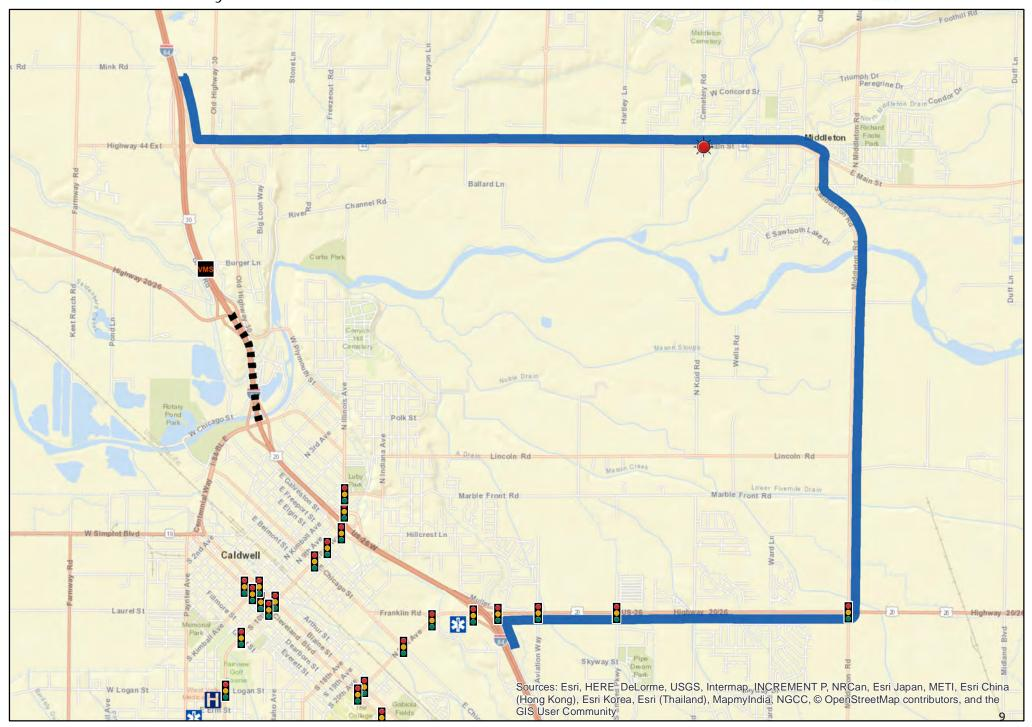
#### US 20/26 IC to Centennial IC: MP 26 - 27 Secondary Eastbound Detour





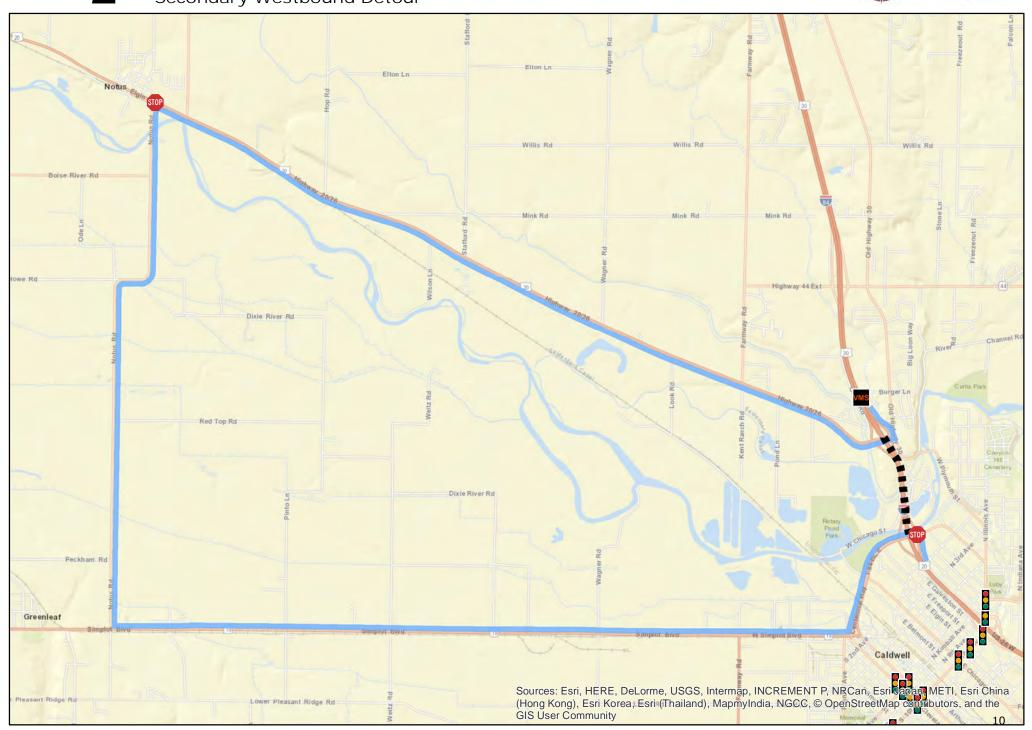
## US 20/26 IC to Centennial IC: MP 26 - 27 Primary Westbound Detour





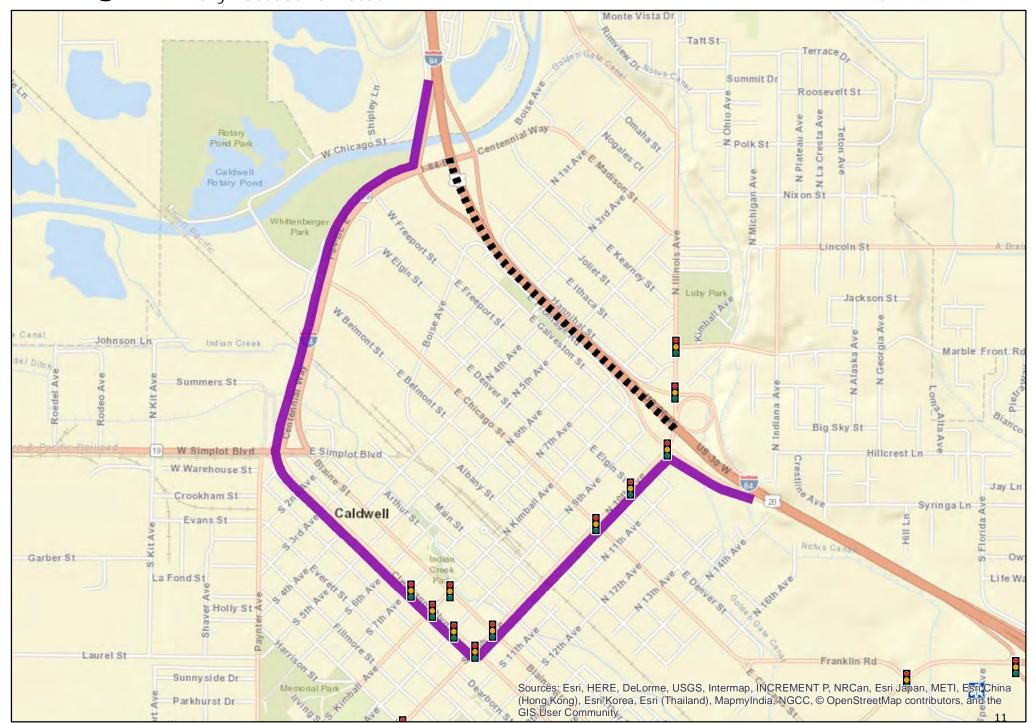
# US 20/26 IC to Centennial IC: MP 26 - 27 Secondary Westbound Detour





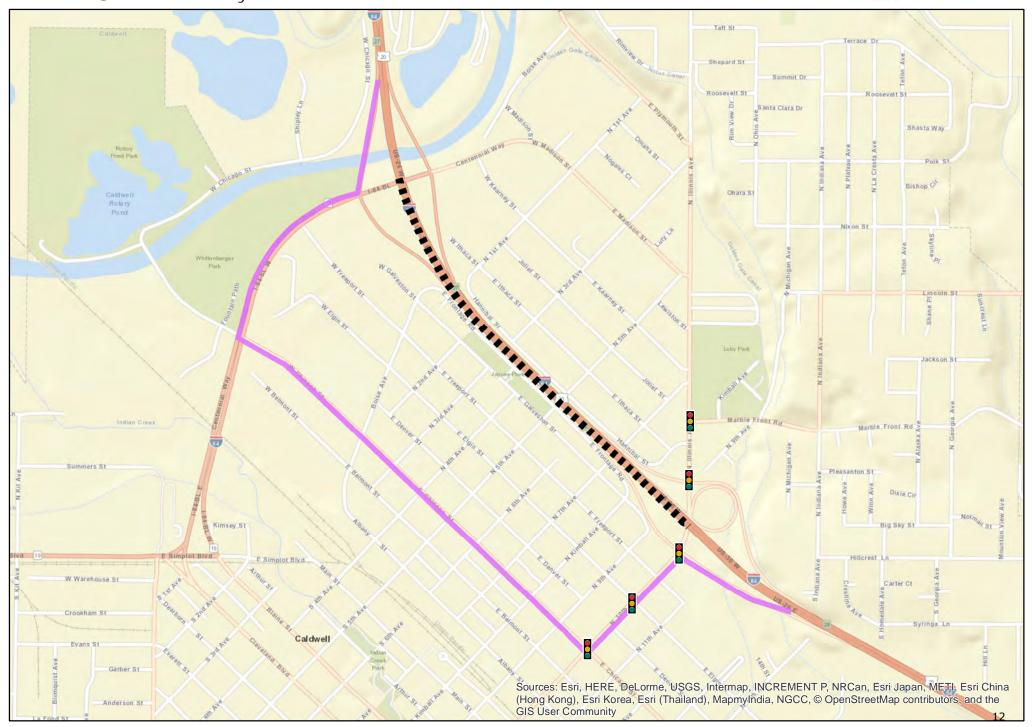
Centennial IC to 10th Ave (Exit 28): MP 27 - 28 Primary Eastbound Detour





Centennial IC to 10th Ave (Exit 28): MP 27 - 28 Secondary Eastbound Detour





# Centennial IC to 10th Ave (Exit 28): MP 27 - 28 Primary Westbound Detour





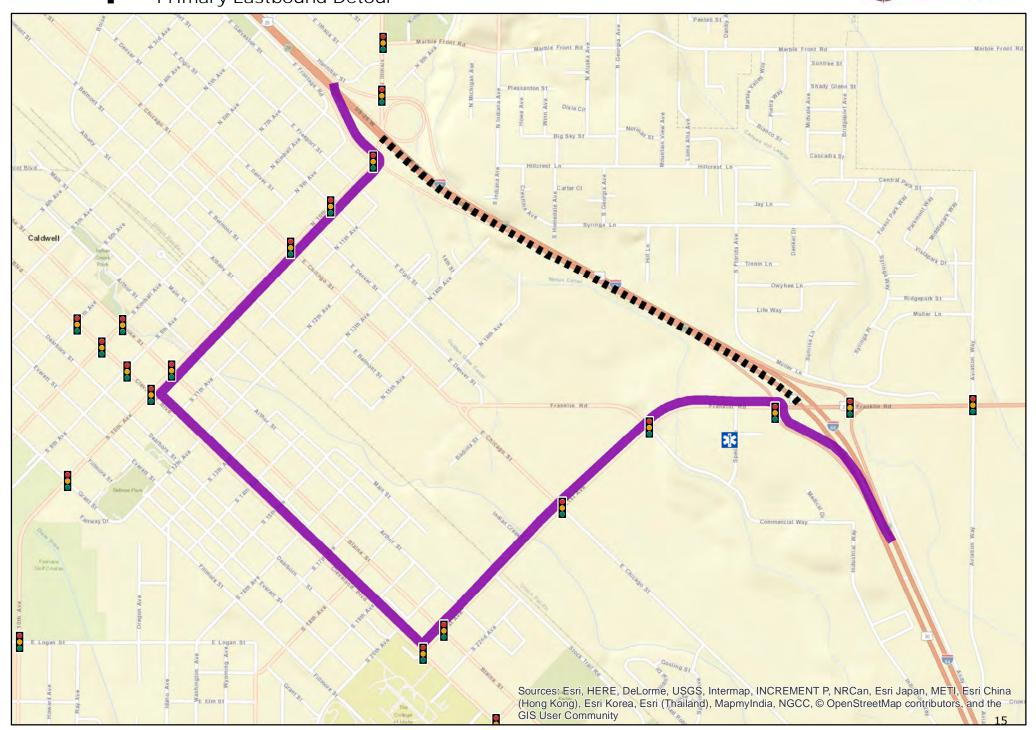
Centennial IC to 10th Ave (Exit 28): MP 27 - 28 Secondary Westbound Detour





10th Ave (Exit 28) to Franklin Rd IC (Exit 29): MP 28 - 29 Primary Eastbound Detour





10th Ave (Exit 28) to Franklin Rd IC (Exit 29): MP 28 - 29 Secondary Eastbound Detour





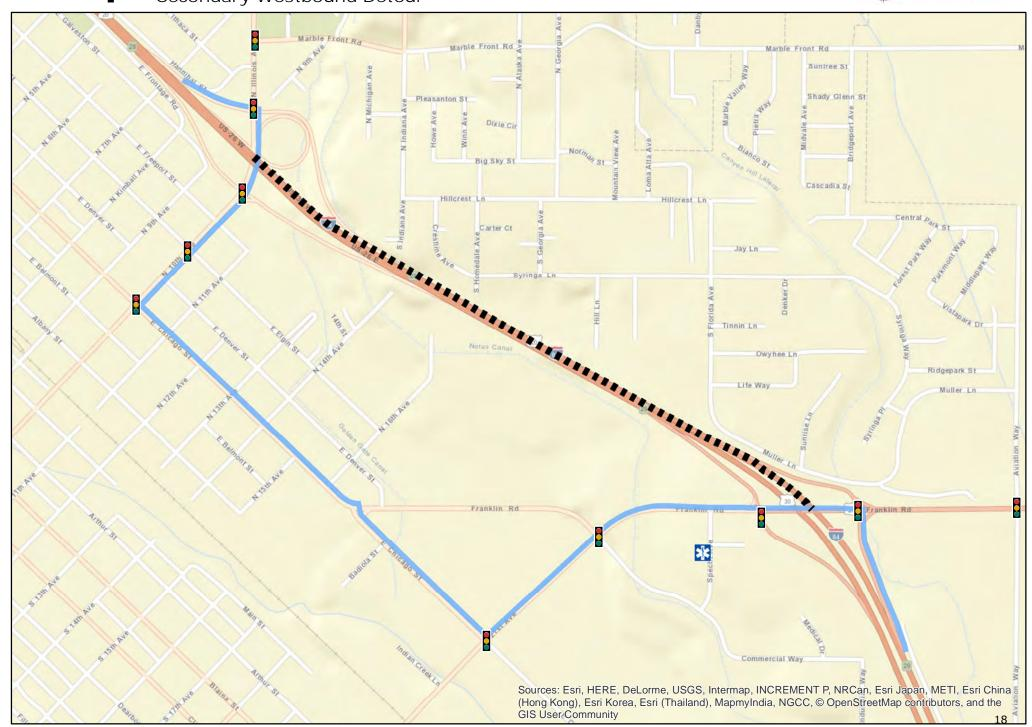
10th Ave (Exit 28) to Franklin Rd IC (Exit 29): MP 28 - 29 Primary Westbound Detour





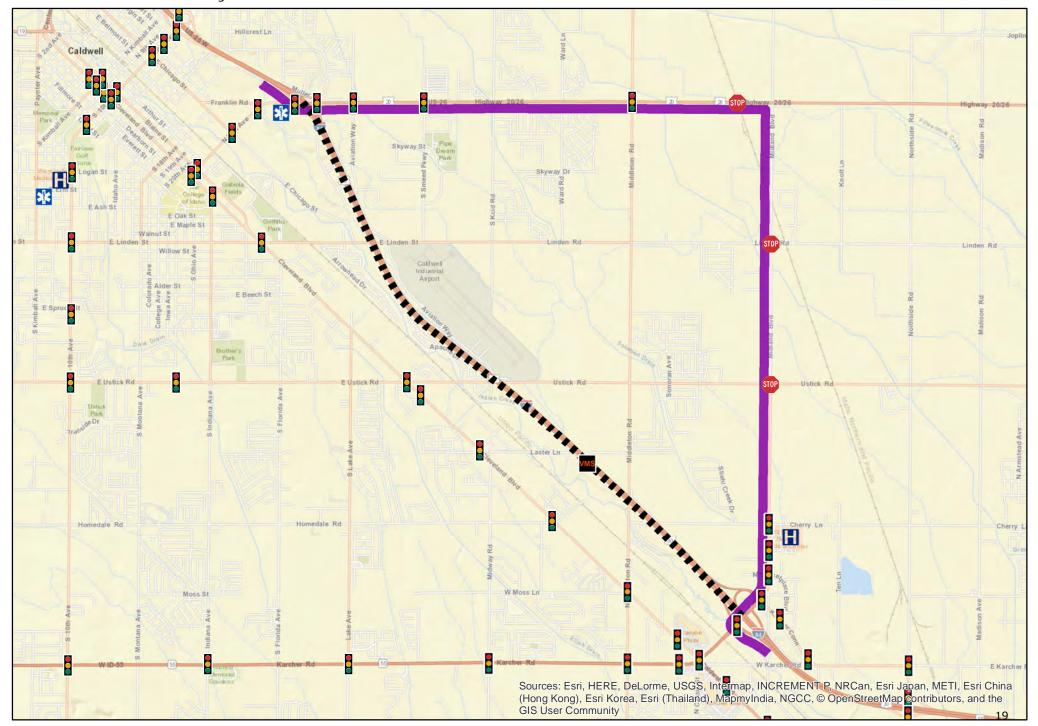
10th Ave (Exit 28) to Franklin Rd IC (Exit 29): MP 28 - 29 Secondary Westbound Detour





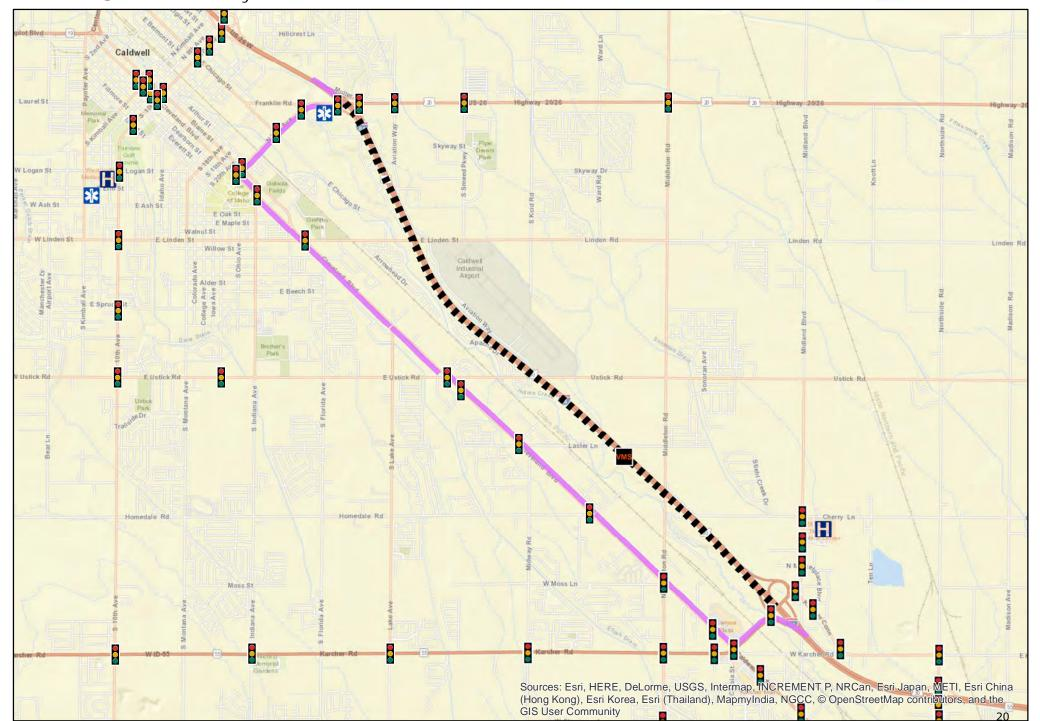
Franklin Rd IC (Exit 29) to Karcher Rd IC: MP 29 - 33 Primary Eastbound Detour





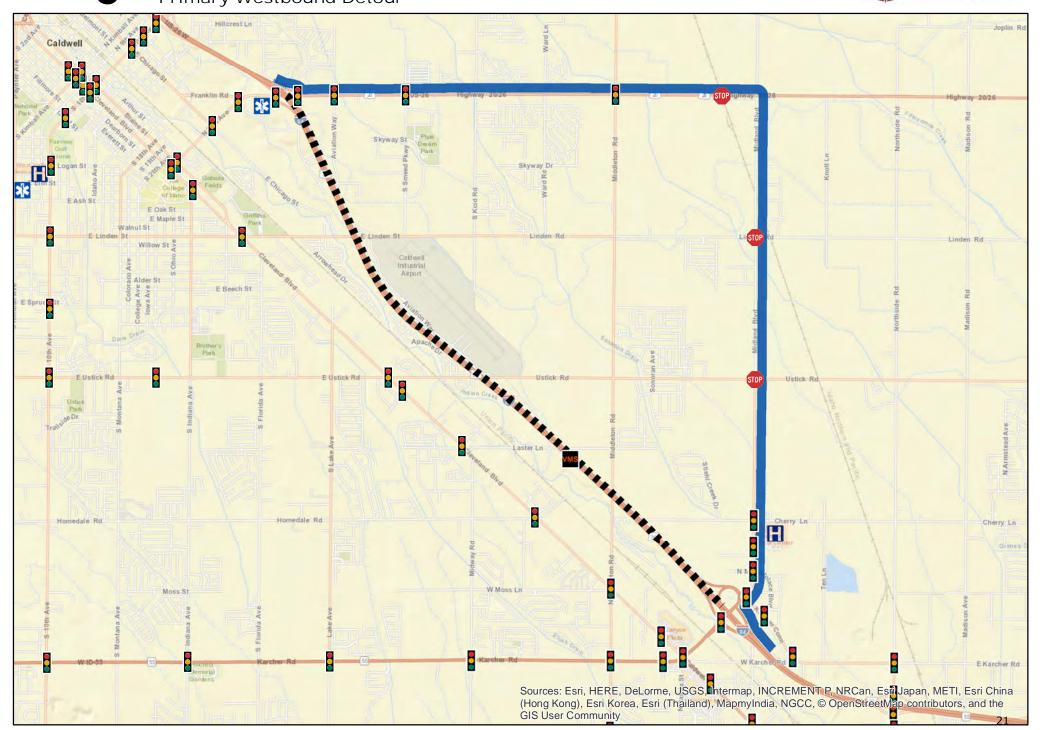
Franklin Rd IC (Exit 29) to Karcher Rd IC: MP 29 - 33 Secondary Eastbound Detour





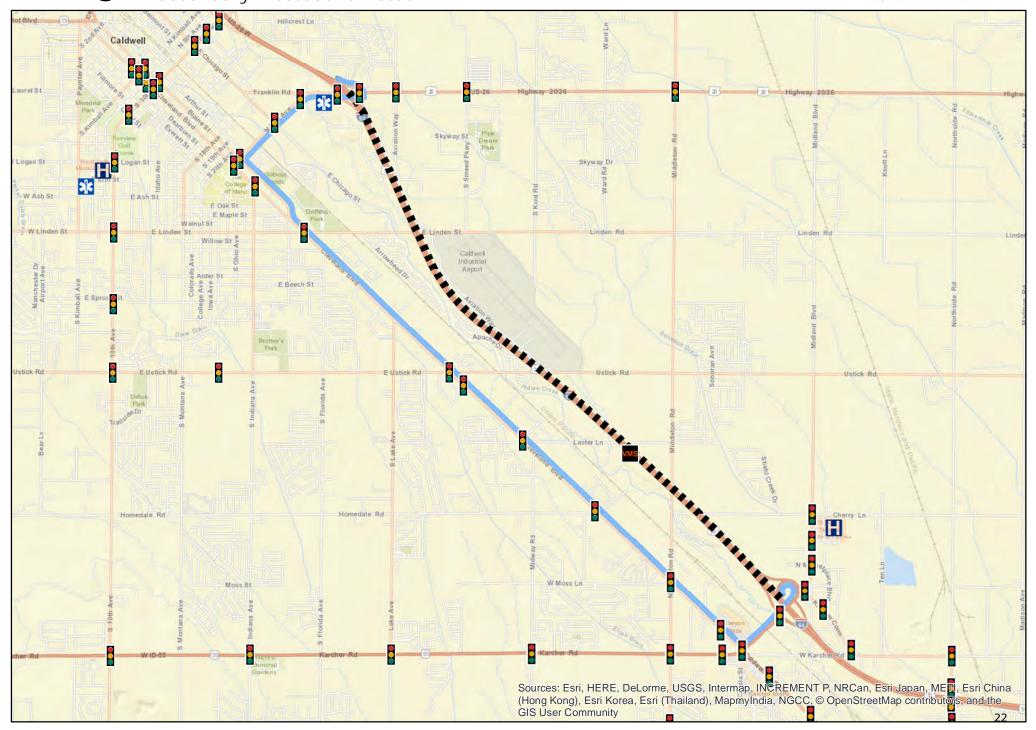
Franklin Rd IC (Exit 29) to Karcher Rd IC: MP 29 - 33 Primary Westbound Detour





Franklin Rd IC (Exit 29) to Karcher Rd IC: MP 29 - 33 Secondary Westbound Detour

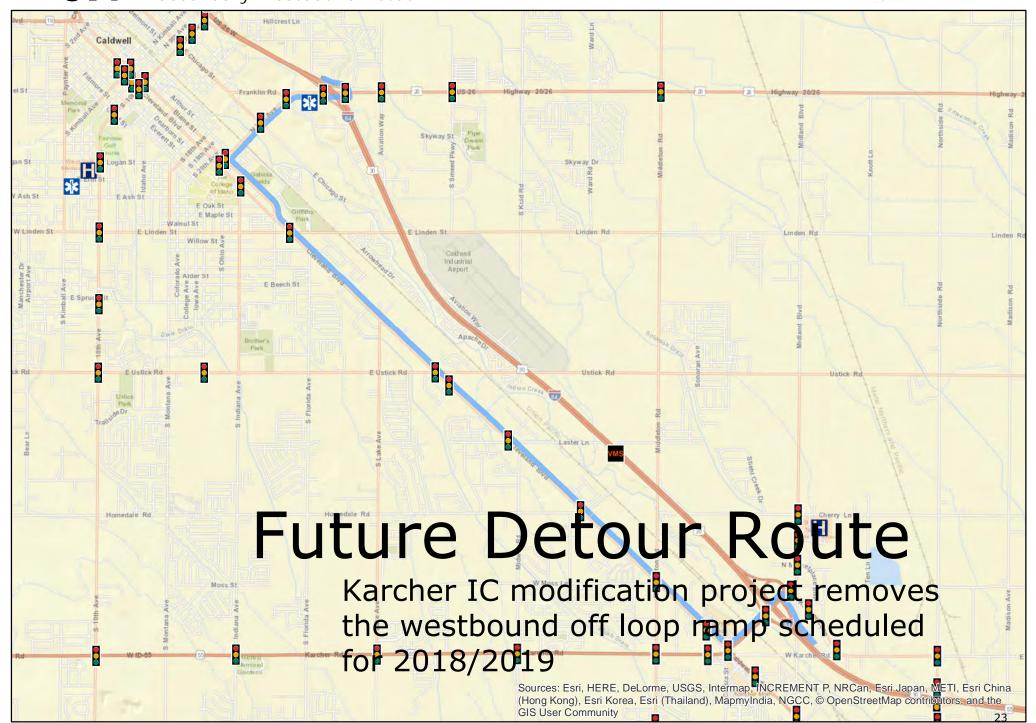




5.1

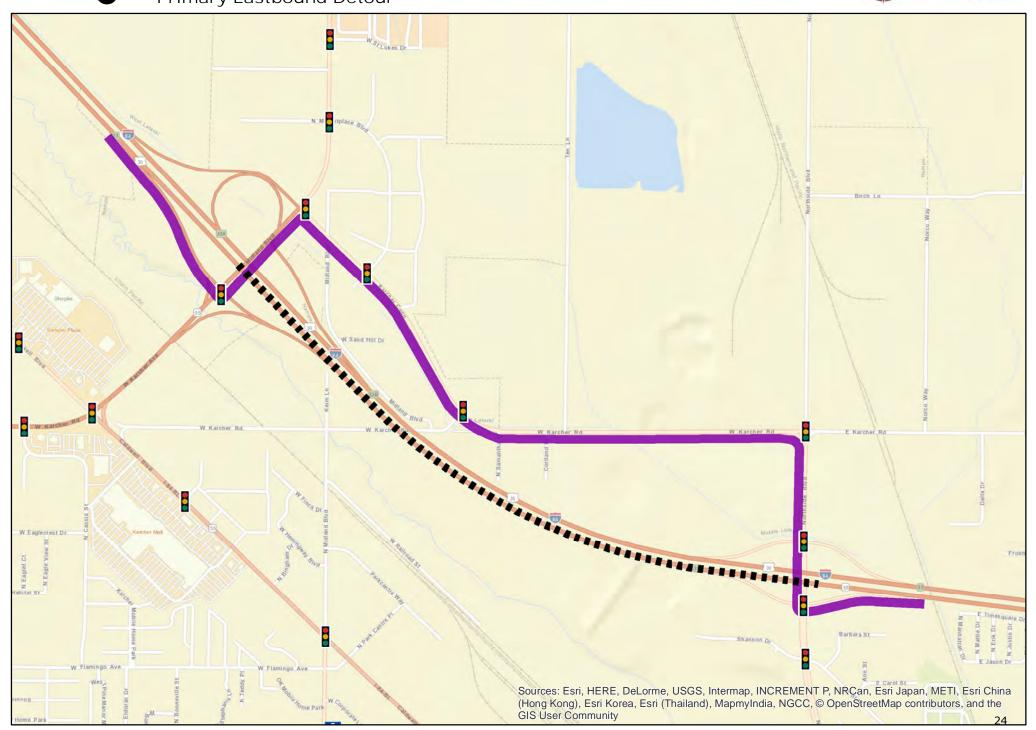
Franklin Rd IC (Exit 29) to Karcher Rd IC: MP 29 - 33 Secondary Westbound Detour





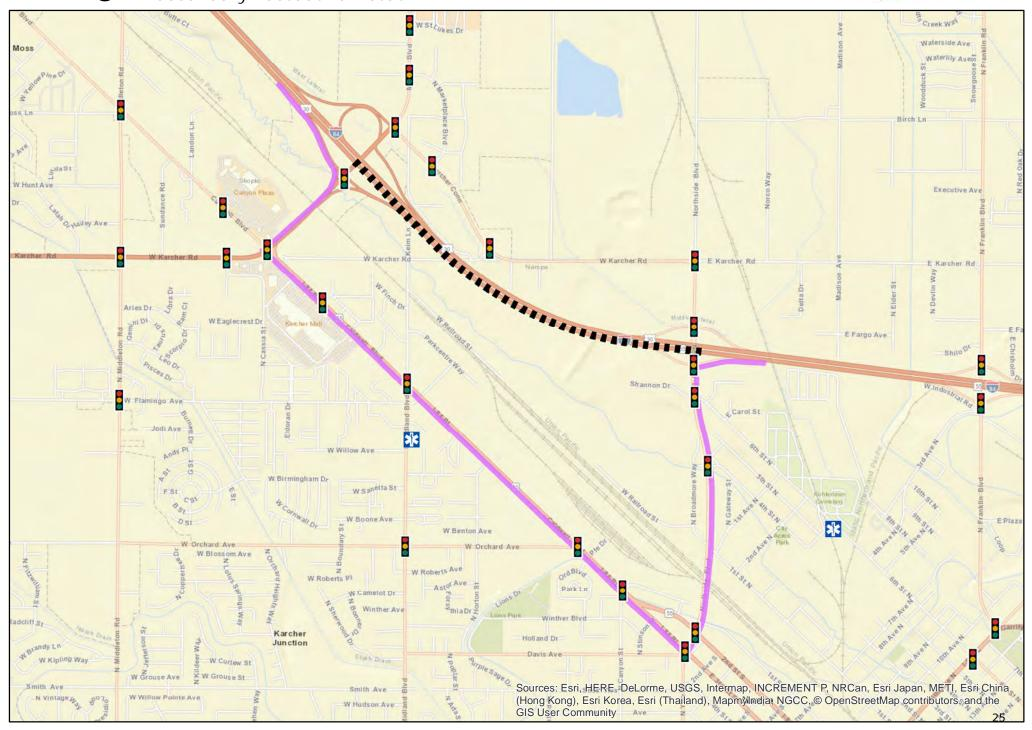
Karcher Rd IC to Northside Blvd IC: MP 33 - 35 Primary Eastbound Detour





Karcher Rd IC to Northside Blvd IC: MP 33 - 35 Secondary Eastbound Detour





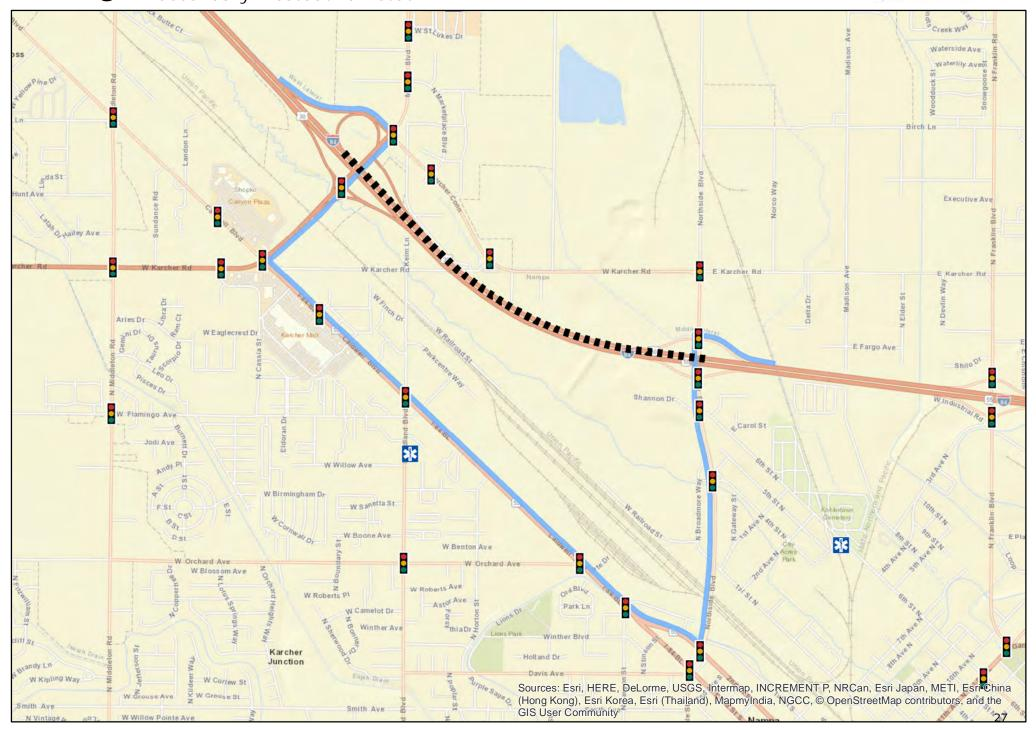
Karcher Rd IC to Northside Blvd IC: MP 33 - 35 Primary Westbound Detour





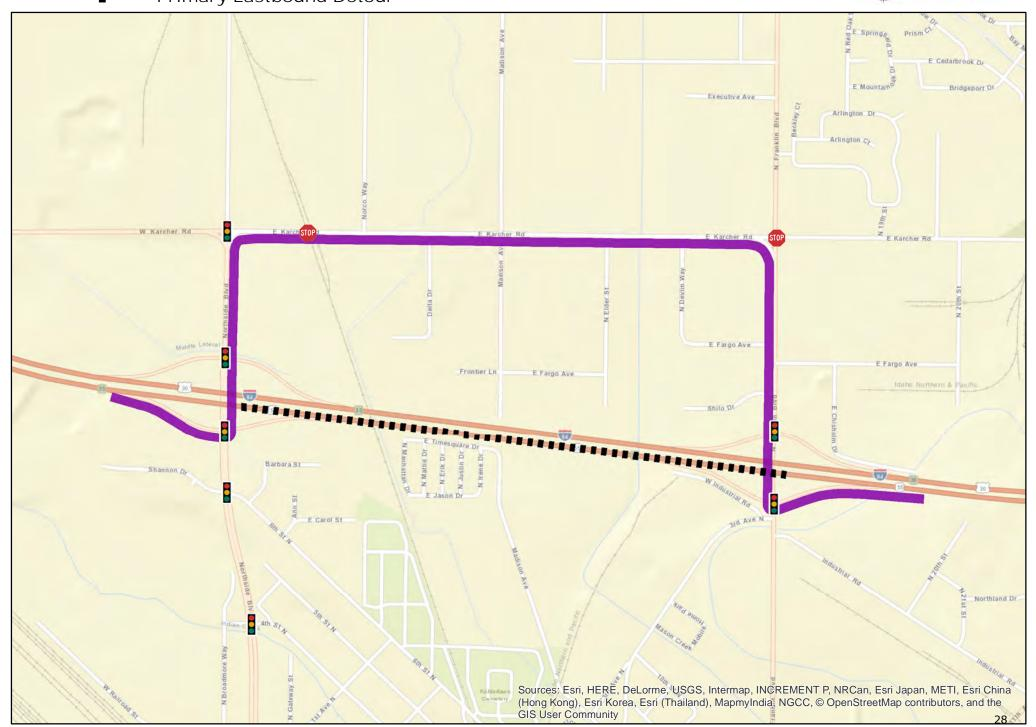
Karcher Rd IC to Northside Blvd IC: MP 33 - 35 Secondary Westbound Detour





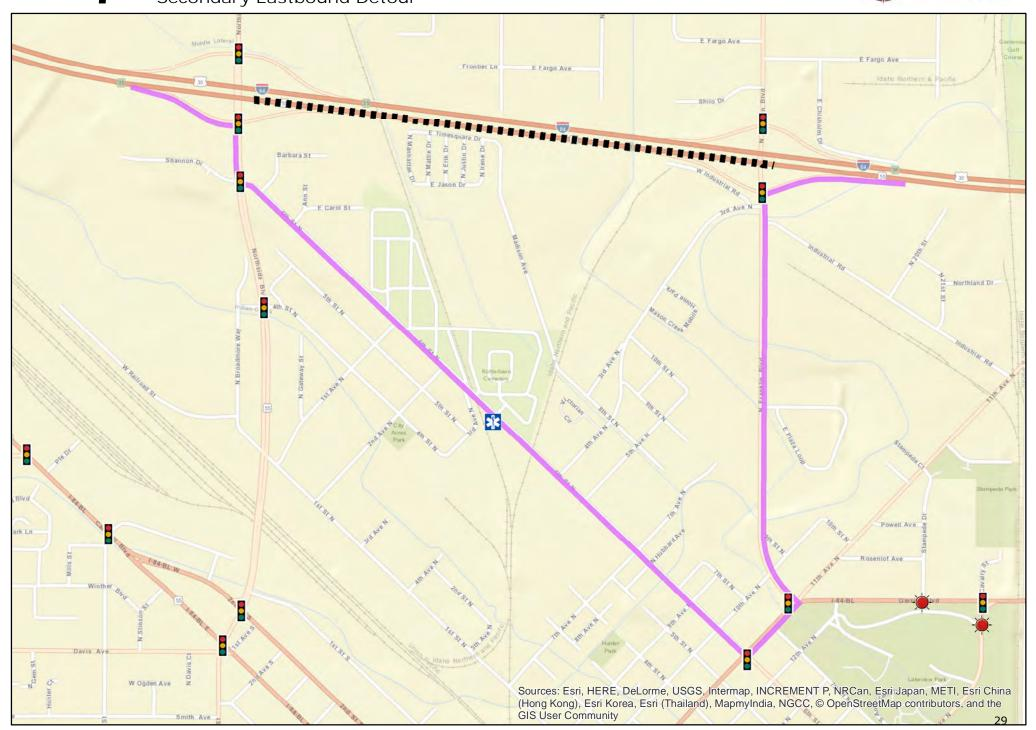
Northside Blvd IC to Franklin Blvd IC: MP 35 - 36 Primary Eastbound Detour





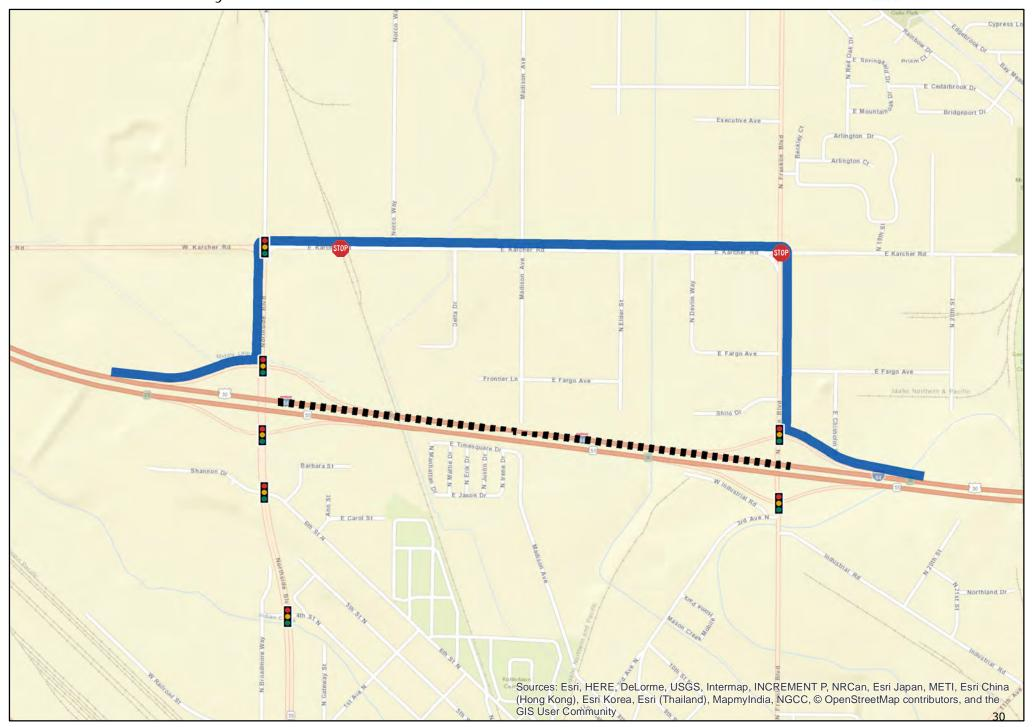
# Northside Blvd IC to Franklin Blvd IC: MP 35 - 36 Secondary Eastbound Detour





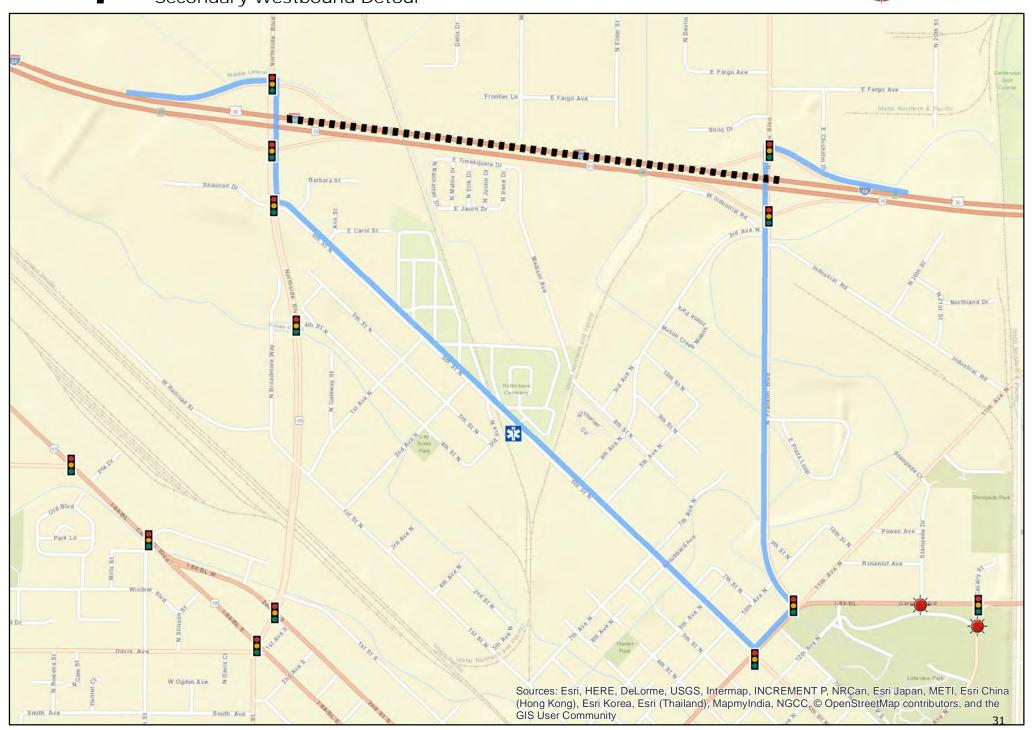
Northside Blvd IC to Franklin Blvd IC: MP 35 - 36 Primary Westbound Detour





Northside Blvd IC to Franklin Blvd IC: MP 35 - 36 Secondary Westbound Detour





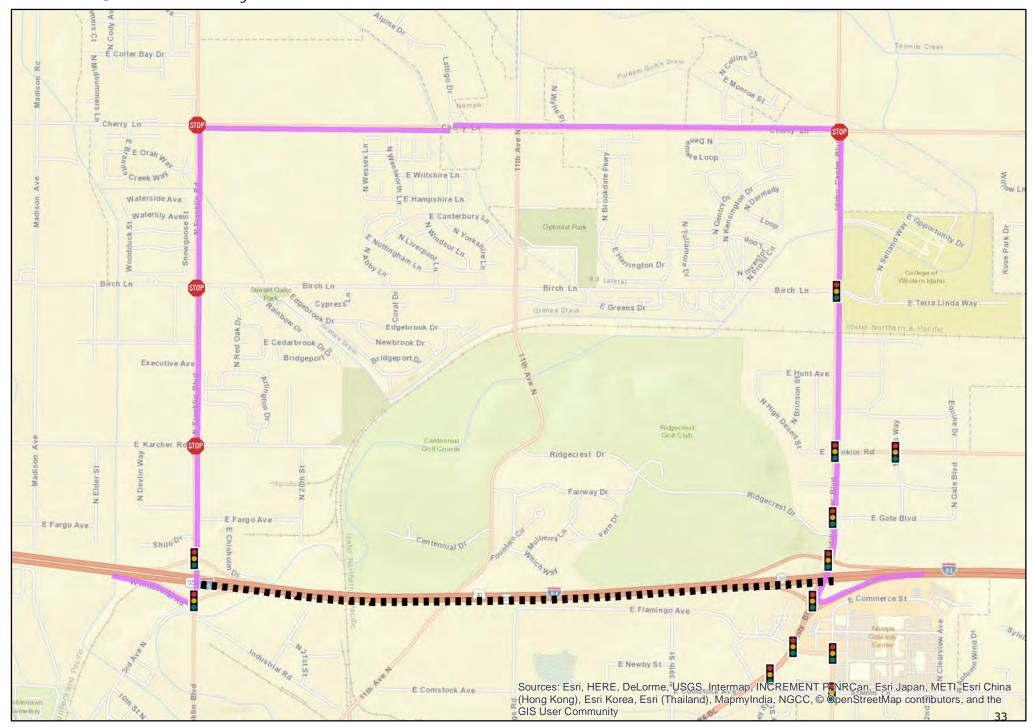
Franklin Blvd IC to Garrity IC: MP 36 - 38 Primary Eastbound Detour





Franklin Blvd IC to Garrity IC: MP 36 - 38 Secondary Eastbound Detour





Franklin Blvd IC to Garrity IC: MP 36 - 38 Primary Westbound Detour





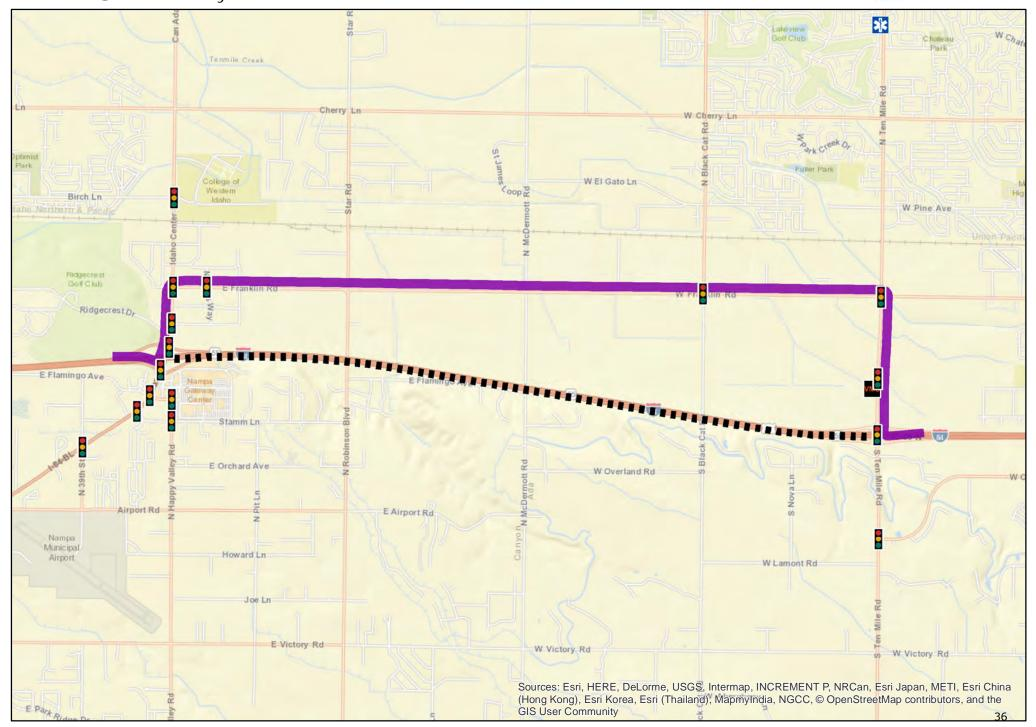
Franklin Blvd IC to Garrity IC: MP 36 - 38 Secondary Westbound Detour





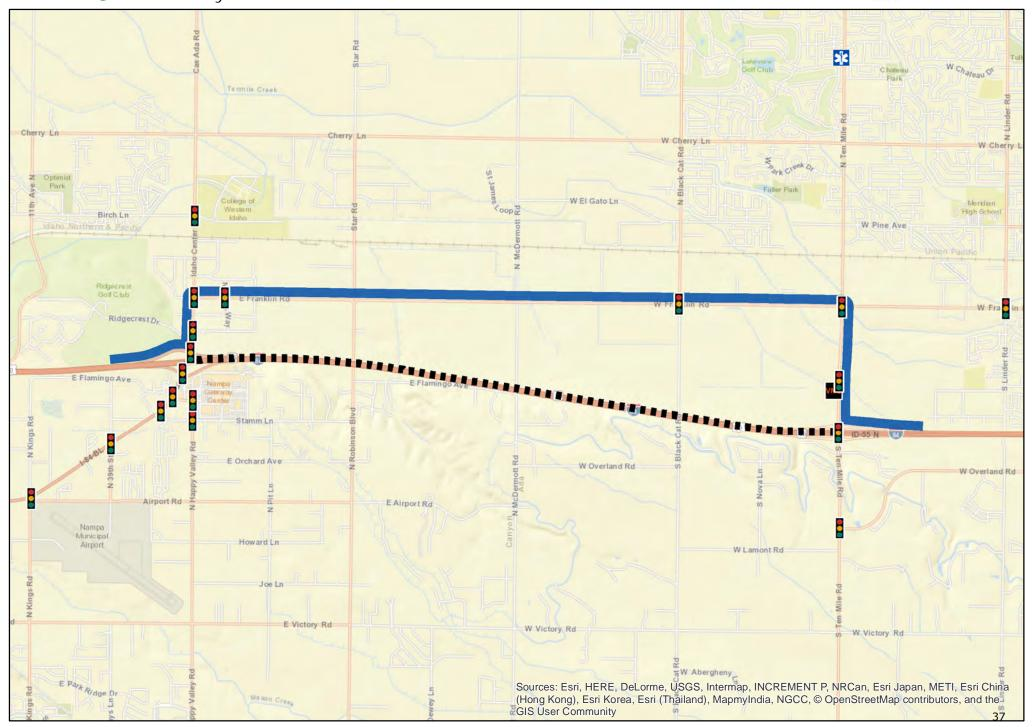
Garrity Blvd IC to Ten Mile Rd IC: MP 38 - 42 Primary Eastbound Detour





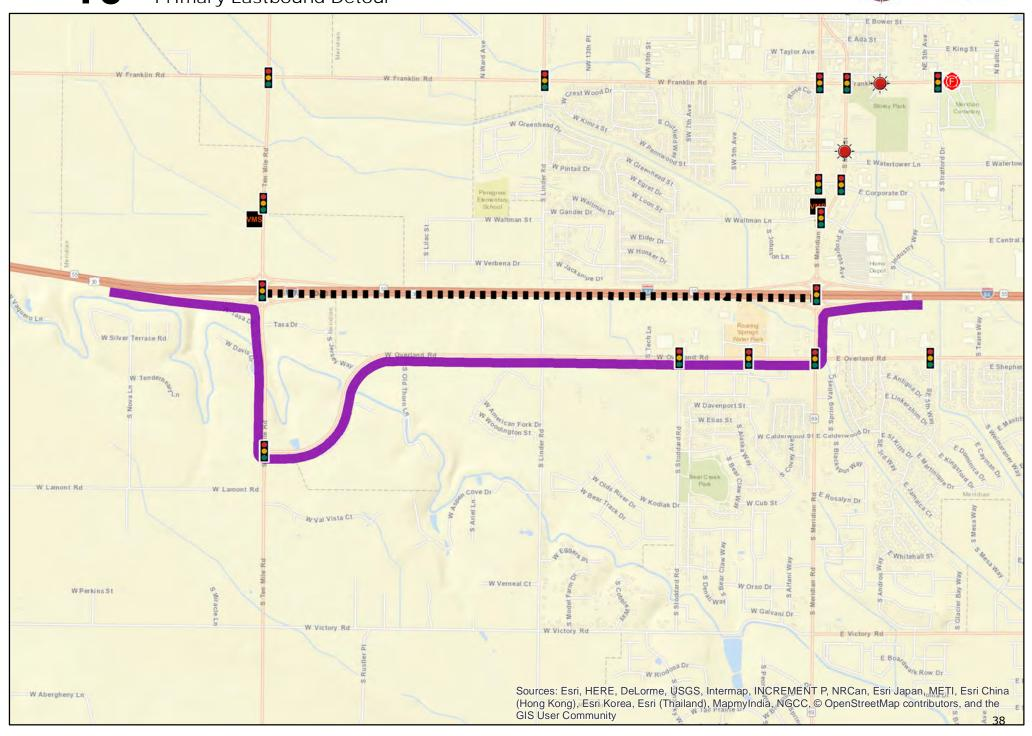
Garrity Blvd IC to Ten Mile Rd IC: MP 38 - 42 Primary Westbound Detour





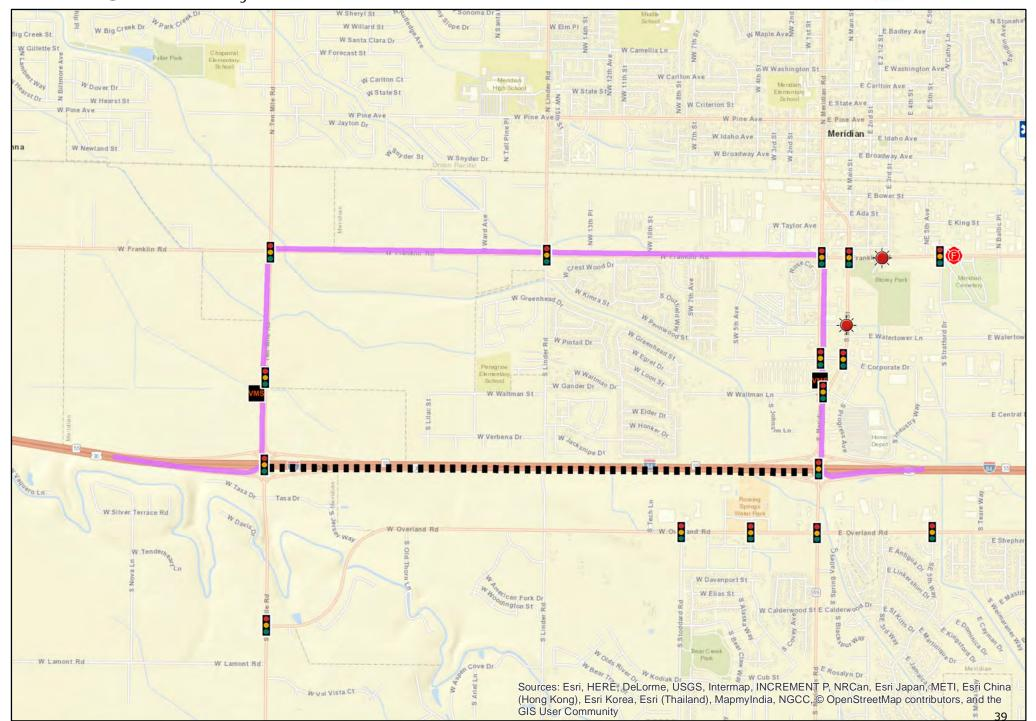
#### Ten Mile Rd IC to Meridian Rd IC: MP 42 - 44 Primary Eastbound Detour





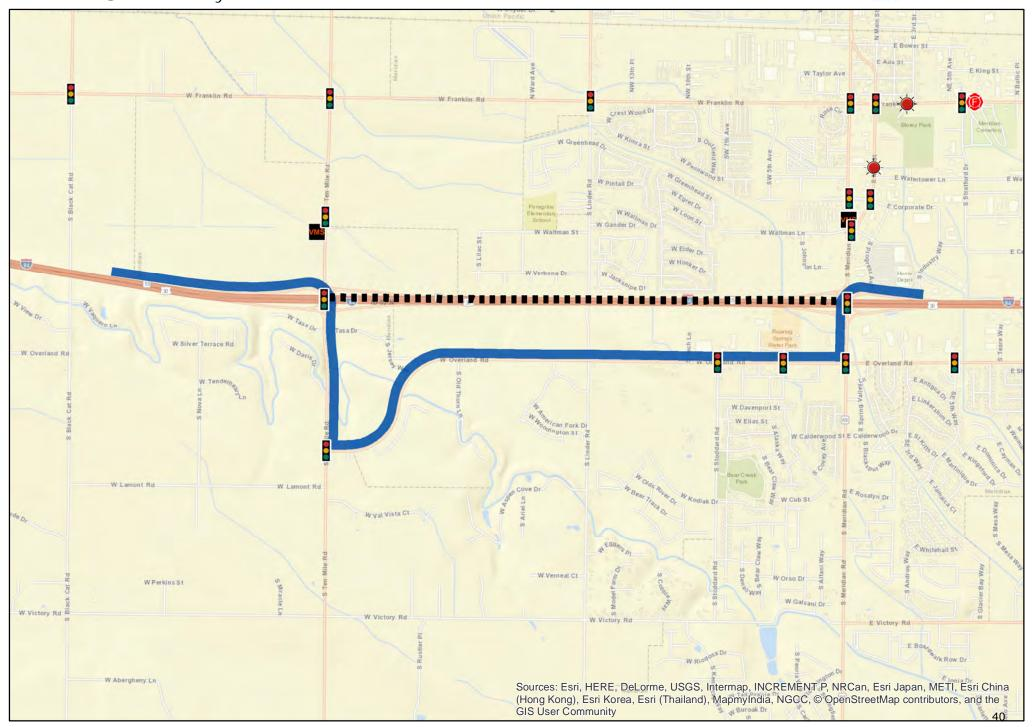
#### Ten Mile Rd IC to Meridian Rd IC: MP 42 - 44 Secondary Eastbound Detour





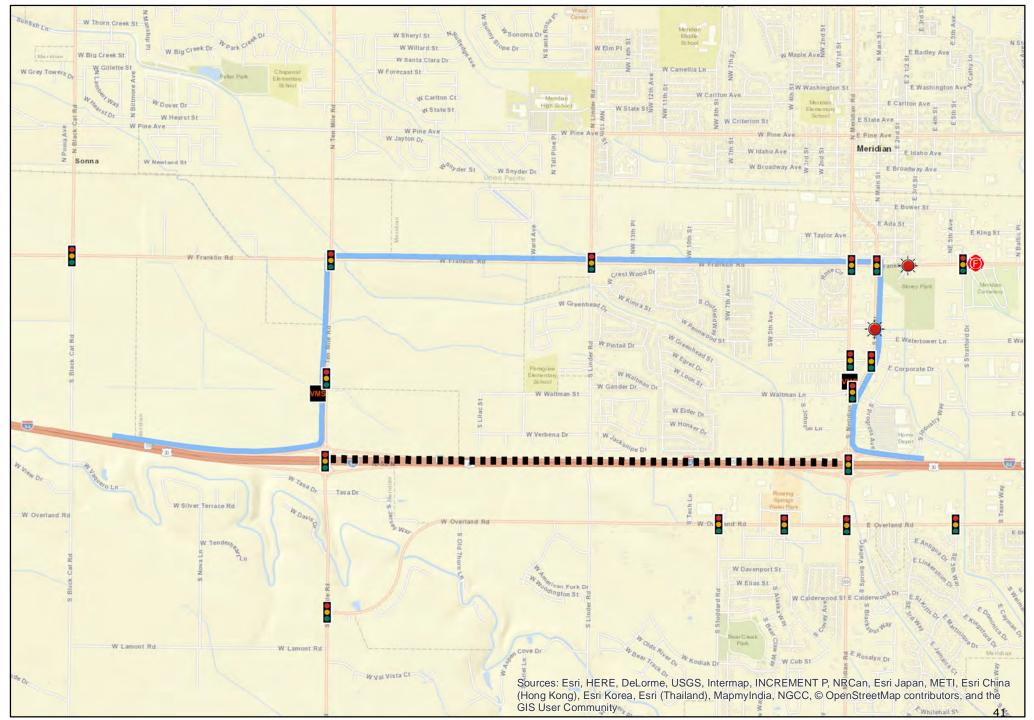
#### Ten Mile Rd IC to Meridian Rd IC: MP 42 - 44 Primary Westbound Detour





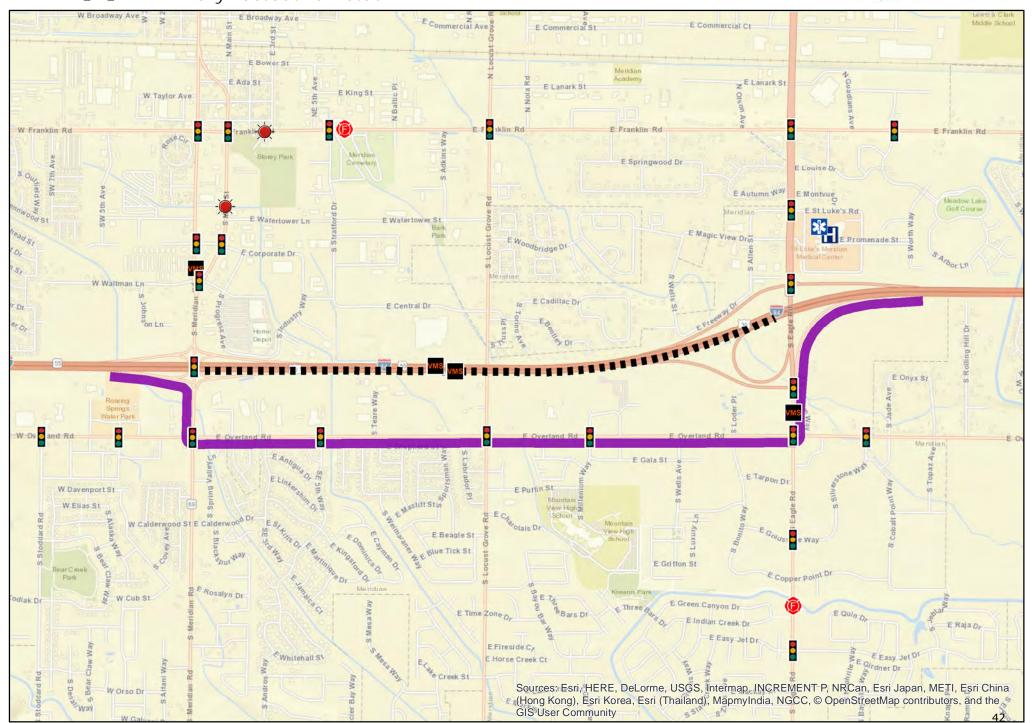
#### Ten Mile Rd IC to Meridian Rd IC: MP 42 - 44 Secondary Westbound Detour





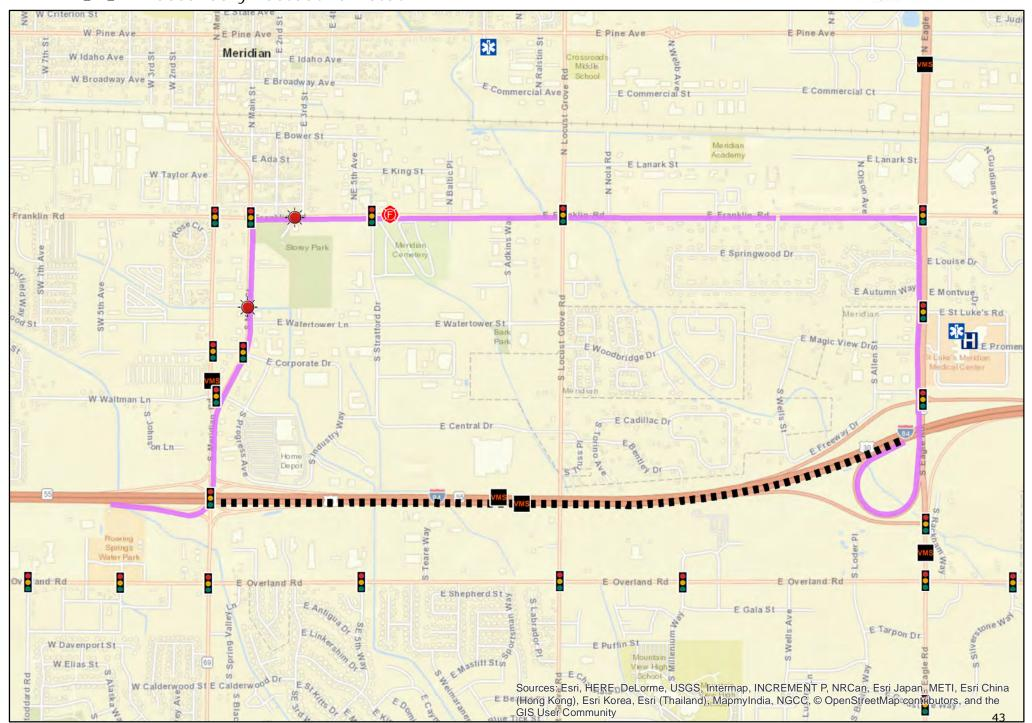
#### Meridian Rd IC to Eagle Rd IC: MP 44 - 46 Primary Eastbound Detour





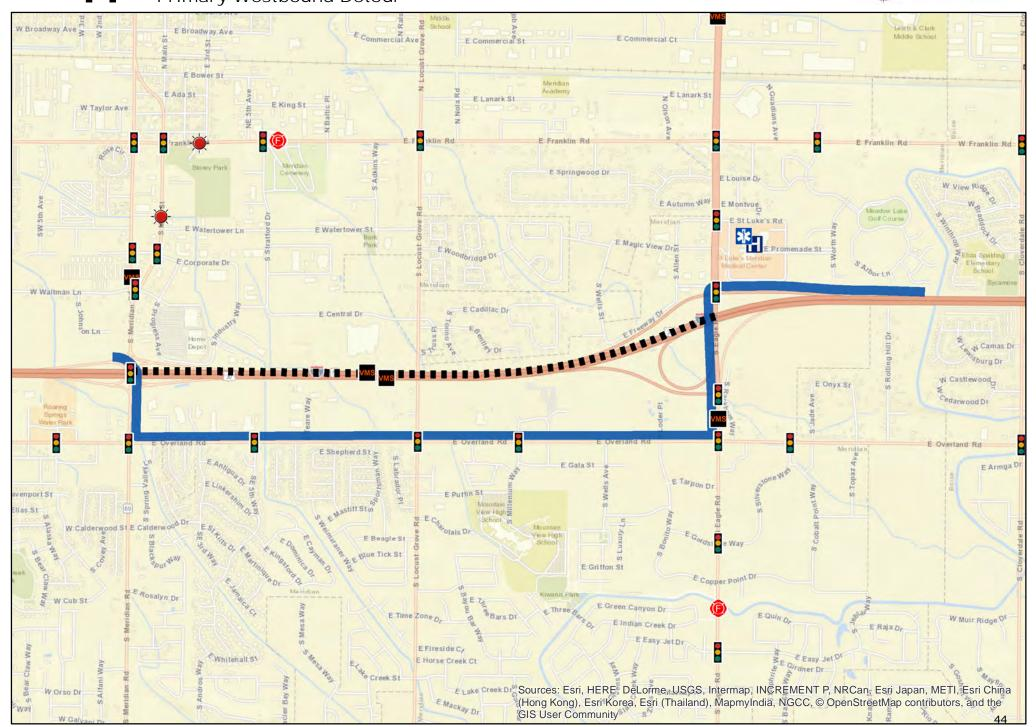
#### Meridian Rd IC to Eagle Rd IC: MP 44 - 46 Secondary Eastbound Detour





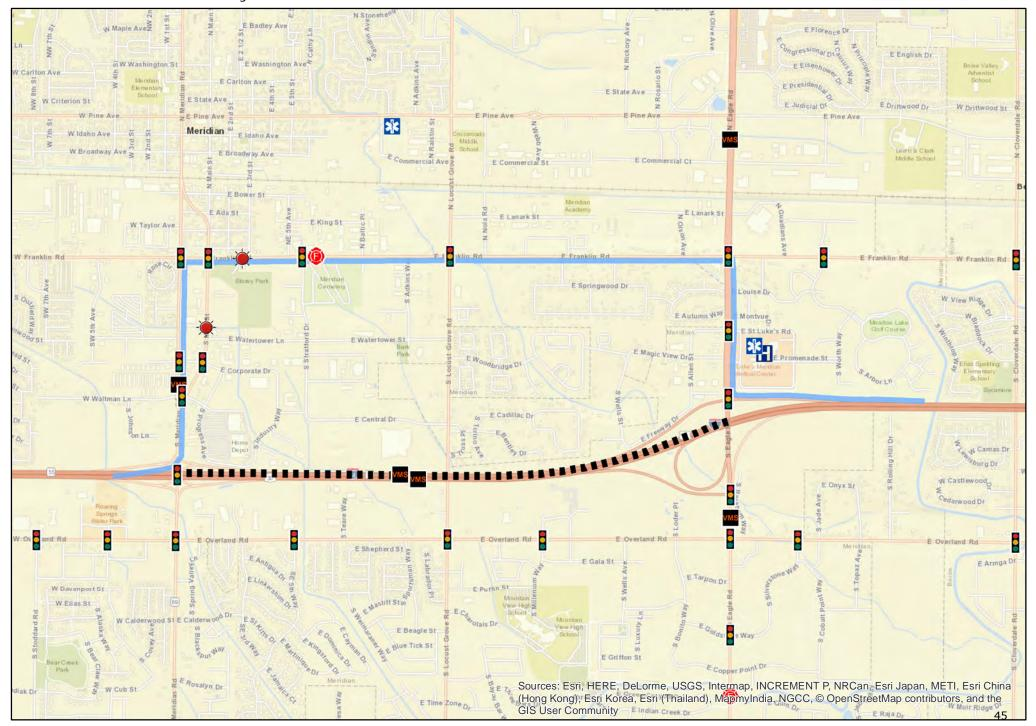
#### Meridian Rd IC to Eagle Rd IC: MP 44 - 46 Primary Westbound Detour





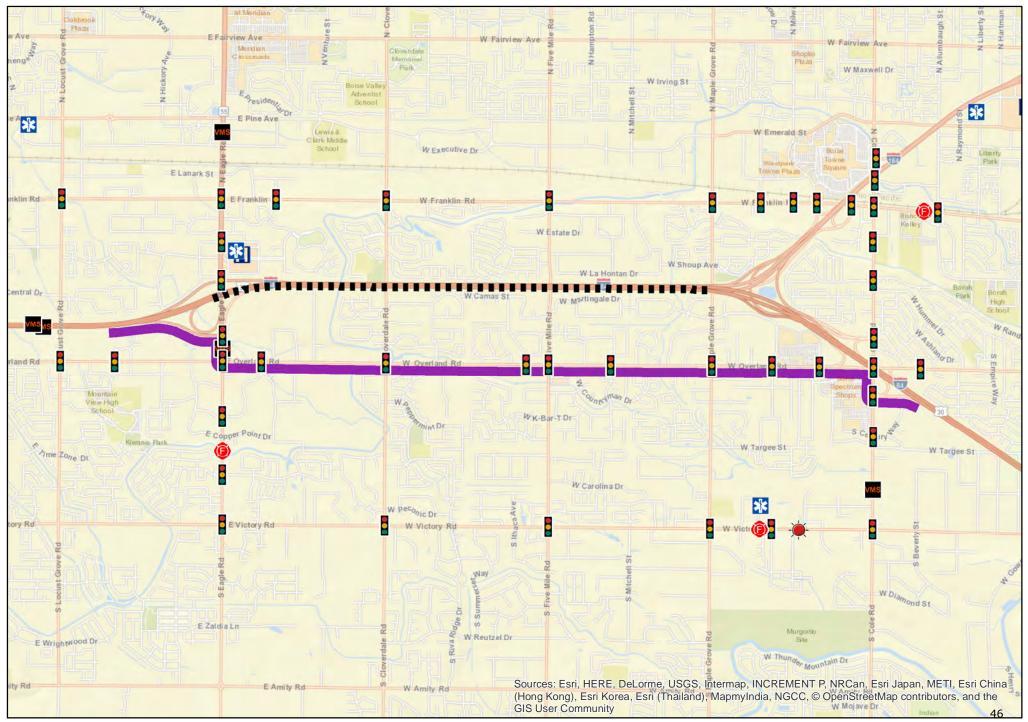
#### Meridian Rd IC to Eagle Rd IC: MP 44 - 46 Secondary Westbound Detour





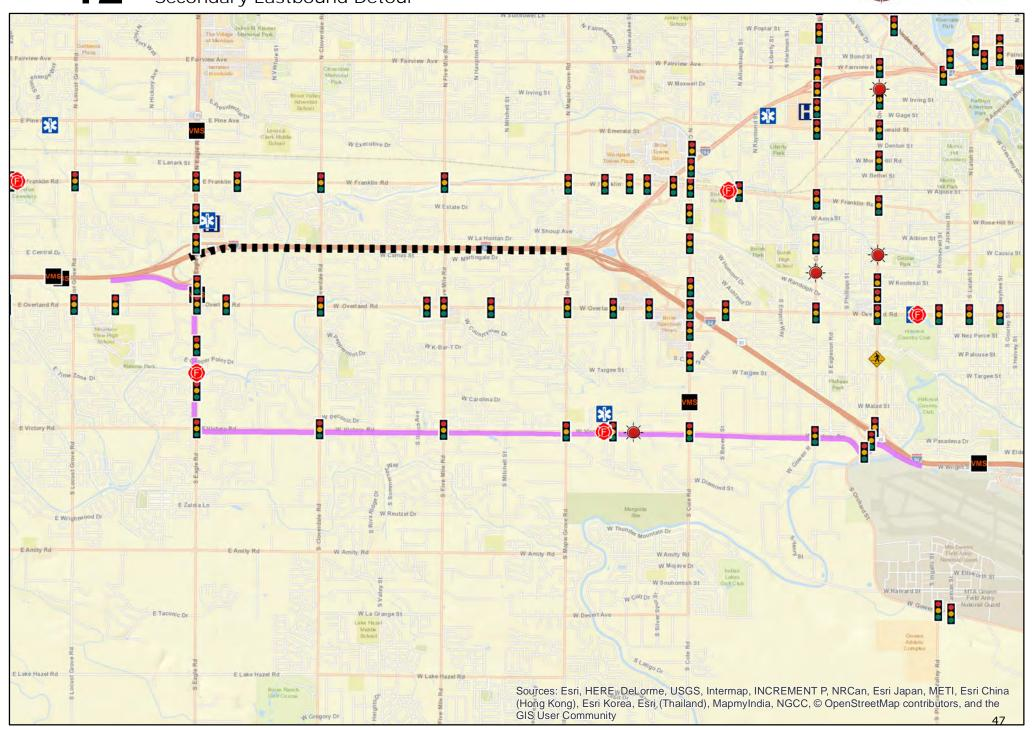
# Eagle Rd IC to Wye IC: MP 46 - 49 Primary Eastbound Detour





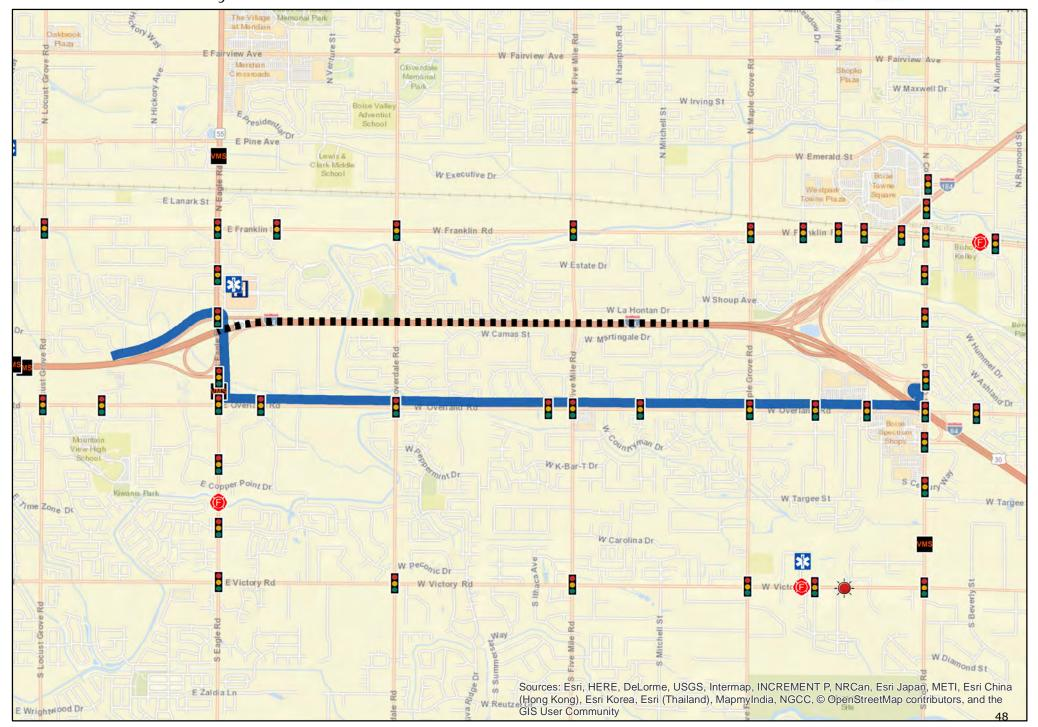
#### Eagle Rd IC to Wye IC: MP 46 - 49 Secondary Eastbound Detour





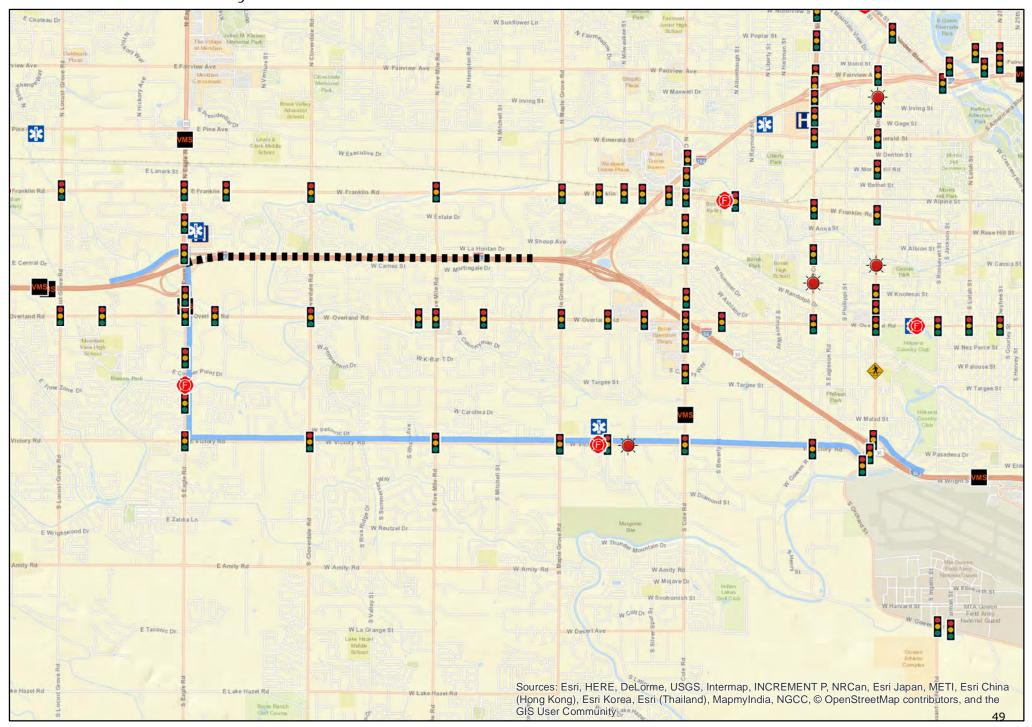
### Eagle Rd IC to Wye IC: MP 46 - 49 Primary Westbound Detour





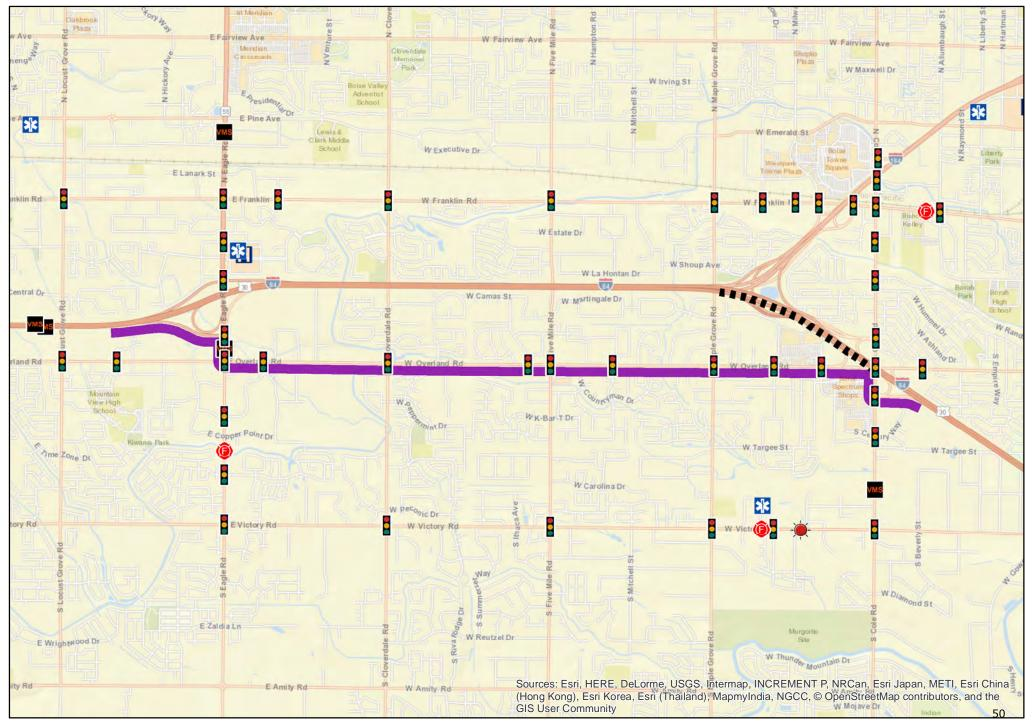
## Eagle Rd IC to Wye IC: MP 46 - 49 Secondary Westbound Detour





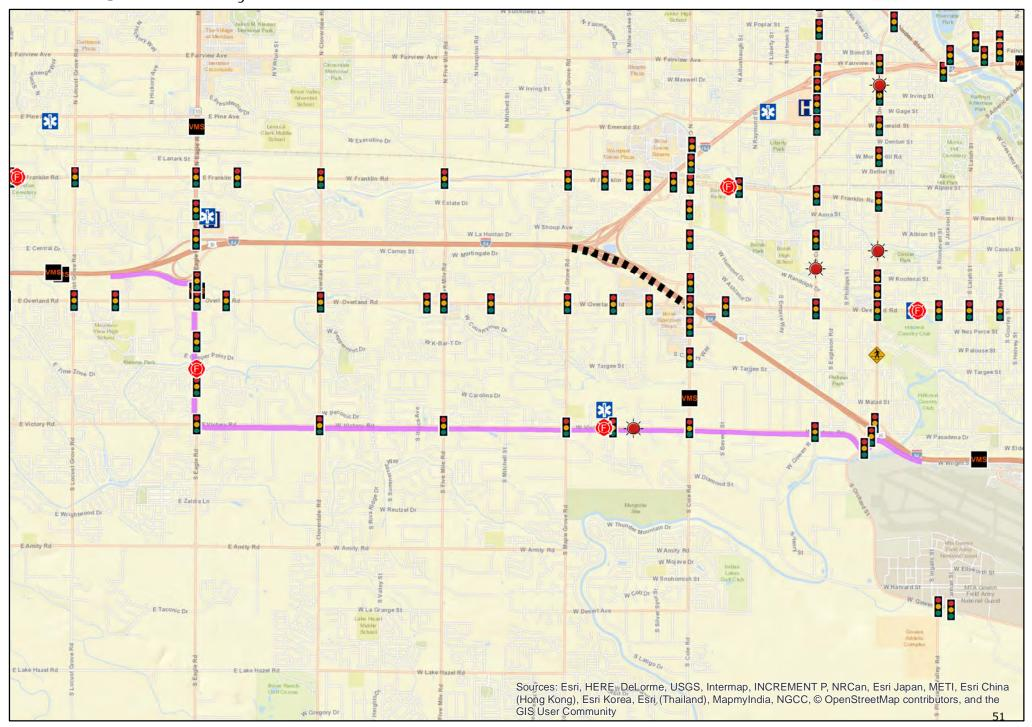
## Wye to Overland Rd IC: MP 49 - 50 Primary Eastbound Detour





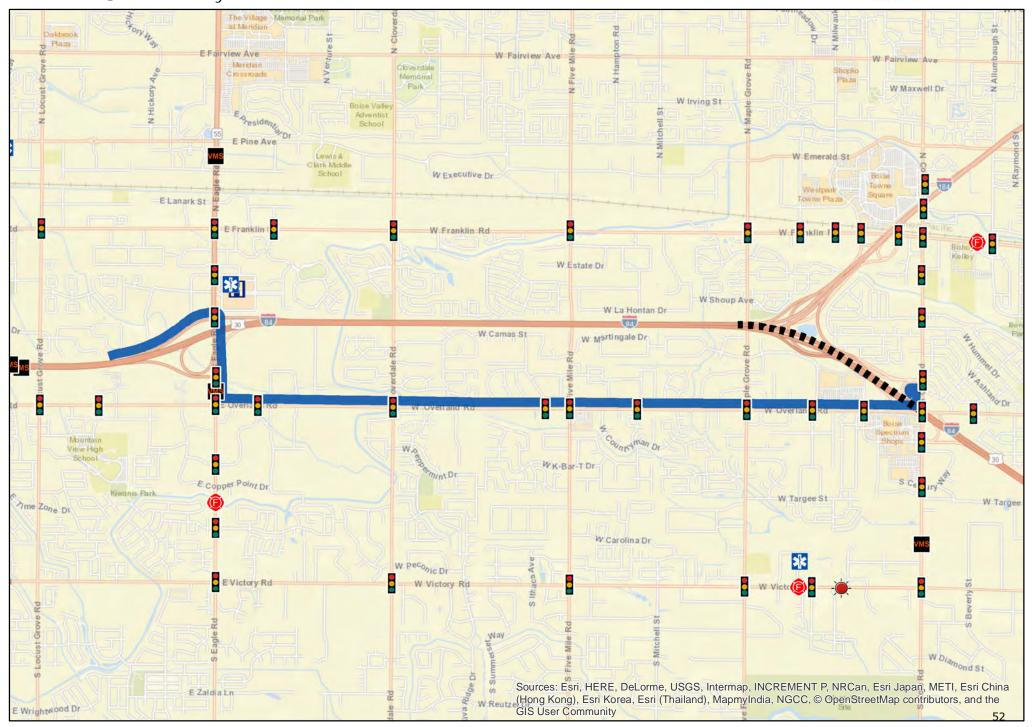
## Wye to Overland Rd IC: MP 49 - 50 Secondary Eastbound Detour





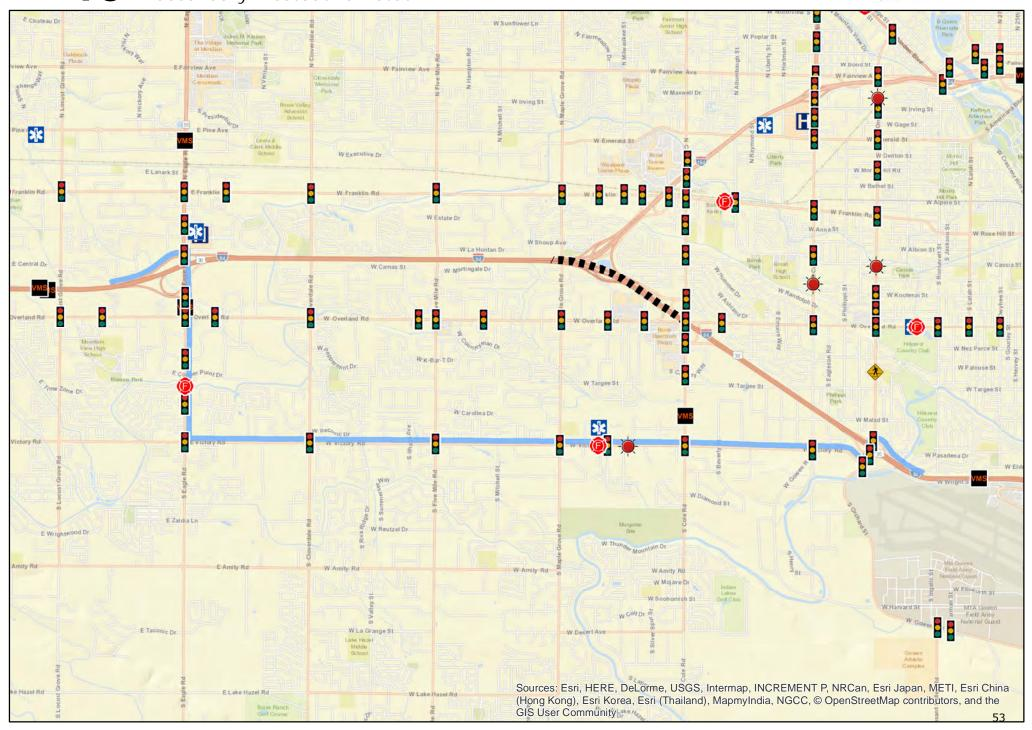
## Wye to Overland Rd IC: MP 49 - 50 Primary Westbound Detour





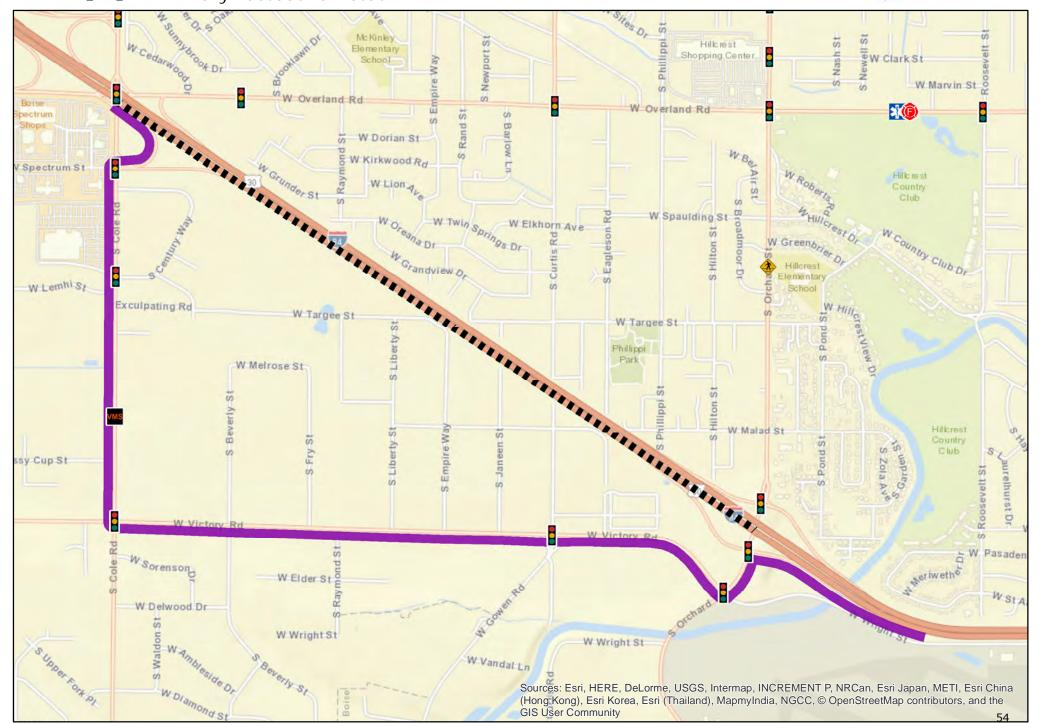
## Wye to Overland Rd IC: MP 49 - 50 Secondary Westbound Detour





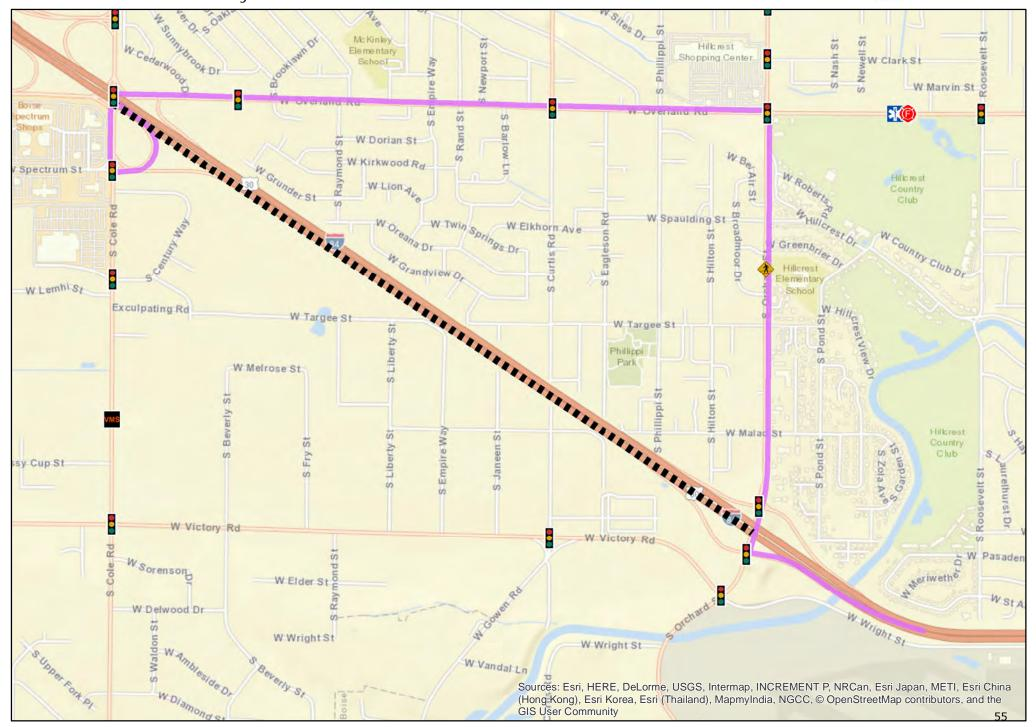
## Overland Rd IC to Orchard St IC: MP 50 - 52 Primary Eastbound Detour





Overland Rd IC to Orchard St IC: MP 50 - 52 Secondary Eastbound Detour





Overland Rd IC to Orchard St IC: MP 50 - 52 Primary Westbound Detour





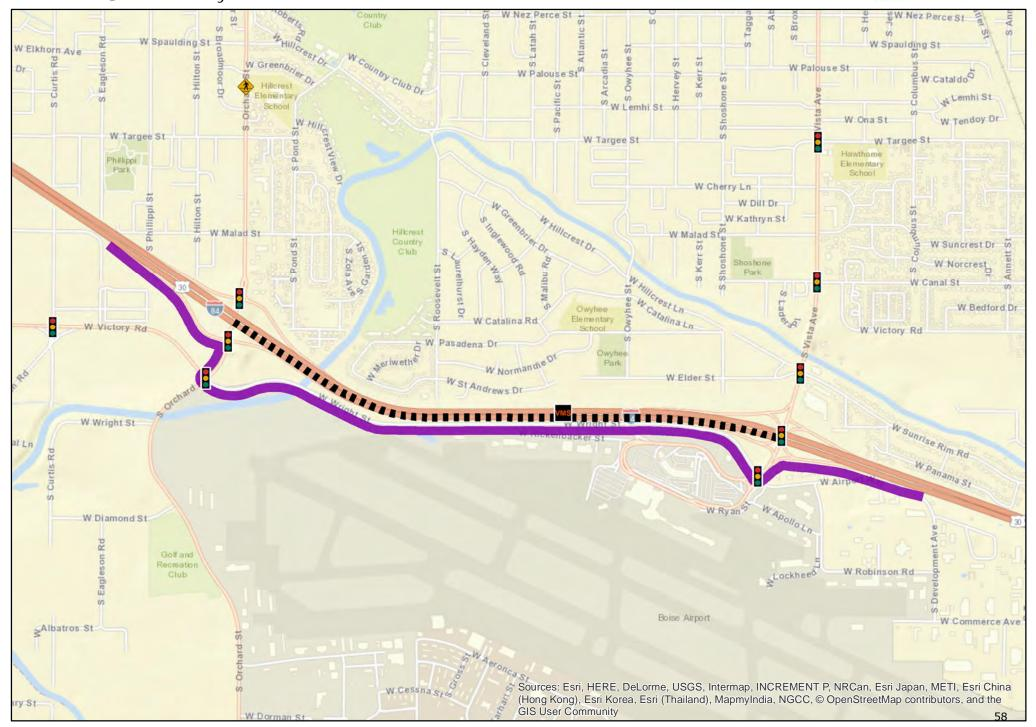
Overland Rd IC to Orchard St IC: MP 50 - 52 Secondary Westbound Detour





# Orchard St IC to Vista Ave IC: MP 52 - 53 Primary Eastbound Detour





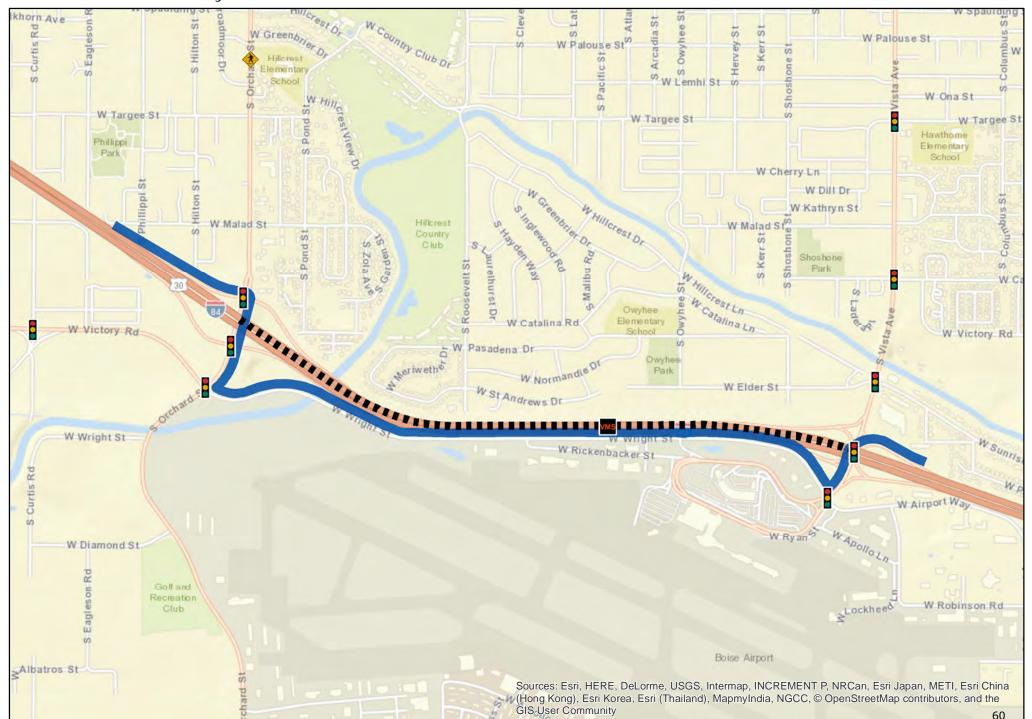
#### Orchard St IC to Vista Ave IC: MP 52 - 53 Secondary Eastbound Detour





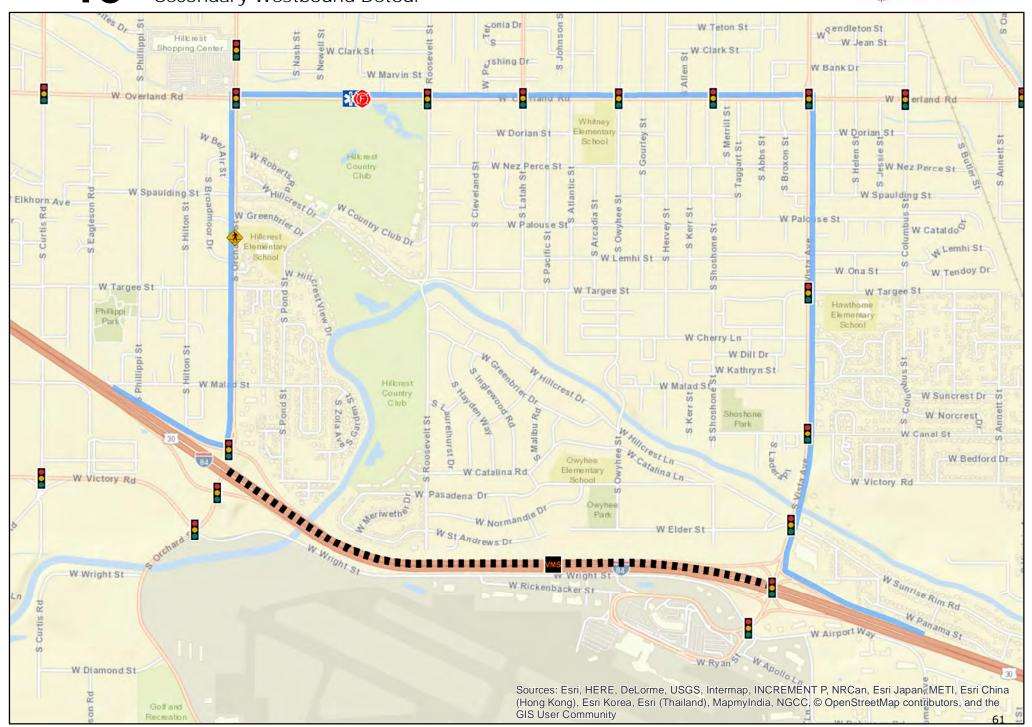
## Orchard St IC to Vista Ave IC: MP 52 - 53 Primary Westbound Detour





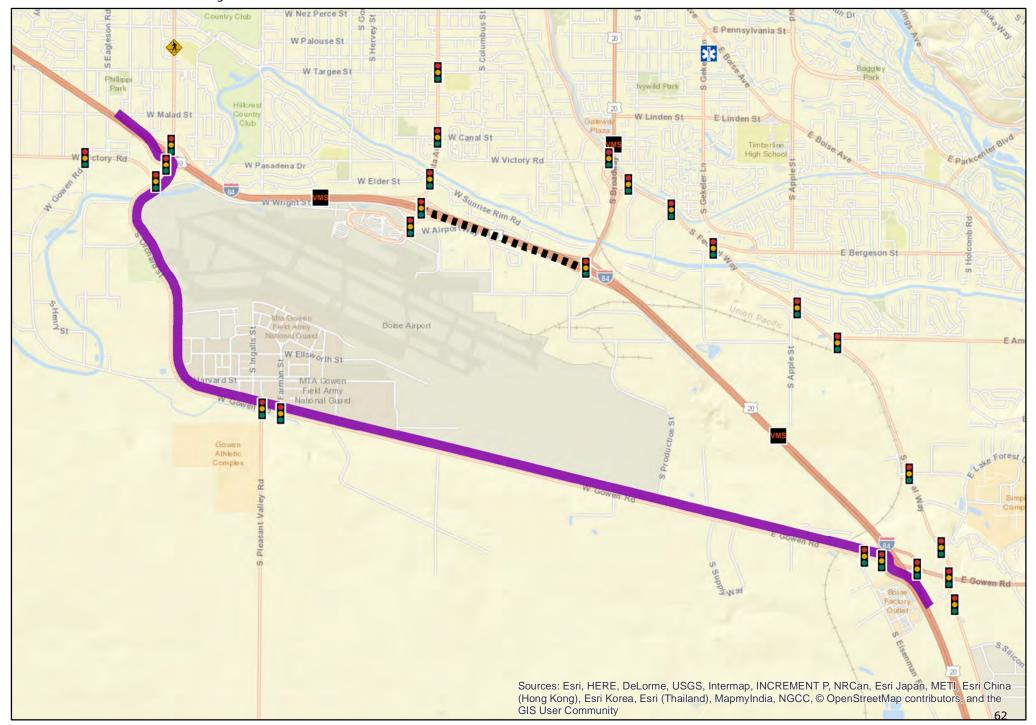
## Orchard St IC to Vista Ave IC: MP 52 - 53 Secondary Westbound Detour





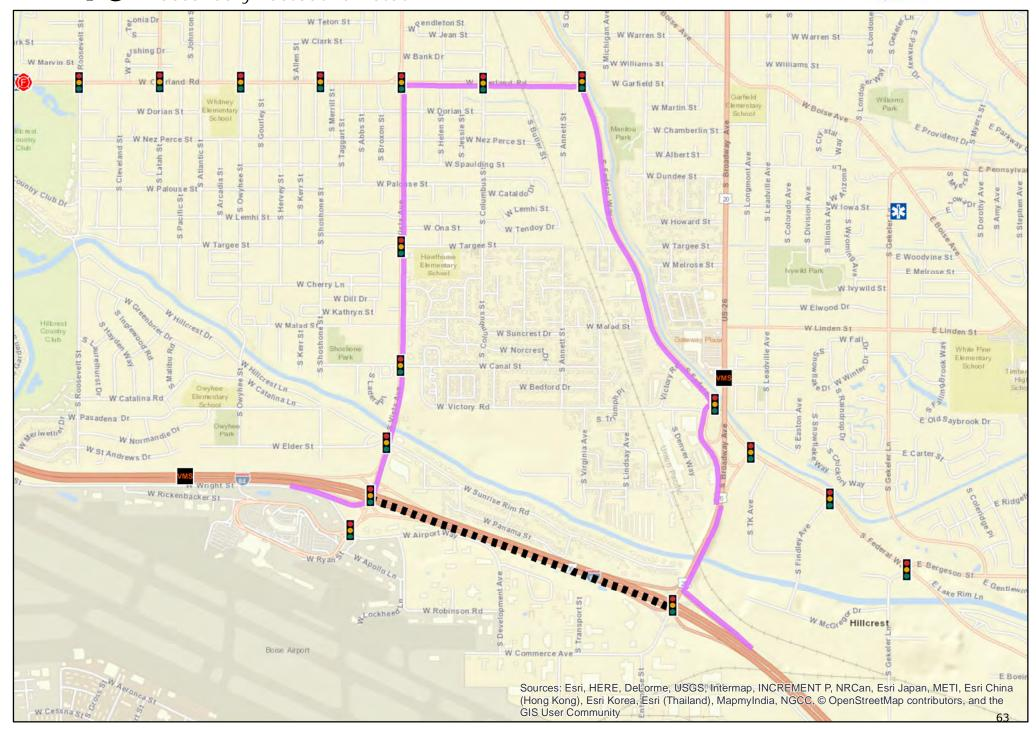
### Vista Ave IC to Broadway Ave IC: MP 53 - 54 Primary Eastbound Detour





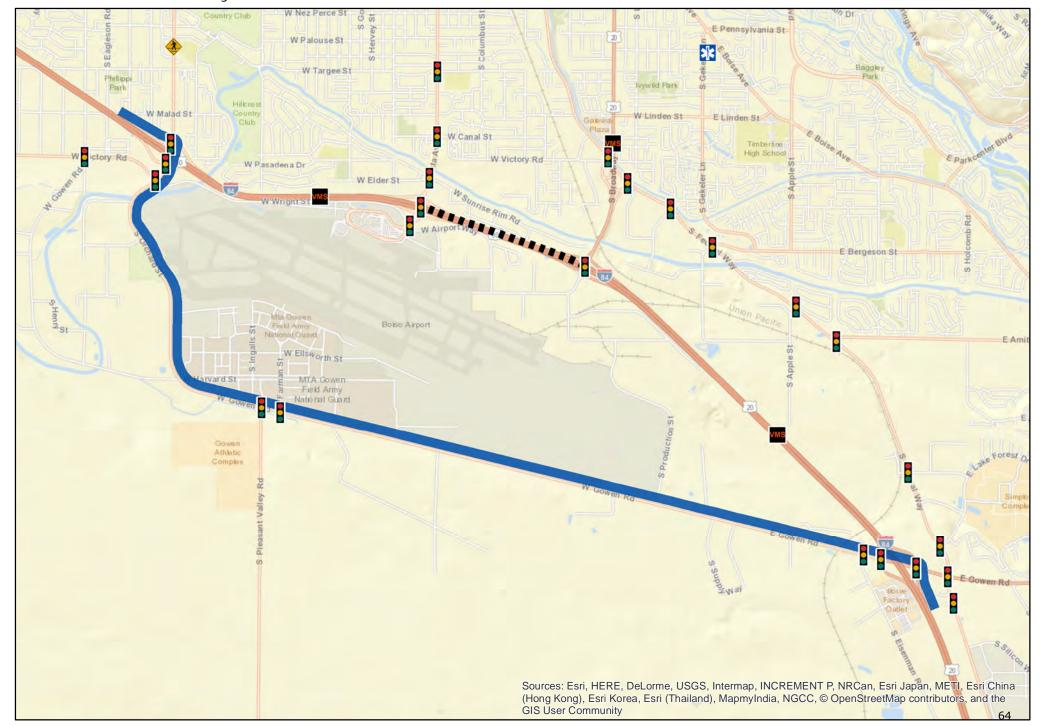
Vista Ave IC to Broadway Ave IC: MP 53 - 54 Secondary Eastbound Detour





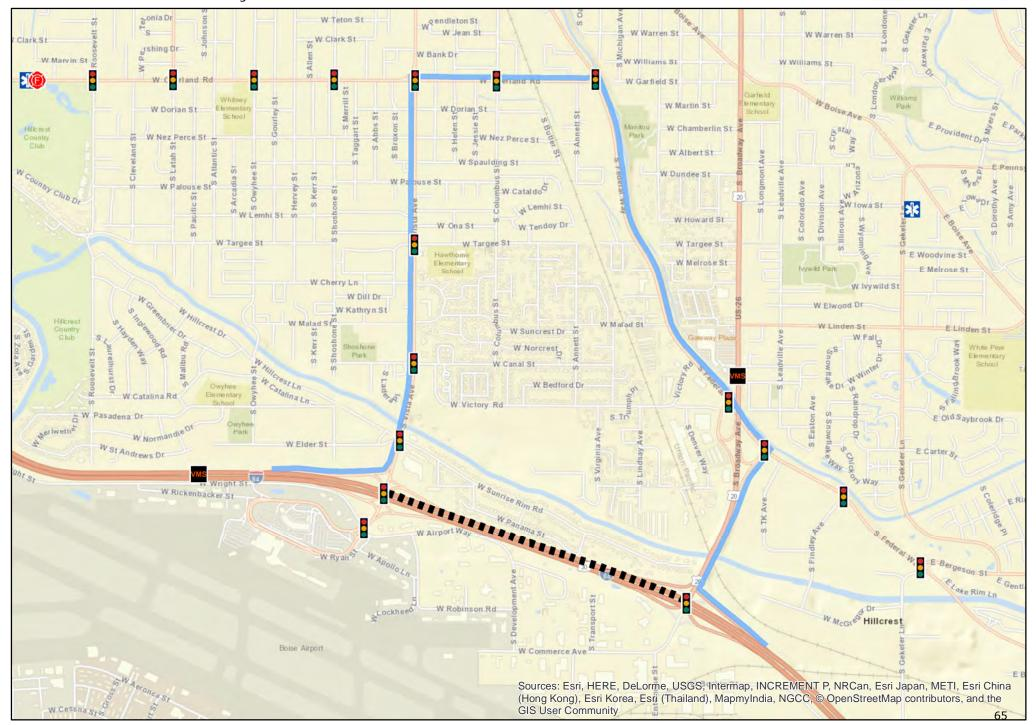
#### Vista Ave IC to Broadway Ave IC: MP 53 - 54 Primary Westbound Detour





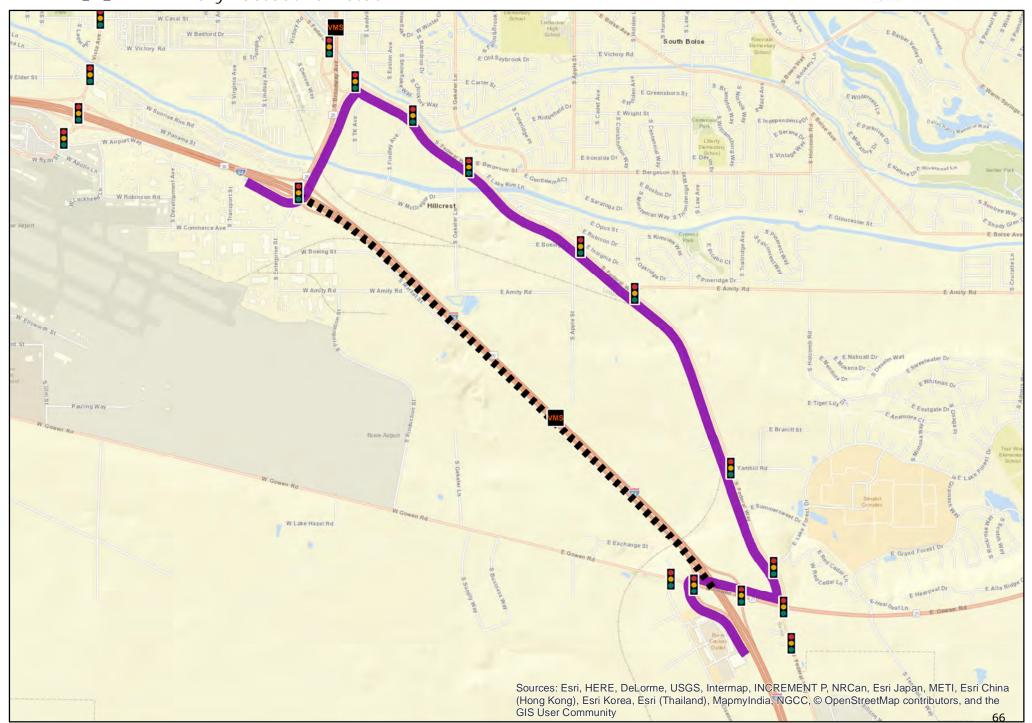
Vista Ave IC to Broadway Ave IC: MP 53 - 54 Secondary Westbound Detour





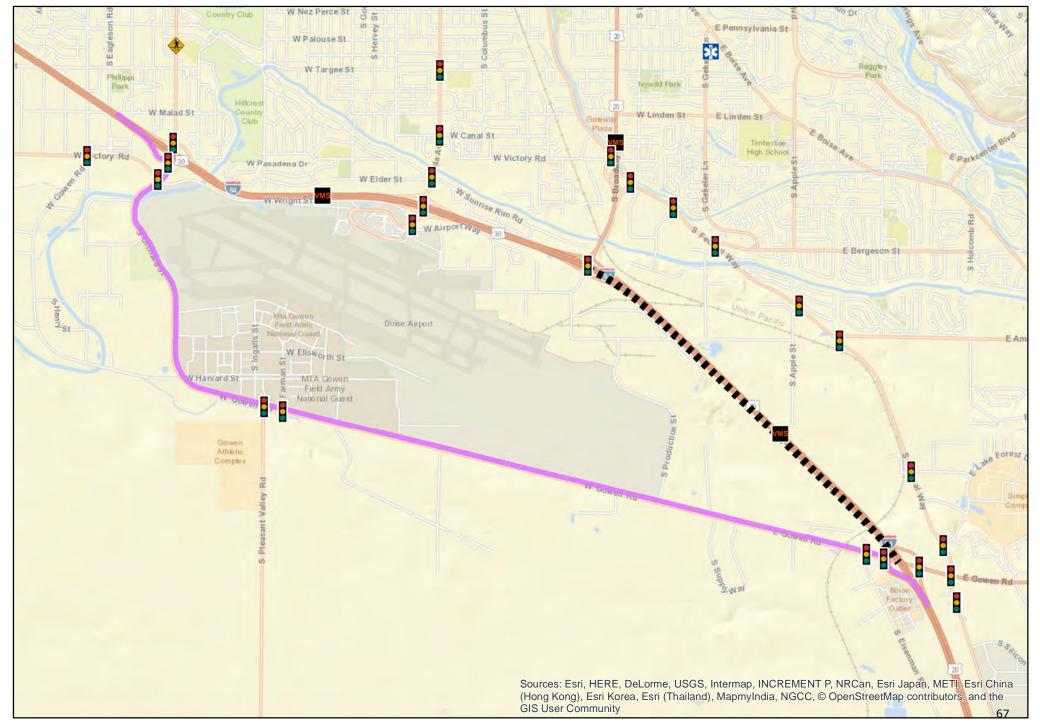
## Broadway Ave IC to Gowen Rd IC: MP 54 - 57 Primary Eastbound Detour





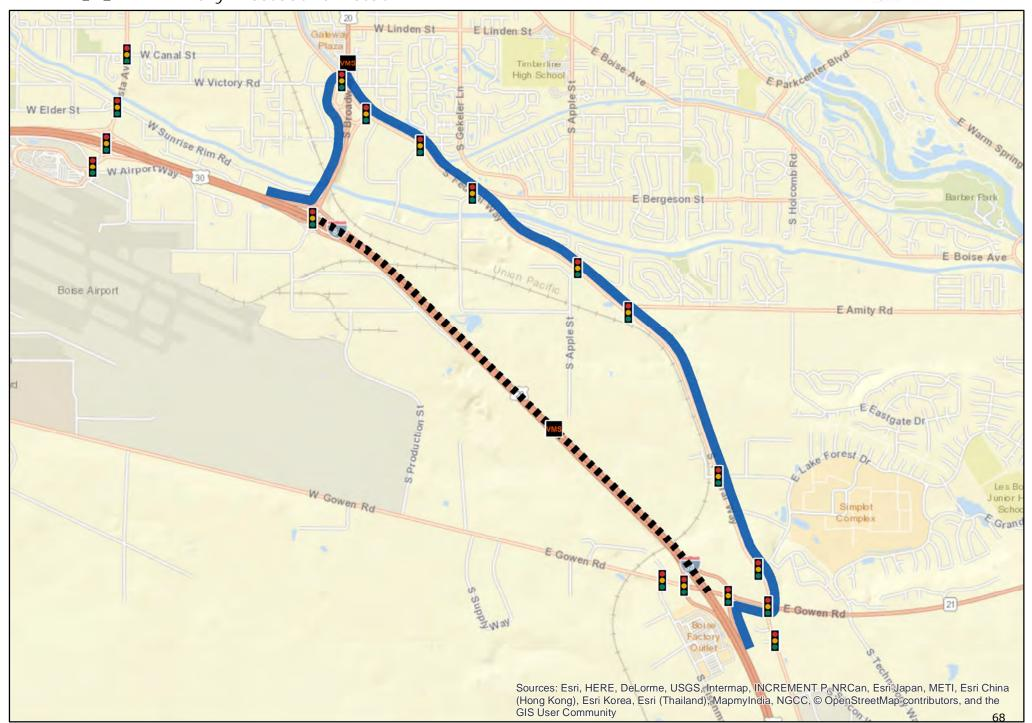
Broadway Ave IC to Gowen Rd IC: MP 54 - 57 Secondary Eastbound Detour





Broadway Ave IC to Gowen Rd IC: MP 54 - 57 Primary Westbound Detour



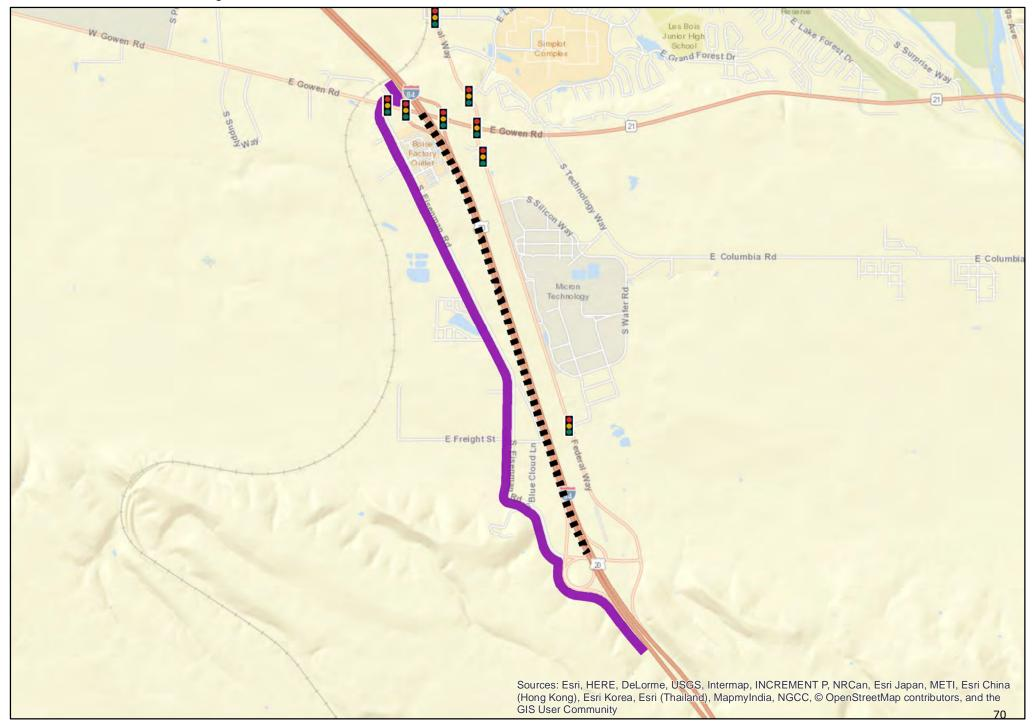


Broadway Ave IC to Gowen Rd IC: MP 54 - 57 Secondary Westbound Detour



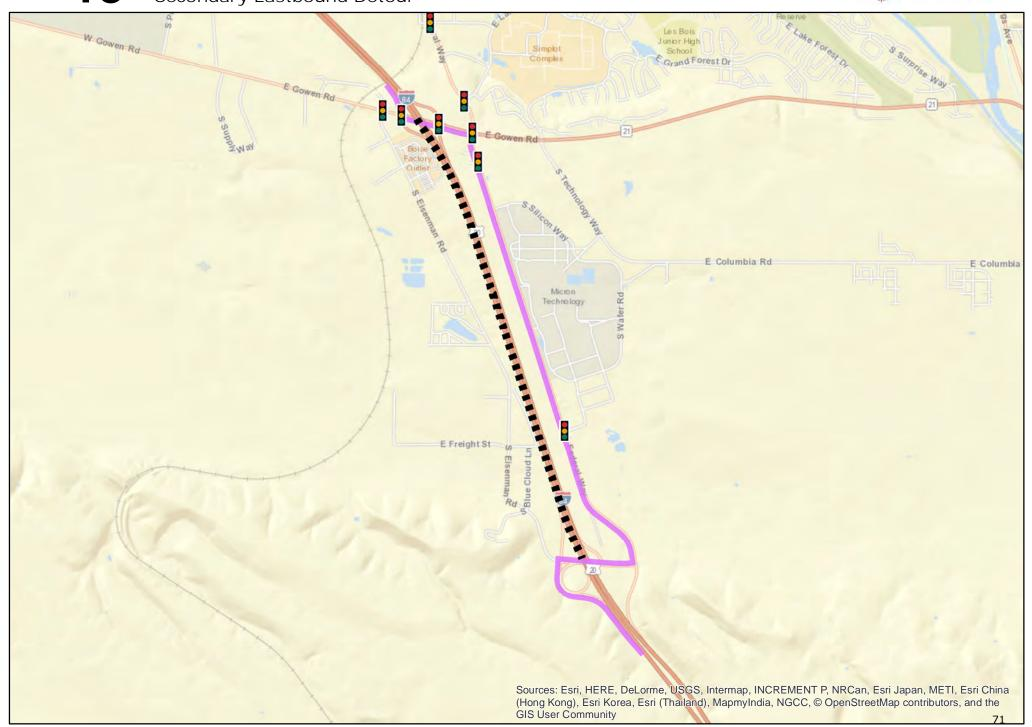






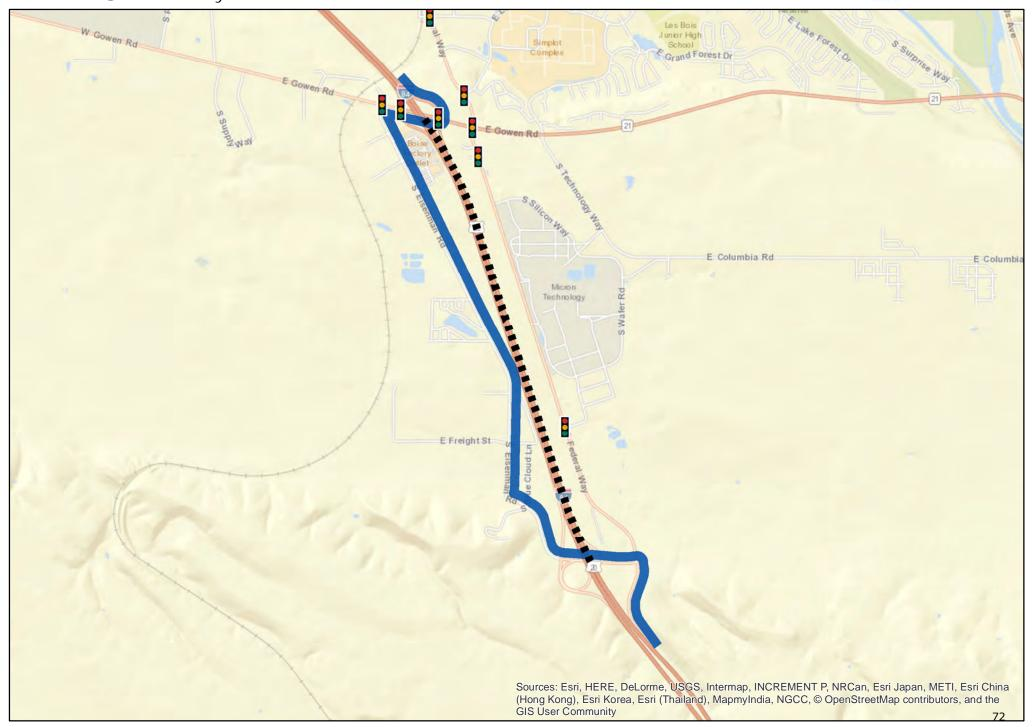
## Gowen Rd IC to Eisenman Rd IC: MP 57 - 59 Secondary Eastbound Detour





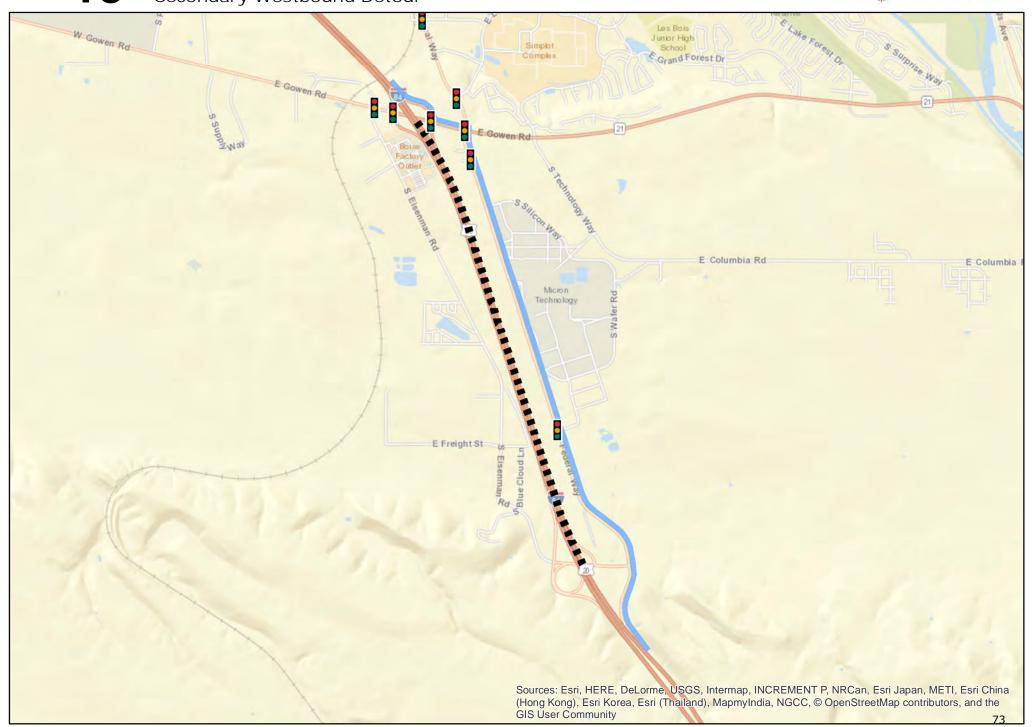
Gowen Rd IC to Eisenman Rd IC: MP 57 - 59 Primary Westbound Detour





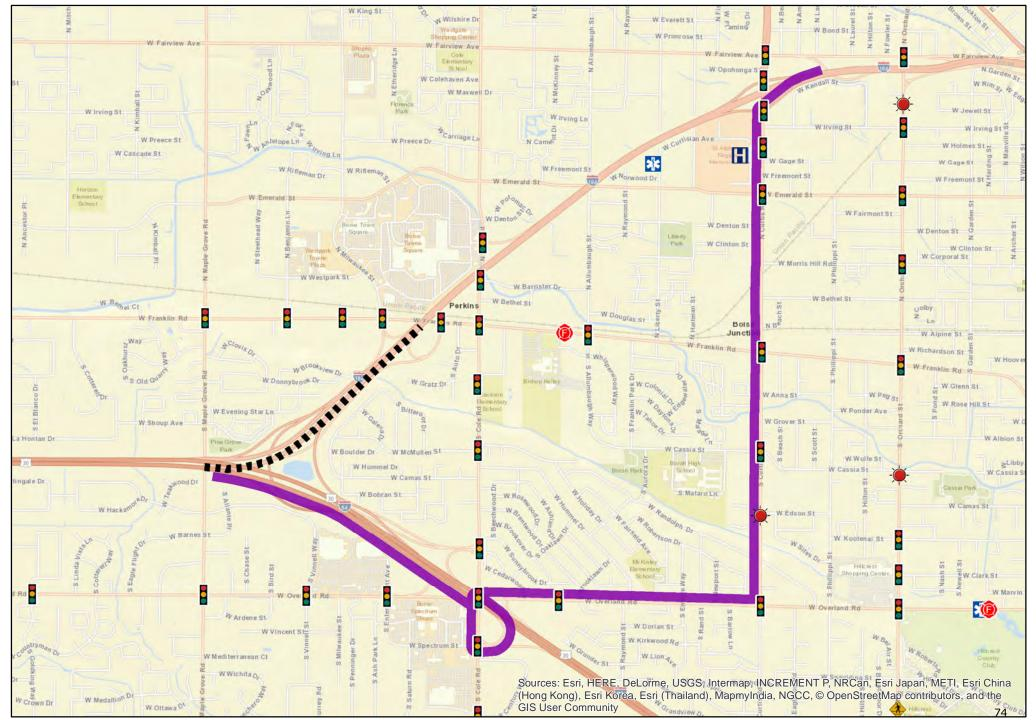
## Gowen Rd IC to Eisenman Rd IC: MP 57 - 59 Secondary Westbound Detour





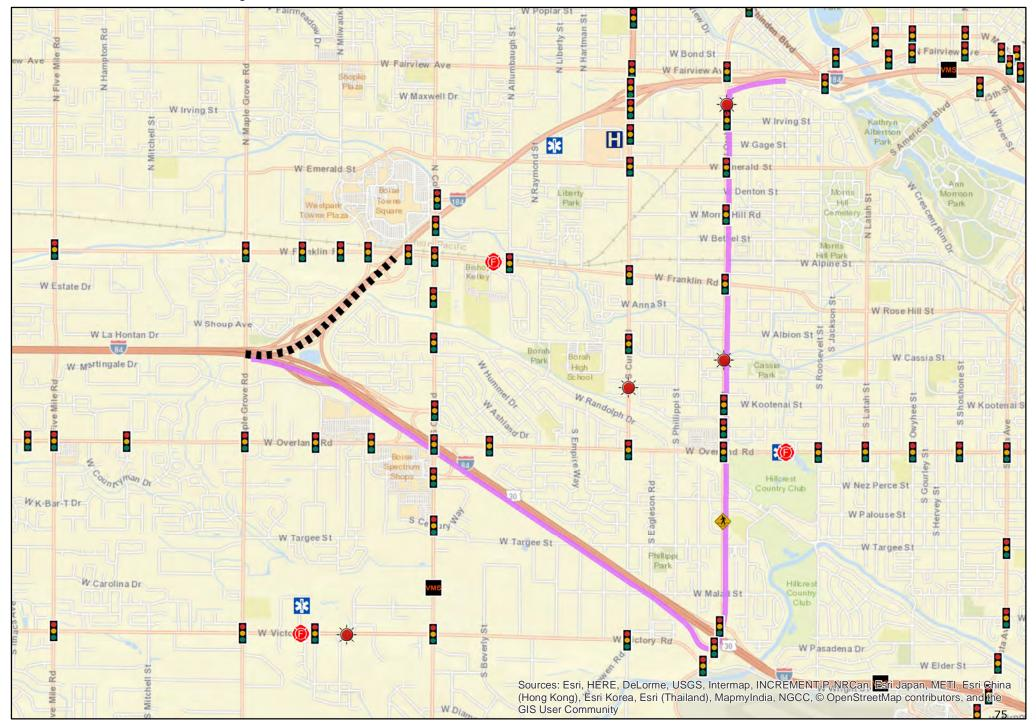
### Wye to Franklin Rd (Boise): MP 00 - 01 Primary Eastbound Detour





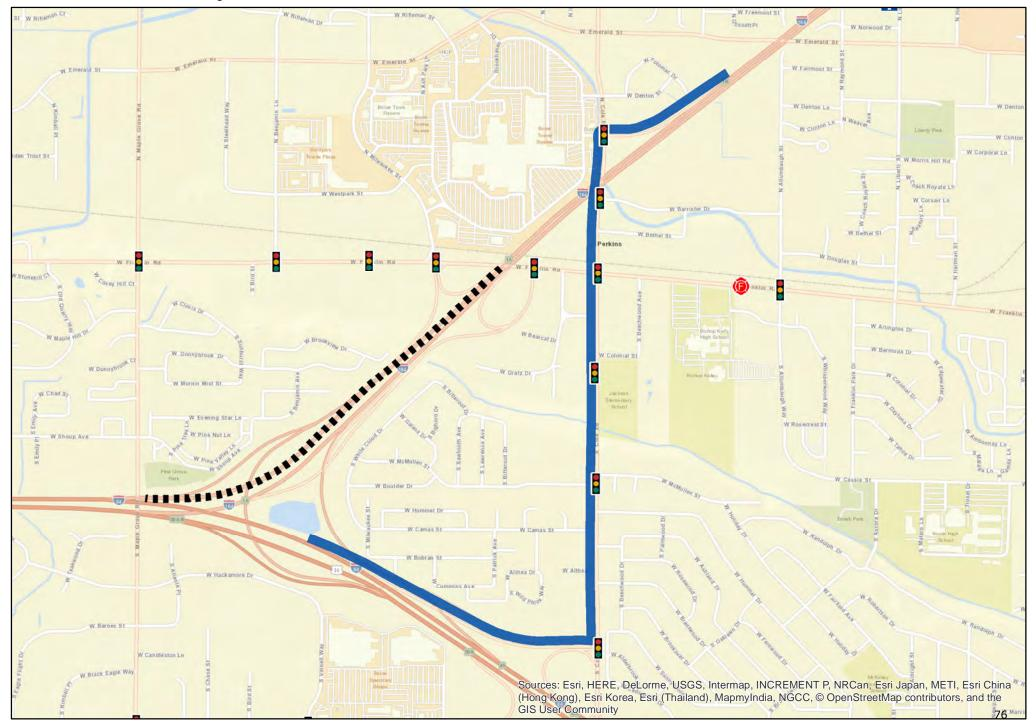
Wye to Franklin Rd (Boise): MP 00 - 01 Secondary Eastbound Detour





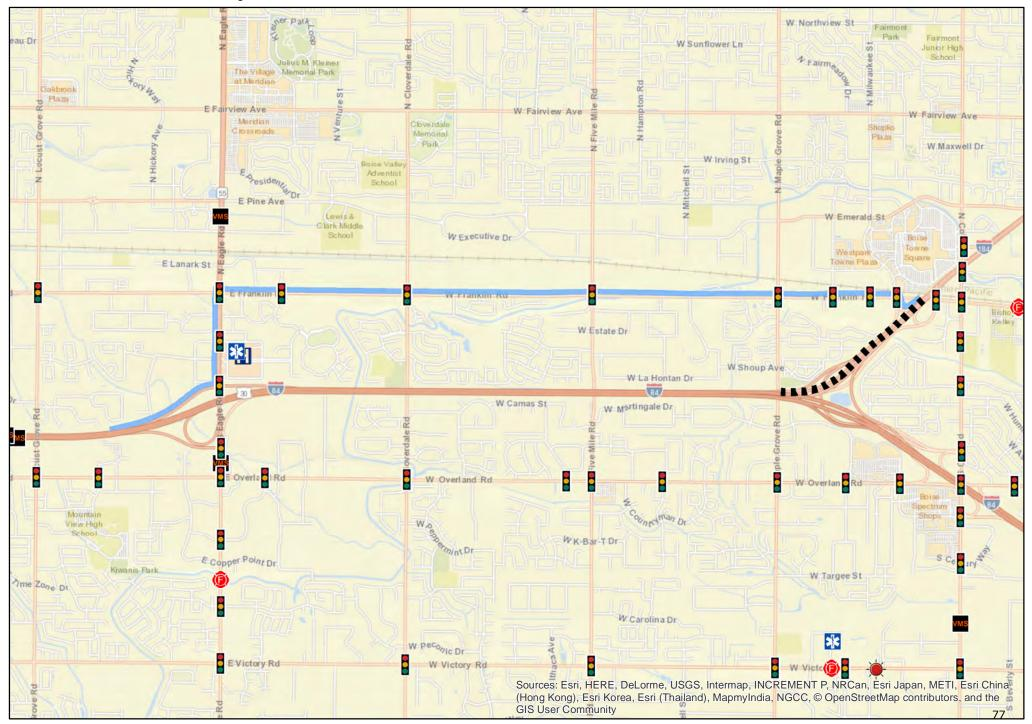
Wye to Franklin Rd (Boise): MP 00 - 01 Primary Westbound Detour





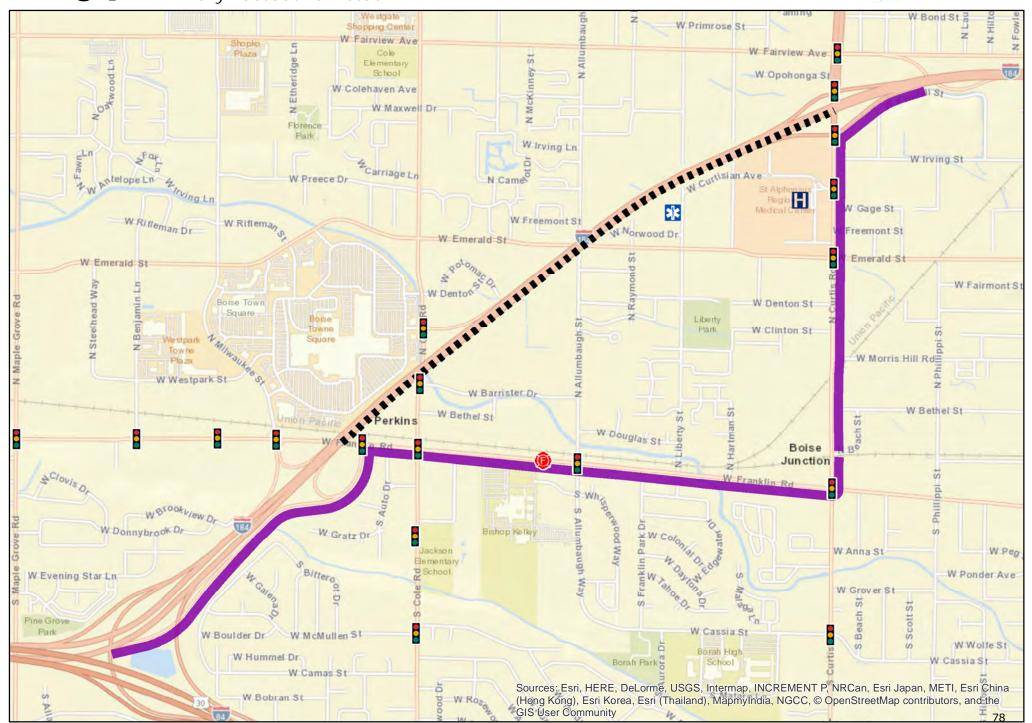
Wye to Franklin Rd (Boise): MP 00 - 01 Secondary Westbound Detour





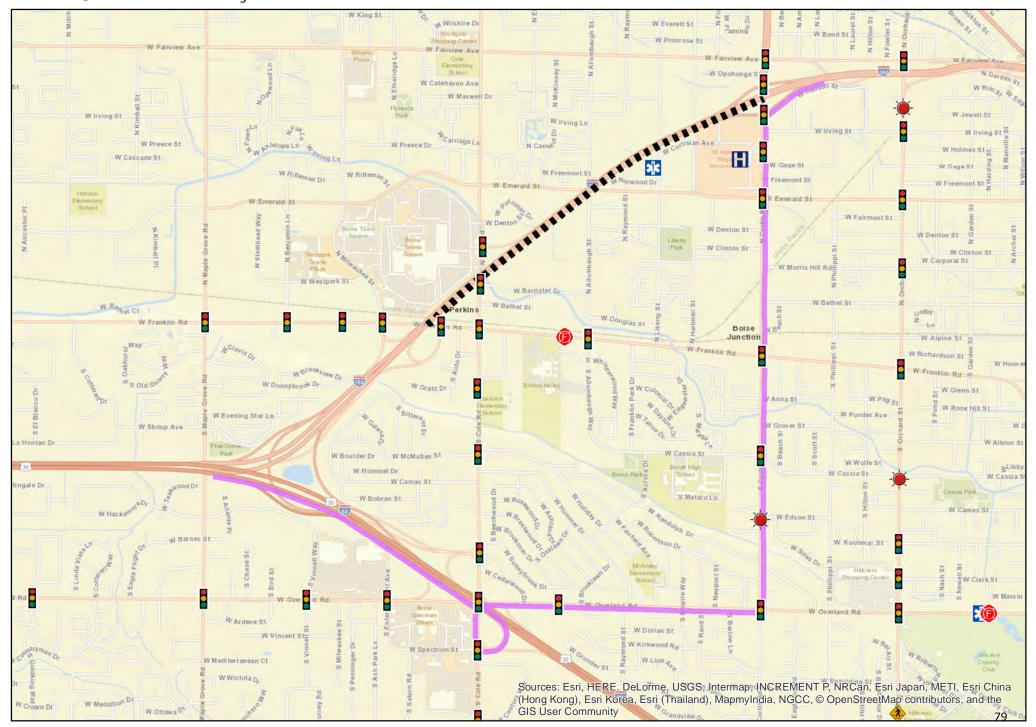
### Franklin Rd (Boise) to Curtis Rd IC: MP 01 - 02 Primary Eastbound Detour





Franklin Rd (Boise) to Curtis Rd IC: MP 01 - 02 Secondary Eastbound Detour





Franklin Rd (Boise) to Curtis Rd IC: MP 01 - 02 Primary Westbound Detour





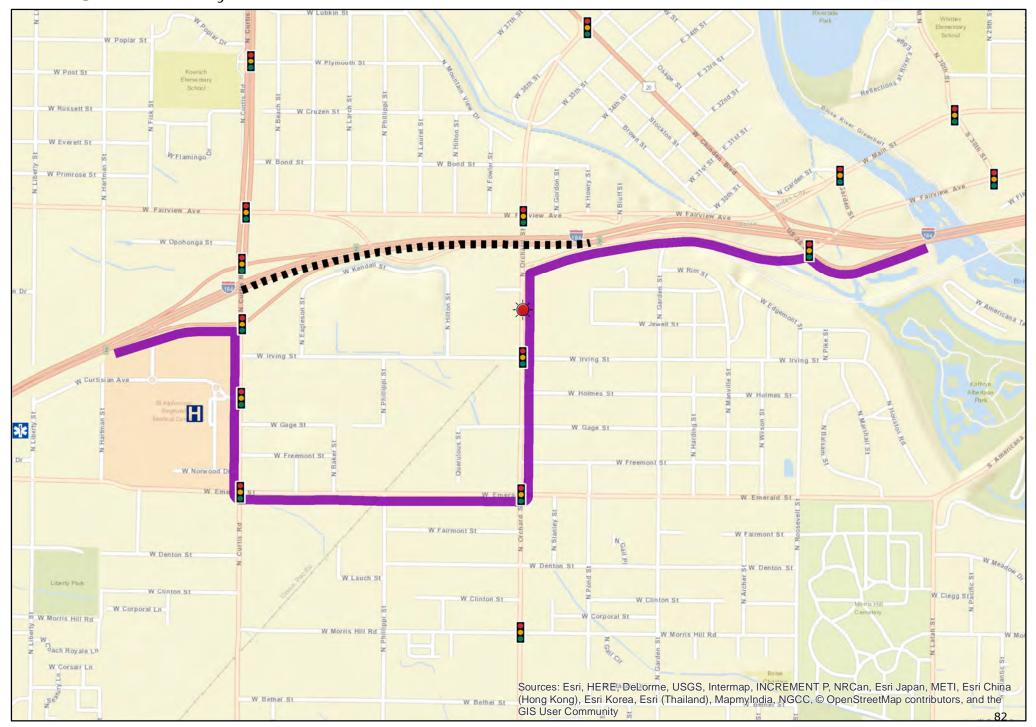
Franklin Rd (Boise) to Curtis Rd IC: MP 01 - 02 Secondary Westbound Detour





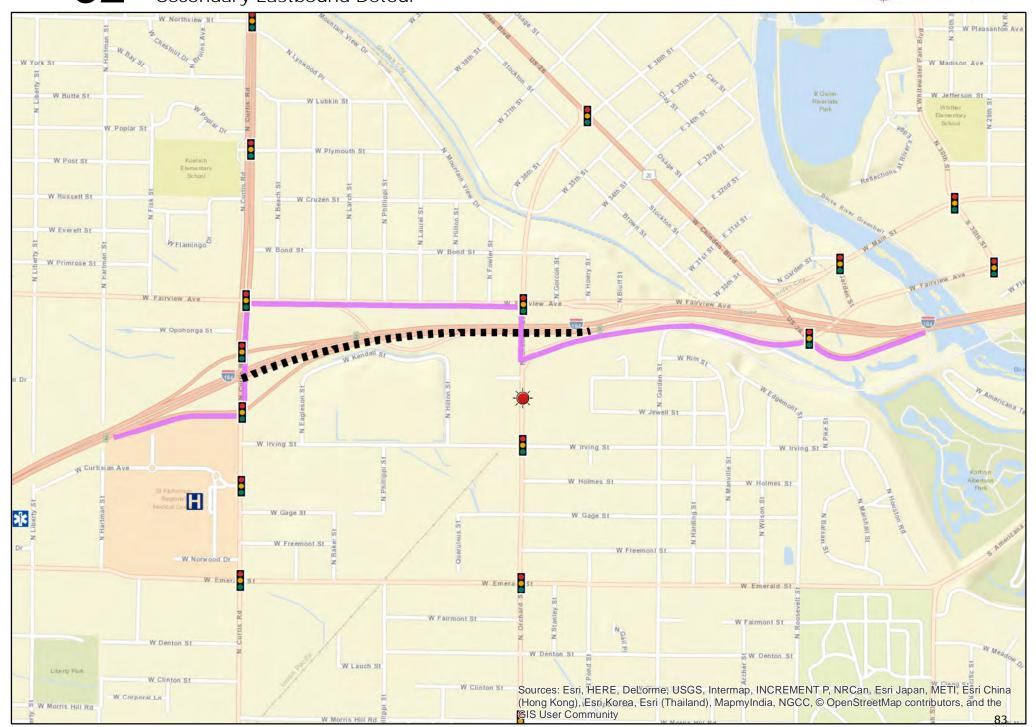
### Curtis Rd IC to Chinden Blvd: MP 02 - 03 Primary Eastbound Detour





#### Curtis Rd IC to Chinden Blvd: MP 02 - 03 Secondary Eastbound Detour





## Curtis Rd IC to Chinden Blvd: MP 02 - 03 Primary Westbound Detour





#### Curtis Rd IC to Chinden Blvd: MP 02 - 03 Secondary Westbound Detour





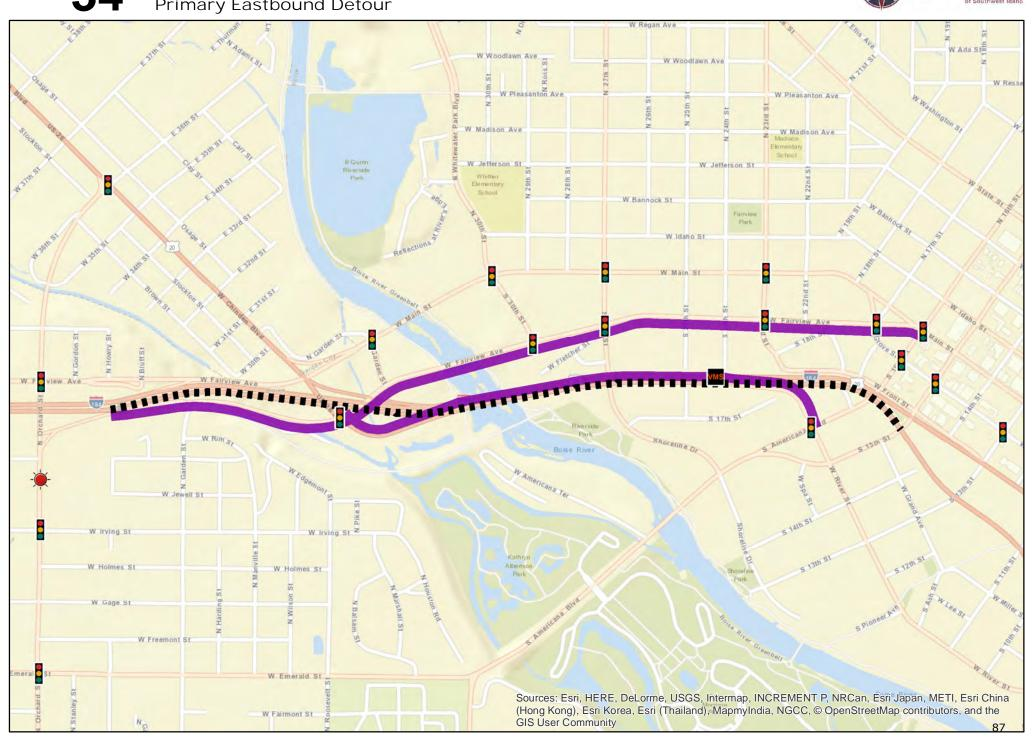
#### Curtis Rd IC to Chinden Blvd: MP 02 - 03 Secondary East Altbound Detour





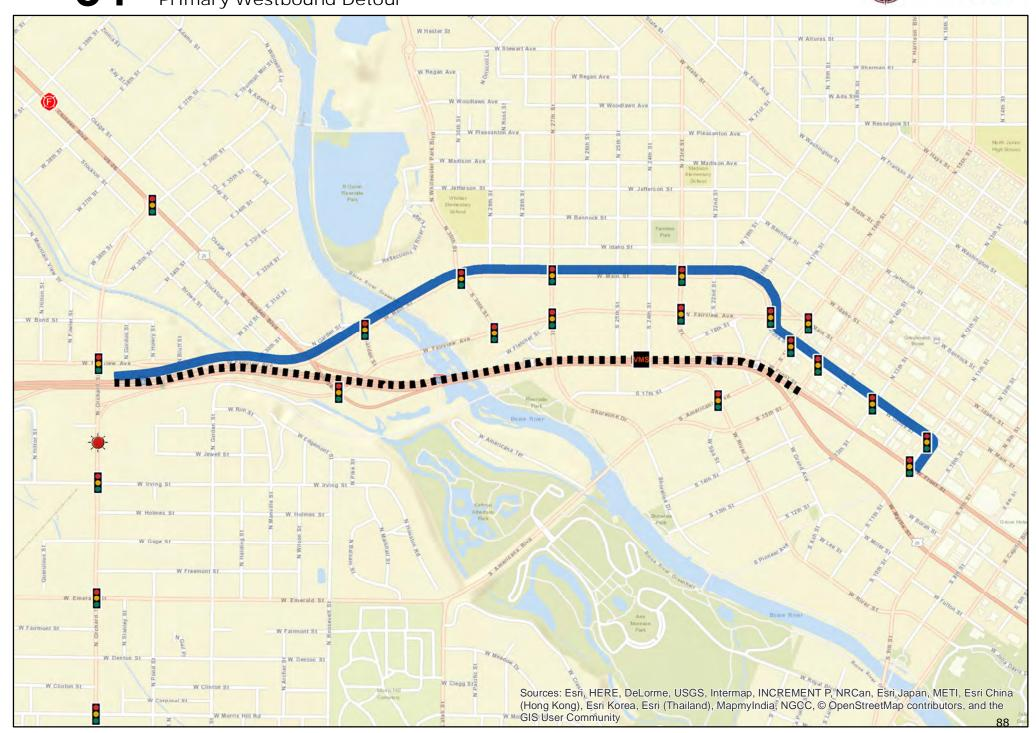
# Chinden Blvd to 13th St: MP 03 - End Primary Eastbound Detour





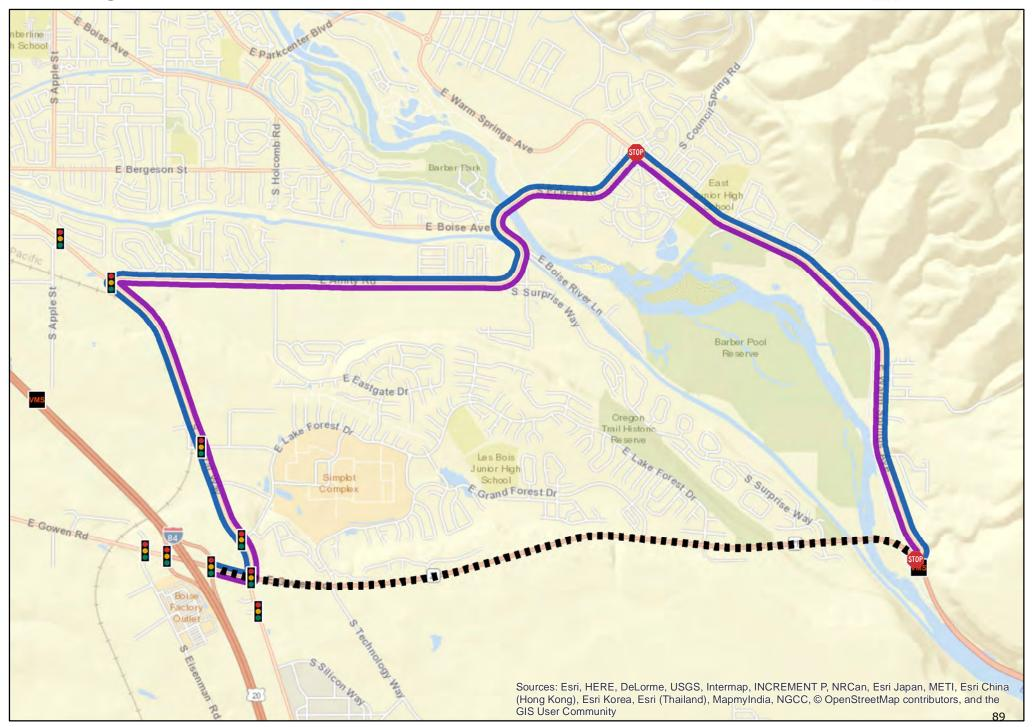
# Chinden Blvd to 13th St: MP 03 - End Primary Westbound Detour





Federal Way to Warm Springs Ave Arterial Detour: Bi-Directional





Segment Highway 44

1-84 to Old Highway 30
Arterial Detour: Bi-Directional



