# FY2021-2027 Regional Transportation Improvement Program

# **Detailed Project List (All Values in Thousands of Dollars)**





Regionally Significant:

Key #: 20789

Requesting Agency:
Project Year:
Total Previous Allocations:
Total Programmed Budget:
Total Cost (Prev. + Prog.): \$0

Project Description

Funding Source Program Local Match

# 10th Avenue Bridge, Caldwell

Regionally Significant: Inflated TIP Achievement:

Key #: 13055

Requesting Agency: City of Caldwell

**Project Year:** 

Total Previous Allocations: \$3,426 Total Programmed Budget: \$10 Total Cost (Prev. + Prog.): \$3,436

**Project Description** 

Replace bridge on 10th Avenue over Indian Creek in the City of Caldwell. Work includes a bicycle and pedestrian tunnel under the bridge.

Funding S	ource STBG-	U	Pro	gram L	ocal Hwy - Brid	lge	Local Match 7.34%			
Cost Year*	Preliminary Engineering	Preliminary Engineering Consulting	Right-of-Way	Utilities	Construction Engineering	Construction	Total	Federal Share	Local Share	
2021	0	0	0	0	10	0	10	9	1	
Fund Totals:	\$0	\$0	\$0	\$0	\$10	\$0	\$10	\$9	\$1	

#### 10th Avenue ITS and Overlay, Caldwell

Regionally Significant: Inflated TIP Achievement:

Key #: 13905

Requesting Agency: City of Caldwell

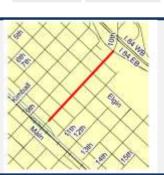
Project Year: PD

Total Previous Allocations: \$241
Total Programmed Budget: \$1,280
Total Cost (Prev. + Prog.): \$1,521

**Project Description** 

Overlay a half-mile section of 10th Avenue in downtown Caldwell from the railroad overpass to Interstate 84. Install intelligent transportation system (ITS) components and bring pedestrian facilities to current standards.

Funding So	ource STBG-	U	Pro	gram L	ocal Hwy - Urb	an	Local Match 7.34%			
Cost Year*	Preliminary Engineering	Preliminary Engineering Consulting	Right-of-Way	Utilities	Construction Engineering	Construction	Total	Federal Share	Local Share	
2021	20	7	0	0	0	0	27	25	2	
PD	0	0	0	0	160	1,093	1,253	1,161	92	
Fund Totals:	\$20	\$7	\$0	\$0	\$160	\$1,093	\$1,280	\$1,186	\$94	



#### 21st Avenue, Chicago Street to Cleveland Boulevard, Caldwell

Regionally Significant: Inflated Inflated IIP Achievement:

Key #: 13052

Requesting Agency: City of Caldwell

Project Year:

Total Previous Allocations: \$2,708
Total Programmed Budget: (\$17)
Total Cost (Prev. + Prog.): \$2,691

**Project Description** 

Widen 21st Avenue from Chicago Street to Cleveland Boulevard from a two-lane to a five-lane arterial. Work will include sidewalks, traffic signals, and railroad crossings.

Funding S	ource STP-U		Pro	gram L	ocal Hwy - Urb	an	Local Match 7.34%			
Cost Year*	Preliminary Engineering	Preliminary Engineering Consulting	Right-of-Way	Utilities	Construction Engineering	Construction	Total	Federal Share	Local Share	
2021	0	0	0	0	-17	0	-17	-16	-1	
Fund Totals:	\$0	\$0	\$0	\$0	(\$17)	\$0	(\$17)	(\$16)	(\$1)	

# ADA Ramps, Greenleaf

Regionally Significant: Inflated <u>TIP Achievement:</u>

**Key #: 22963** Safety

Requesting Agency: City of Greenleaf

Project Year: 2022

Total Previous Allocations: \$0 Total Programmed Budget: \$58 Total Cost (Prev. + Prog.): \$58

**Project Description** 

Construct eight wheelchair accessible sidewalk ramps in the City of Greenleaf. Ramps will conform to Americans with Disabilities Act (ADA) regulations.

Funding S	ource State		Pro	gram S	tate Hwy - Sys	tem Support		Local Match 100.00%		
Cost Year*	Preliminary Engineering	Preliminary Engineering Consulting	Right-of-Way	Utilities	Construction Engineering	Construction	Total	Federal Share	Local Share	
2022	0	0	0	0	0	58	58	0	58	
Fund Totals:	\$0	\$0	\$0	\$0	\$0	\$58	\$58	\$0	\$58	



# Bicycle and Pedestrian Bridge over North Channel of Boise River, Eagle

✓ Inflated Regionally Significant: **TIP Achievement:** 

Key #: 20841 Requesting Agency: City of Eagle

Project Year: 2023

**Total Previous Allocations: \$659 Total Programmed Budget: \$3,791** Total Cost (Prev. + Prog.): \$4,450

Safety



#### **Project Description**

Design and construct a bicycle and pedestrian bridge over the north channel of the Boise River adjacent to the State Highway 55 (Eagle Road) Bridge. The bicycle and pedestrian bridge will provide critical link between the Boise River Greenbelt, planned pathways, and a rapidly growing residential and commercial core area in the City of Eagle.

ınding S	ource TAP-TI	MA	Pro	gram L	ocal Hwy - Tra	nsportation Alte	ernatives	es Local Match 7.34%			
Cost Year*	Preliminary Engineering	Preliminary Engineering Consulting	Right-of-Way	Utilities	Construction Engineering	Construction	Total	Federal Share	Local Share		
2021	0	80	0	0	0	0	80	74	6		
2022	0	0	0	0	0	238	238	221	17		
2023	0	0	0	0	0	39	39	36	3		
Fund Totals:	\$0	\$80	\$0	\$0	\$0	\$277	\$357	\$331	\$26		

Funding So	ource Local F	Participating	Pro	gram H	wy - Local Par	tnerships	Local Match 100.00%			
Cost Year*	Preliminary Engineering	Preliminary Engineering Consulting	Right-of-Way	Utilities	Construction Engineering	Construction	Total	Federal Share	Local Share	
2023	0	0	0	0	565	594	1,159	0	1,159	
Fund Totals:	\$0	\$0	\$0	\$0	\$565	\$594	\$1,159	\$0	\$1,159	

Funding S	ource TAP-St	ate	Pro	Local Match 7.3	34%				
Cost Year*	Preliminary Engineering	Preliminary Engineering Consulting	Right-of-Way	Utilities	Construction Engineering	Construction	Total	Federal Share	Local Share
2023	0	0	0	0	0	548	548	508	40
Fund Totals:	\$0	\$0	\$0	\$0	\$0	\$548	\$548	\$508	\$40

Funding S	ource STBG-	TMA	Pro	gram L	ocal Hwy - Trai	nsportation Mar	nagement	Local Match 7.34%		
Cost Year*	Preliminary Engineering	Preliminary Engineering Consulting	Right-of-Way	Utilities	Construction Engineering	Construction	Total	Federal Share	Local Share	
2023	0	0	0	0	0	1,727	1,727	1,600	127	
Fund Totals:	\$0	\$0	\$0	\$0	\$0	\$1,727	\$1,727	\$1,600	\$127	

# Bicycle and Pedestrian, Permanent Automated Counters, Nampa, COMPASS

Regionally Significant: Inflated IIP Achievement:

Key #: 23026

Requesting Agency: COMPASS

Project Year: PD

Total Previous Allocations: \$0 Total Programmed Budget: \$40 Total Cost (Prev. + Prog.): \$40

**Project Description** 

Purchase up to five permanent automated bicycle and pedestrian counters in the Nampa Urbanized Area. Locations to be recommended by the COMPASS Active Transportation Workgroup.

Funding S	ource STBG-	U	Pro	gram L	ocal Hwy - Urb	an	Local Match 7.34%			
Cost Year*	Preliminary Engineering	Preliminary Engineering Consulting	Right-of-Way	Utilities	Construction Engineering	Construction	Total	Federal Share	Local Share	
PD	0	0	0	0	0	40	40	37	3	
Fund Totals:	\$0	\$0	\$0	\$0	\$0	\$40	\$40	\$37	\$3	

# Bicycle Improvements, Signs and Pavement Markings, Ada County

Regionally Significant: Inflated Inflated IIP Achievement:

Key #: 22995
Requesting Agency: ACHD

Project Year: 2021

Total Previous Allocations: \$0 Total Programmed Budget: \$203 Total Cost (Prev. + Prog.): \$203

**Project Description** 

Create approximately five low-stress bicycle routes by adding wayfinding signs and pavement markings in the Boise Urbanized Area. These routes will maximize safety, provide connectivity, and support the bicycle as a viable transportation option for Ada County residents.

Safetv

Funding S	ource Non-Pa	articipating (L	.ocal) Pro	gram H	wy - Local Par	tnerships		Local Match 7.34%			
Cost Year*	Preliminary Engineering	Preliminary Engineering Consulting	Right-of-Way	Utilities	Construction Engineering	Construction	Total	Federal Share	Local Share		
2021	1	46	0	0	0	0	47	44	3		
2022	0	0	0	0	0	156	156	145	11		
Fund Totals:	\$1	\$46	\$0	\$0	\$0	\$156	\$203	\$188	\$15		



# Bicycle Parking, Covered Bicycle Facility, Boise State

Regionally Significant: Inflated Inflated IIP Achievement:

Key #: 21913

Requesting Agency: Boise State University

**Project Year:** 

Total Previous Allocations: \$38 Total Programmed Budget: \$4 Total Cost (Prev. + Prog.): \$42

**Project Description** 

Construct one covered bicycle parking facility on the Boise State University campus. The covered parking shelters will provide shelter from the sun, rain, and snow.

Funding S	ource STBG-	TMA	Pro	gram L	ocal Hwy - Trai	nsportation Man	agement	Local Match 7.34%		
Cost Year*	Preliminary Engineering	Preliminary Engineering Consulting	Right-of-Way	Utilities	Construction Engineering	Construction	Total	Federal Share	Local Share	
2021	0	0	1	0	3	0	4	4	0	
Fund Totals:	\$0	\$0	\$1	\$0	\$3	\$0	\$4	\$4	\$0	

# Bicycle Parking, Secure Bicycle Facilities, Boise State

Regionally Significant: Inflated IIP Achievement:

Key#: 20095

Requesting Agency: Boise State University

**Project Year:** 

Total Previous Allocations: \$115 Total Programmed Budget: \$11 Total Cost (Prev. + Prog.): \$126

**Project Description** 

Construct a secured bike parking area for student and public access on the edge of the Boise State University campus. (Photo for illustrative purposes only.)

Funding So	ource STBG-	TMA	Pro	gram L	agement	Local Match 7.34%			
Cost Year*	Preliminary Engineering	Preliminary Engineering Consulting	Right-of-Way	Utilities	Construction Engineering	Construction	Total	Federal Share	Local Share
2021	1	0	0	0	10	0	11	10	1
Fund Totals:	\$1	\$0	\$0	\$0	\$10	\$0	\$11	\$10	\$1



#### Capital Maintenance, Phase 1, Boise Area - FY2019

Regionally Significant: Inflated <u>TIP Achievement:</u>

Key #: 13903

Requesting Agency: ACHD

Project Year: 2019

Total Previous Allocations: \$6,178 Total Programmed Budget: \$12 Total Cost (Prev. + Prog.): \$6,190

\$0

\$0



\$0

\$0

#### **Project Description**

Fund

Totals:

Supplement the local maintenance program to complete work such as overlays on arterials and collectors in the Boise Urbanized Area. Pavement rehabilitation, select pipe replacement, and upgrade of adjacent pedestrian ramps on: Amity Road, Enterprise Street to Production Street; Annett Street, Victory Road to Targee Street; Boise Avenue, Leadville Avenue to Gekeler Lane; Division Avenue; Enterprise Street, Amity Road to Commerce Avenue; Latah Street, Overland Road to Alpine Street; and Fairview Avenue, Locust Grove Road to Cloverdale Road.

rtoau.									
Funding S	ource Non-Pa	articipating (L	ocal) Pro	gram H	wy - Local Par	tnerships		Local Match 7.3	34%
Cost Year*	Preliminary Engineering	Preliminary Engineering Consulting	Right-of-Way	Utilities	Construction Engineering	Construction	Total	Federal Share	Local Share
2021	0	0	0	0	0	4	4	4	0
2022	0	0	0	0	0	8	8	7	1
Fund Totals:	\$0	\$0	\$0	\$0	\$0	\$12	\$12	\$11	\$1
Funding S	ource STBG-	TMA	Pro	gram L	ocal Hwy - Tra	nsportation Alte	rnatives	Local Match 7.3	34%
Cost Year*	Preliminary Engineering	Preliminary Engineering Consulting	Right-of-Way	Utilities	Construction Engineering	Construction	Total	Federal Share	Local Share
2021	0	0	0	0	3	-3	0	0	0

\$3

(\$3)

\$0

\$0

\$0

# Capital Maintenance, Phase 1, Boise Area - FY2020

Regionally Significant: **TIP Achievement:** 

Kev#: 18728

Requesting Agency: ACHD

Project Year: 2020

**Total Previous Allocations: \$4,719** Total Programmed Budget: \$115 Total Cost (Prev. + Prog.): \$4,834



Supplement the local pavement preservation program to complete pavement improvements on federal-aid highways in the Boise Urbanized Area. Work includes improvements to meet Americans with Disabilities Act (ADA) requirements to adjoining sidewalks. Segments include: 13th Street, Alturas Street to Brumback Street; Beacon Light Road, SH-16 to Ballantyne Lane; Cole Road, Lake Hazel Rd to Latigo Drive; Edna Street, Five Mile Road to Patton Avenue; Floating Feather Road, Lanewood Road to Linder Road; Hill Road Parkway, Horseshoe Bend Road to Seamans Gulch Road; Horseshoe Bend Road, State Street to Cemetery Entrance; Locust Grove Road, Ustick Road to McMillan Road; Pine Street, Linder Road to Meridian Road; and Technology Way, Columbia Road to SH-21.

Funding S	ource STBG-	TMA	Pro	gram L	ocal Hwy – HIP	2020	Local Match 7.34%			
Cost Year*	Preliminary Engineering	Preliminary Engineering Consulting	Right-of-Way	Utilities	Construction Engineering	Construction	Total	Federal Share	Local Share	
2021	0	0	0	0	6	0	6	6	0	
Fund Totals:	\$0	\$0	\$0	\$0	\$6	\$0	\$6	\$6	\$0	

<b>Funding So</b>	ource STBG-	TMA	Pro	gram Lo	ocal Hwy - Trai	nsportation Man	agement	Local Match 7.34%		
Cost Year*	Preliminary Engineering	Preliminary Engineering Consulting	Right-of-Way	Utilities	Construction Engineering	Construction	Total	Federal Share	Local Share	
2021	-1	0	0	0	110	0	109	101	8	
Fund Totals:	(\$1)	\$0	\$0	\$0	\$110	\$0	\$109	\$101	\$8	

#### Capital Maintenance, Phase 1, Boise Area – FY2021

✓ Inflated Regionally Significant: **TIP Achievement:** 

Key #: 18701 Requesting Agency: ACHD

Pavement Safety


Project Year: 2021

**Total Previous Allocations: \$494** Total Programmed Budget: \$4,750 Total Cost (Prev. + Prog.): \$5,244

#### **Project Description**

Supplement the local pavement preservation program to complete pavement improvements on federal-aid roadways in the Boise Urbanized Area. Work includes improvements to adjoining sidewalks to meet Americans with Disabilities Act (ADA) requirements. Segments include: Fairview Avenue, Maple Grove Road to Milwaukee Road: Curtis Road, Fairview Avenue to Ustick Road: Surprise Way, Amity Road to State Highway 21: Linden Street, Broadway Avenue to Gekeler Lane: Boise Avenue, Broadway Avenue to Gekeler Lane; and Pleasant Valley Road, Hollilynn Drive to Gowen Road.

Funding So	ource STBG-	TMA	Pro	gram L	ocal Hwy - Trai	nsportation Mar	agement	Local Match 7.34%		
Cost Year*	Preliminary Engineering	Preliminary Engineering Consulting	Right-of-Way	Utilities	Construction Engineering	Construction	Total	Federal Share	Local Share	
2021	-13	-69	0	0	425	4,407	4,750	4,401	349	
Fund Totals:	(\$13)	(\$69)	\$0	\$0	\$425	\$4,407	\$4,750	\$4,401	\$349	



# Capital Maintenance, Phase 2, Boise Area - FY2019

Regionally Significant: Inflated TIP Achievement:

Key #: 20003

Requesting Agency: ACHD

Project Year: 2019

Total Previous Allocations: \$2,200 Total Programmed Budget: \$304 Total Cost (Prev. + Prog.): \$2,504

#### **Project Description**

Supplement the local maintenance program for arterials and collectors within the Boise Urbanized Area. Pavement rehabilitation, select pipe replacement, and upgrade of adjacent pedestrian ramps on Emerald Street, Cole Road to Orchard Street; Orchard Street, Overland Road to Franklin Road (subject to change). More details can be found in ACHD's Design and Construction Review online: http://www.achdidaho.org/Projects/DCR/DCR.pdf.

Funding S	Funding Source Non-Participating (Local) Program Hwy - Local Partnerships Local Match 7.34%											
Cost Year*	Preliminary Engineering	Preliminary Engineering Consulting	Right-of-Way	Utilities	Construction Engineering	Construction	Total	Federal Share	Local Share			
2021	0	0	0	0	0	4	4	4	0			
2022	0	0	0	0	0	1	1	1	0			
Fund Totals:	\$0	\$0	\$0	\$0	\$0	\$5	\$5	\$5	\$0			

Funding So	ource STBG-	TMA	Program Local Hwy - Transportation Management   Local Match 7.34%							
Cost Year*	Preliminary Engineering	Preliminary Engineering Consulting	Right-of-Way	Utilities	Construction Engineering	Construction	Total	Federal Share	Local Share	
2021	0	0	0	0	75	225	300	278	22	
2022	-3	-2	0	0	30	-26	-1	-1	0	
Fund Totals:	(\$3)	(\$2)	\$0	\$0	\$105	\$199	\$299	\$277	\$22	

#### Capital Maintenance, Phase 2, Boise Area - FY2020

Regionally Significant: Inflated TIP Achievement:

Key #: 19887

Requesting Agency: ACHD

Project Year: 2020

Total Previous Allocations: \$1,682 Total Programmed Budget: \$60 Total Cost (Prev. + Prog.): \$1,742

#### **Project Description**

Supplement the local pavement preservation program to complete pavement improvements on federal-aid highways in the Boise Urbanized Area. Work includes improvements to meet Americans with Disabilities Act (ADA) requirements to adjoining sidewalks. Segments include: Gowen Road, Orchard Street to Broadway Avenue.

<b>Funding S</b>	ource STBG-	ТМА	Pro	gram L	ocal Hwy - Trai	nsportation Man	agement	Local Match 7.34%		
Cost Year*	Preliminary Engineering	Preliminary Engineering Consulting	Right-of-Way	Utilities	Construction Engineering	Construction	Total	Federal Share	Local Share	
2021	0	0	0	0	60	0	60	56	4	
Fund Totals:	\$0	\$0	\$0	\$0	\$60	\$0	\$60	\$56	\$4	



# Capital Maintenance, Phase 2, Boise Area – FY2021

Regionally Significant: Inflated <u>TIP Achievement:</u>

Key #: 20129
Requesting Agency: ACHD

Pavement Safety

Project Year: 2021

Total Previous Allocations: \$242 Total Programmed Budget: \$3,427 Total Cost (Prev. + Prog.): \$3,669

#### **Project Description**



Funding S	ource Local I	Participating	Pro	gram H	wy - Local Par	tnerships	Local Match 100.00%			
Cost Year*	Preliminary Engineering	Preliminary Engineering Consulting	Right-of-Way	Utilities	Construction Engineering	Construction	Total	Federal Share	Local Share	
2021	0	0	0	0	0	321	321	0	321	
Fund Totals:	\$0	\$0	\$0	\$0	\$0	\$321	\$321	\$0	\$321	

Funding S	ource STBG-	TMA	Pro	gram L	ocal Hwy - Trai	nsportation Mar	nagement	Local Match 7.34%		
Cost Year*	Preliminary Engineering	Preliminary Engineering Consulting	Right-of-Way	Utilities	Construction Engineering	Construction	Total	Federal Share	Local Share	
2021	0	0	0	0	276	1,744	2,020	1,872	148	
2022	0	0	0	0	0	321	321	297	24	
Fund Totals:	\$0	\$0	\$0	\$0	\$276	\$2,065	\$2,341	\$2,169	\$172	

<b>Funding S</b>	ource STBG-	ТМА	Pro	gram L	ocal Hwy – HIF	2020	Local Match 7.34%			
Cost Year*	Preliminary Engineering	Preliminary Engineering Consulting	Right-of-Way	Utilities	Construction Engineering	Construction	Total	Federal Share	Local Share	
2021	0	0	0	0	0	153	153	142	11	
Fund Totals:	\$0	\$0	\$0	\$0	\$0	\$153	\$153	\$142	\$11	

Funding S	ource STBG-	ТМА	Pro	gram L	ocal Hwy – HIP	2021	Local Match 7.34%			
Cost Year*	Preliminary Engineering	Preliminary Engineering Consulting	Right-of-Way	Utilities	Construction Engineering	Construction	Total	Federal Share	Local Share	
2021	0	0	0	0	0	612	612	567	45	
Fund Totals:	\$0	\$0	\$0	\$0	\$0	\$612	\$612	\$567	\$45	

#### Capital Maintenance, Phase 3, Boise Area - FY2019

Regionally Significant: Inflated TIP Achievement:

Key #: 20091

Requesting Agency: ACHD

Project Year: 2019

Total Previous Allocations: \$588
Total Programmed Budget: \$23
Total Cost (Prev. + Prog.): \$611

#### **Project Description**

Supports the local maintenance program for arterials and collectors within the Boise Urbanized Area. Pavement rehabilitation, select pipe replacement, and upgrade of adjacent pedestrian ramps on Cherry Lane, Shoshone Street to Broxon Street; Elder Street, Owyhee Street to Vista Avenue; and Owyhee Street, Elder Street to Cherry Lane (subject to change). More details can be found in ACHD's Design and Construction Review online:

http://www.achdidaho.org/Projects/DCR/DCR.pdf.



#### Capital Maintenance, Phase 3, Boise Area - FY2020

Regionally Significant: Inflated IIP Achievement:

Key #: 19847

Requesting Agency: ACHD

Project Year: 2020

Total Previous Allocations: \$620 Total Programmed Budget: \$17 Total Cost (Prev. + Prog.): \$637

#### **Project Description**

Supplement the local pavement preservation program to complete pavement improvements on federal-aid highways in the Boise Urbanized Area. Work includes improvements to meet Americans with Disabilities Act (ADA) requirements to adjoining sidewalks. Segments include: Owyhee Street from Cherry Lane to Overland Road.

Funding S	ource STBG-	TMA	Pro	gram L	agement	Local Match 7.34%			
Cost Year*	Preliminary Engineering	Preliminary Engineering Consulting	Right-of-Way	Utilities	Construction Engineering	Construction	Total	Federal Share	Local Share
2021	0	0	0	0	17	0	17	16	1
Fund Totals:	\$0	\$0	\$0	\$0	\$17	\$0	\$17	\$16	\$1



#### Capital Maintenance, Phase 3, Boise Area - FY2021

✓ Inflated Regionally Significant: **TIP Achievement:** 

Key #: 20159

Requesting Agency: ACHD

Pavement Safety

Project Year: 2021

**Total Previous Allocations: \$91 Total Programmed Budget: \$666** Total Cost (Prev. + Prog.): \$757

**Project Description** 

Supplement the local pavement preservation program to complete pavement improvements on federal-aid roadways in the Boise Urbanized Area. Work includes improvements to adjoining sidewalks to meet Americans with Disabilities Act (ADA) requirements. Segment: NW 8th Street between Pine Avenue and Cherry Lane in the City of Meridian.

Funding S	ource STBG-	TMA	Pro	Local Match 7.3	Match 7.34%				
Cost Year*	Preliminary Engineering	Preliminary Engineering Consulting	Right-of-Way	Utilities	Construction Engineering	Construction	Total	Federal Share	Local Share
2021	0	0	0	0	57	609	666	617	49
Fund Totals:	\$0	\$0	\$0	\$0	\$57	\$609	\$666	\$617	\$49

# Centennial Way Roundabout, Caldwell

Regionally Significant: ✓ Inflated **TIP Achievement:** 

Key #: 13484

Safety

Requesting Agency: City of Caldwell

Project Year: 2023

**Total Previous Allocations: \$422 Total Programmed Budget: \$3,629** Total Cost (Prev. + Prog.): \$4,051

#### **Project Description**

Replace a six-legged intersection at State Highway 19 (Simplot Boulevard) and Interstate 84-B (Centennial Way, Cleveland Boulevard, and Blaine Street) with a roundabout intersection in the City of Caldwell.

<b>Funding So</b>	ource STBG-	U	Pro	gram L	ocal Hwy - Urb	an	Local Match 7.34%			
Cost Year*	Preliminary Engineering	Preliminary Engineering Consulting	Right-of-Way	Utilities	Construction Engineering	Construction	Total	Federal Share	Local Share	
2021	3	3	0	0	0	0	6	6	0	
2023	0	0	0	0	479	2,532	3,011	2,790	221	
Fund Totals:	\$3	\$3	\$0	\$0	\$479	\$2,532	\$3,017	\$2,796	\$221	

F	unding So	ource STBG-	State	Pro	Program State Hwy - Pavement Preservation Local Match 7						
	Cost Year*	Preliminary Engineering	Preliminary Engineering Consulting	Right-of-Way	Utilities	Construction Engineering	Construction	Total	Federal Share	Local Share	
	2023	0	0	0	0	0	612	612	567	45	
	Fund Totals:	\$0	\$0	\$0	\$0	\$0	\$612	\$612	\$567	\$45	



# Cherry Lane, 11th Avenue North to Idaho Center Boulevard, Nampa

Regionally Significant: Inflated IIP Achievement:

Key #: 22438

Requesting Agency: City of Nampa

Project Year: PD

Total Previous Allocations: \$0
Total Programmed Budget: \$1,371
Total Cost (Prev. + Prog.): \$1,371

**Project Description** 

Rebuild Cherry Lane between 11th Avenue North and Idaho Center Boulevard in the City of Nampa. Work includes adding a center turn lane, pedestrian and bicycle lanes, and intersection improvements.

Funding So	ource STBG-	U	Pro	gram L	ocal Hwy - Urb	an	Local Match 7.34%			
Cost Year*	Preliminary Engineering	Preliminary Engineering Consulting	Right-of-Way	Utilities	Construction Engineering	Construction	Total	Federal Share	Local Share	
2022	44	31	0	0	0	0	75	69	6	
2023	0	100	0	0	0	0	100	93	7	
PD	0	0	0	0	193	1,003	1,196	1,108	88	
Fund Totals:	\$44	\$131	\$0	\$0	\$193	\$1,003	\$1,371	\$1,270	\$101	

#### Cherry Lane, Franklin Boulevard to 11th Avenue North, Rebuild, Nampa

Regionally Significant: Inflated TIP Achievement:

Key #: 22017

Requesting Agency: City of Nampa

Project Year: PD

Total Previous Allocations: \$200 Total Programmed Budget: \$1,324 Total Cost (Prev. + Prog.): \$1,524

**Project Description** 

Rebuild Cherry Lane from Franklin Boulevard to 11th Avenue North in the City of Nampa. Work includes adding a center turn lane, pedestrian and bicycle lanes, and intersection improvements.

Funding S	ource STBG-	U	Pro	gram L	ocal Hwy - Urb	an	Local Match 7.34%			
Cost Year*	Preliminary Engineering	Preliminary Engineering Consulting	Right-of-Way	Utilities	Construction Engineering	Construction	Total	Federal Share	Local Share	
2021	30	100	0	0	0	0	130	120	10	
PD	0	0	0	0	326	868	1,194	1,106	88	
Fund Totals:	\$30	\$100	\$0	\$0	\$326	\$868	\$1,324	\$1,227	\$97	



#### Cole Road, McGlochlin Street to Victory Road, Boise

✓ Inflated Regionally Significant: **TIP Achievement:** 

Key #: IN205-97

Requesting Agency: ACHD Project Year: 2020-2021

**Total Previous Allocations: \$5,227 Total Programmed Budget: \$2.501** Total Cost (Prev. + Prog.): \$7,728

#### **Project Description**

Widen Cole Road from McGlochlin Street to Victory Road in the City of Boise to five lanes with median U-turns. Project also includes intersection improvements at Cole Road and Victory Road to seven lanes in each direction. Work also includes widening a bridge to five lanes and adding an enhanced pedestrian crossing at Cole Road and Diamond Street.

Bridge

Safety

**NHS-LOTTR** 

Funding S	unding Source Local (Regionally Significant) Program Hwy - Local Partnerships Local Match 100.00%													
Cost Year*	Preliminary Engineering	Preliminary Engineering Consulting	Right-of-Way	Utilities	Construction Engineering	Construction	Total	Federal Share	Local Share					
2021	0	10	1,000	0	34	1,457	2,501	0	2,501					
Fund Totals:	\$0	\$10	\$1,000	\$0	\$34	\$1,457	\$2,501	\$0	\$2,501					

# Colorado and Holly, Signal and Pedestrian Improvements, Nampa

Regionally Significant: ✓ Inflated **TIP Achievement:** 

Key #: 13486

Requesting Agency: City of Nampa

Project Year: 2020

**Total Previous Allocations: \$1,507 Total Programmed Budget: \$0** Total Cost (Prev. + Prog.): \$1,507

**Project Description** 

Install traffic signals and pedestrian-friendly improvements at the intersection of Colorado Avenue and Holly Street in the City of Nampa.

Funding	Source STBG-	-U	Pro	gram L	ocal Hwy - Urb	an		Local Match 7.34%			
Cos Yea	•	Preliminary Engineering Consulting	Right-of-Way	Utilities	Construction Engineering	Construction	Total	Federal Share	Local Share		
202	21 0	0	0	0	-60	60	0	0	0		
Fund	\$0	\$0	\$0	\$0	(\$60)	\$60	\$0	\$0	\$0		



#### Commuteride, ACHD

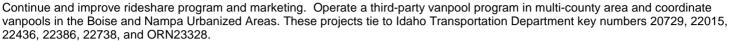
Regionally Significant: Inflated IIP Achievement:

Key #: CPA3

Requesting Agency: ACHD
Project Year: 2021-2026
Total Previous Allocations: \$275

Total Previous Allocations: \$275
Total Programmed Budget: \$1,375
Total Cost (Prev. + Prog.): \$1,650

**Project Description** 



Funding S	ource STBG-	TMA	Pro	gram L	ocal Hwy - Tra	nsportation Ma	nagement	Local Match 0.00%		
Cost Year*	Preliminary Engineering	Preliminary Engineering Consulting	Right-of-Way	Utilities	Construction Engineering	Construction	Total	Federal Share	Local Share	
2022	0	0	0	0	0	220	220	220	0	
2023	0	0	0	0	0	220	220	220	0	
2024	0	0	0	0	0	220	220	220	0	
2025	0	0	0	0	0	220	220	220	0	
PD	0	0	0	0	0	220	220	220	0	
Fund Totals:	\$0	\$0	\$0	\$0	\$0	\$1,100	\$1,100	\$1,100	\$0	

<b>Funding S</b>	ource STBG-	U	Pro	gram L	ocal Hwy - Urb	an	Local Match 0.00%			
Cost Year*	Preliminary Engineering	Preliminary Engineering Consulting	Right-of-Way	Utilities	Construction Engineering	Construction	Total	Federal Share	Local Share	
2022	0	0	0	0	0	110	110	110	0	
2024	0	0	0	0	0	55	55	55	0	
2025	0	0	0	0	0	55	55	55	0	
PD	0	0	0	0	0	55	55	55	0	
Fund Totals:	\$0	\$0	\$0	\$0	\$0	\$275	\$275	\$275	\$0	

#### Commuteride, ACHD, Van Replacements, Canyon County

Regionally Significant:

Key #: 20136a

Inflated

**TIP Achievement:** 

Transit Asset Management

Requesting Agency: ACHD Project Year: 2020-2022

Total Previous Allocations: \$290 Total Programmed Budget: \$772 Total Cost (Prev. + Prog.): \$1,062

**Project Description** 

Replace Commuteride vans in the Nampa Urbanized Area and rural areas using funds for bus and bus facilities.

Funding S	ource FTA 53	39 SU	Pro	gram Tı	ransit Capital	Local Match 20.00%			
Cost Year*	Preliminary Engineering	Preliminary Engineering Consulting	Right-of-Way	Utilities	Construction Engineering	Construction	Total	Federal Share	Local Share
2022	0	0	0	0	0	772	772	618	154
Fund Totals:	\$0	\$0	\$0	\$0	\$0	\$772	\$772	\$618	\$154



#### Cost Increase Set-Aside

Regionally Significant: ☐ Inflated **TIP Achievement:** 

Key #: 15001

Requesting Agency: COMPASS Project Year: 2022-2024 **Total Previous Allocations: \$0 Total Programmed Budget: \$51** Total Cost (Prev. + Prog.): \$51

**Project Description** 

Set-aside for cost increases. Funds currently unprogrammed.



Funding So	ource TAP-TI	MA	Pro	gram L	ocal Hwy - Tra	nsportation Alte	rnatives	Local Match 7.34%		
Cost Year*	Preliminary Engineering	Preliminary Engineering Consulting	Right-of-Way	Utilities	Construction Engineering	Construction	Total	Federal Share	Local Share	
2024	0	0	0	0	0	5	5	5	0	
Fund Totals:	\$0	\$0	\$0	\$0	\$0	\$5	\$5	\$5	\$0	
Funding So	ource STBG-	TMA	Pro	gram L	ocal Hwy - Tra	nsportation Mai	nagement	Local Match 7.3	34%	
Funding So Cost Year*	ource STBG- Preliminary Engineering	TMA Preliminary Engineering Consulting	Pro Right-of-Way	gram Lo Utilities	ocal Hwy - Tra Construction Engineering	nsportation Mai Construction	Total	Local Match 7.3	34% Local Share	
Cost	Preliminary	Preliminary Engineering		_	Construction		1 -			

# Eagle Road, Amity Road to Victory Road, Meridian

✓ Inflated Regionally Significant: **TIP Achievement:** Key #: RD207-33

Requesting Agency: ACHD

Project Year: 2021-2022

**Total Previous Allocations: \$328 Total Programmed Budget: \$5,097** Total Cost (Prev. + Prog.): \$5,425

**Project Description** 



Widen Eagle Road from Amity Road to Victory Road in the City of Meridian to five lanes with curb, gutter, sidewalk, and level three bike lanes. Project includes enhanced pedestrian crossing facility at Rome Drive and a roundabout at Eagle Road and Zaldia Drive.

Safety

<b>Funding S</b>	unding Source Local (Regionally Significant) Program Hwy - Local Partnerships Local Match 100.00%													
Cost Year*	Preliminary Engineering	Preliminary Engineering Consulting	Right-of-Way	Utilities	Construction Engineering	Construction	Total	Federal Share	Local Share					
2021	0	0	0	11	0	4,593	4,604	0	4,604					
2022	0	0	0	0	0	493	493	0	493					
Fund Totals:	\$0	\$0	\$0	\$11	\$0	\$5,086	\$5,097	\$0	\$5,097					

#### Eagle Road, Lake Hazel Road to Amity Road, Meridian

✓ Inflated Regionally Significant: **TIP Achievement:** 

Key #: RD216-04

Safety

Requesting Agency: ACHD

Project Year: 2023

**Total Previous Allocations: \$0** Total Programmed Budget: \$7.104 Total Cost (Prev. + Prog.): \$7,104

**Project Description** 

Widen Eagle Road from Lake Hazel Road to Amity Road in the City of Meridian to five lanes with curb, gutter, sidewalk, and a level three bike facility. Project includes a roundabout at Taconic Drive.

Funding S	ource Local (	Local Match 100.00%							
Cost Year*	Preliminary Engineering	Preliminary Engineering Consulting	Right-of-Way	Utilities	Construction Engineering	Construction	Total	Federal Share	Local Share
2021	0	391	4	0	0	0	395	0	395
2022	0	15	1,347	0	0	0	1,362	0	1,362
2023	0	0	0	132	46	5,169	5,347	0	5,347
Fund Totals:	\$0	\$406	\$1,351	\$132	\$46	\$5,169	\$7,104	\$0	\$7,104

# Fairview Avenue, Locust Grove Road to SH-55 (Eagle Road), Meridian

Regionally Significant: 🗹

Inflated

**TIP Achievement:** 

Key #: RC0133

Requesting Agency: ACHD

Safety

**NHS-LOTTR** 

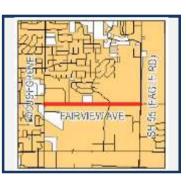
Project Year: 2023

**Total Previous Allocations: \$39 Total Programmed Budget: \$3,013** Total Cost (Prev. + Prog.): \$3,052

**Project Description** 

Widen Fairview Avenue from Locust Grove Road to State Highway 55 (Eagle Road) to seven lanes in the City of Meridian. Project includes curb, gutter, sidewalk, and buffered bicycle lanes.

Funding S	ource Local (		Local Match 100.00%						
Cost Year*	Preliminary Engineering	Preliminary Engineering Consulting	Right-of-Way	Utilities	Construction Engineering	Construction	Total	Federal Share	Local Share
2021	0	158	345	0	0	0	503	0	503
2022	0	30	300	0	0	0	330	0	330
2023	0	0	0	0	0	2,180	2,180	0	2,180
Fund Totals:	\$0	\$188	\$645	\$0	\$0	\$2,180	\$3,013	\$0	\$3,013



# Five Mile Road Overpass and Widening, NEPA, Boise

Inflated Regionally Significant: **TIP Achievement:** 

Key #: 23095

Requesting Agency: ACHD Project Year: 2025 ITD

**Total Previous Allocations: \$0 Total Programmed Budget: \$2.686** Total Cost (Prev. + Prog.): \$2,686

#### **Project Description**



Franklin Road

To begin preliminary design and National Environmental Policy Act (NEPA) environmental review to replace the Five Mile Road overpass over Interstate 84, widen the bridge from two lanes to four lanes, and widen Five Mile Road from two lanes to five lanes from just north of Overland Road to Franklin Road in the City of Boise. Work includes curb, gutter, sidewalks, and enhanced bike lanes on both sides of the roadway. (Construction is considered "unfunded.")

<b>Funding S</b>	ource State		Pro	gram S	tate Highway -	Safety		Local Match 10	0.00%
Cost Year*	Preliminary Engineering	Preliminary Engineering Consulting	Right-of-Way	Utilities	Construction Engineering	Construction	Total	Federal Share	Local Share
2022	0	101	0	0	0	0	101	0	101
Fund Totals:	\$0	\$101	\$0	\$0	\$0	\$0	\$101	\$0	\$101

<b>Funding So</b>	ource Local I	Participating	Pro	gram H	wy - Local Par	tnerships	Local Match 100.00%		
Cost Year*	Preliminary Engineering	Preliminary Engineering Consulting	Right-of-Way	Utilities	Construction Engineering	Construction	Total	Federal Share	Local Share
2021	5	0	0	0	0	0	5	0	5
2022	0	245	0	0	0	0	245	0	245
2023	0	652	0	0	0	0	652	0	652
2024	0	0	565	0	0	0	565	0	565
2025	0	0	566	0	0	0	566	0	566
Fund Totals:	\$5	\$897	\$1,131	\$0	\$0	\$0	\$2,033	\$0	\$2,033

Funding S	ource STBG-	TMA	Pro	gram Lo	ocal Hwy - Tra	agement	Local Match 7.34%		
Cost Year*	Preliminary Engineering	Preliminary Engineering Consulting	Right-of-Way	Utilities	Construction Engineering	Construction	Total	Federal Share	Local Share
2022	0	552	0	0	0	0	552	511	41
Fund Totals:	\$0	\$552	\$0	\$0	\$0	\$0	\$552	\$511	\$41

#### Franklin Boulevard and Karcher Road, Intersection Improvements, Nampa

Inflated Regionally Significant: **TIP Achievement:** 

Kev#: 22102 Safety

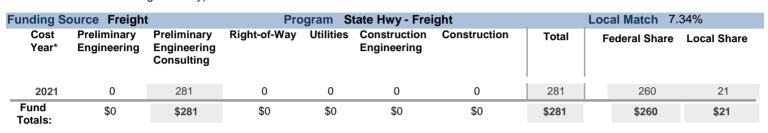
Requesting Agency: City of Nampa

Project Year: 2022

**Total Previous Allocations: \$150 Total Programmed Budget: \$3.555** Total Cost (Prev. + Prog.): \$3,705

#### **Project Description**

Construct a dual-lane, offset roundabout at Franklin Boulevard and Karcher Road in the City of Nampa. The project includes right-of-way. curb, gutter, sidewalk, lighting, pedestrian ramps, and lane widening. The design includes a roundabout with one entering lane eastbound and westbound, and two entering lanes northbound and southbound. The offset center of the roundabout is approximately 55 feet west and 10 feet north of the existing intersection. A power pole will be relocated on the northeast corner at project expense (power pole is in a private easement outside of the right-of-way).



Fundi	ing Sc	ource STBG-	U	Pro	gram St	tate Hwy - Safe	ety & Capacity (	Capacity)	Local Match 7.34%		
_	ost ear*	Preliminary Engineering	Preliminary Engineering Consulting	Right-of-Way	Utilities	Construction Engineering	Construction	Total	Federal Share	Local Share	
2	2022	49	100	270	0	560	2,295	3,274	3,034	240	
Fun Tota		\$49	\$100	\$270	\$0	\$560	\$2,295	\$3,274	\$3,034	\$240	

# Franklin Boulevard, Freight Improvements near 3rd Avenue North, Nampa

Safety

Inflated Regionally Significant: **TIP Achievement:** Key#: 22103

Requesting Agency: City of Nampa

Project Year: 2022

**Total Previous Allocations: \$500 Total Programmed Budget: \$8,688** Total Cost (Prev. + Prog.): \$9,188

#### **Project Description**

Install a new signalized intersection approximately ¼ mile south of the existing Franklin Boulevard and Industrial Road intersection in the City of Nampa. Work will include improvements to existing intersections at Franklin Boulevard and Industrial Road, building a new local street east of Franklin Boulevard with a new structure at the Phyllis Canal crossing, and a relocated at-grade rail crossing. A new local street west of Franklin Boulevard will also be built, requiring a new structure at the Mason Creek crossing, and improvements to 5th Avenue North. Franklin Boulevard and 3rd Avenue North will be closed off with cul-de-sacs. Access improvements along Franklin Boulevard (near Jacksons store) will be addressed to reduce conflict points.

<b>Funding So</b>	ource Freigh	t	Pro	gram S	tate Hwy - Frei	ght	Local Match 7.34%			
Cost Year*	Preliminary Engineering	Preliminary Engineering Consulting	Right-of-Way	Utilities	Construction Engineering	Construction	Total	Federal Share	Local Share	
2021	0	-281	0	0	0	0	-281	-260	-21	
2022	59	900	0	0	0	0	959	889	70	
2023	0	0	0	0	810	7,200	8,010	7,422	588	
Fund Totals:	\$59	\$619	\$0	\$0	\$810	\$7,200	\$8,688	\$8,050	\$638	



#### Greenhurst Road, Sunnybrook Drive to Canyon Street, Nampa

Regionally Significant: Inflated Inflated IIP Achievement:

Key #: 21999 Safetv

Requesting Agency: City of Nampa

Project Year: 2021

Total Previous Allocations: \$142
Total Programmed Budget: \$1,053
Total Cost (Prev. + Prog.): \$1,195



#### **Project Description**

Provide safety improvements on Greenhurst Road from Sunnybrook Road to Canyon Street in the City of Nampa. The project will install a traffic control signal with pedestrian crossing facilities, a pedestrian-activated flashing beacon crossing light, street lighting, and a raised median to reduce or eliminate fatal and serious injury accidents for roadway users.

Funding So	ource HSIP (I	Local)	Pro	gram H	wy Safety - Lo	Program Hwy Safety - Local					
Cost Year*	Preliminary Engineering	Preliminary Engineering Consulting	Right-of-Way	Utilities	Construction Engineering	Construction	Total	Federal Share	Local Share		
2021	7	-5	0	0	187	864	1,053	976	77		
Fund Totals:	\$7	(\$5)	\$0	\$0	\$187	\$864	\$1,053	\$976	\$77		

# Highway 30, Sand Hollow Road to SH-44, Canyon County

Regionally Significant: Inflated IIP Achievement:

Key #: 19951

Requesting Agency: Canyon Highway District

Project Year: PD

Total Previous Allocations: \$324 Total Programmed Budget: \$2,858 Total Cost (Prev. + Prog.): \$3,182

#### **Project Description**

Rehabilitate Old Highway 30 from State Highway 44 to Galloway Road, and Goodson Road to south of Sand Hollow Road. Work also includes improvements to the intersections at Farmway Road and Goodson Road.

<b>Funding So</b>	ource STBG-	R	Pro	gram L	ocal Hwy - Rur	al	Local Match 7.34%			
Cost Year*	Preliminary Engineering	Preliminary Engineering Consulting	Right-of-Way	Utilities	Construction Engineering	Construction	Total	Federal Share	Local Share	
2021	15	0	0	0	0	0	15	14	1	
PD	0	0	0	0	496	2,267	2,763	2,560	203	
Fund Totals:	\$15	\$0	\$0	\$0	\$496	\$2,267	\$2,778	\$2,574	\$204	
		_	_							

Funding S	ource STBG-	R	Pro	gram L	ocal Hwy – CR	RSAA 2021	Local Match 7.34%			
Cost Year*	Preliminary Engineering	Preliminary Engineering Consulting	Right-of-Way	Utilities	Construction Engineering	Construction	Total	Federal Share	Local Share	
2021	0	0	80	0	0	0	80	74	6	
Fund Totals:	\$0	\$0	\$80	\$0	\$0	\$0	\$80	\$74	\$6	

# Holly Street/Northwest Nazarene University Roadway Reconfiguration, Nampa

Regionally Significant: Inflated Inflated TIP Achievement:

Key #: 22132

Requesting Agency: City of Nampa

Project Year: PD

Total Previous Allocations: \$101 Total Programmed Budget: \$360 Total Cost (Prev. + Prog.): \$461



Reconfigure the four-lane Holly Street roadway section (Roosevelt Avenue to Colorado Avenue) to a three-lane section and add bicycle lanes to improve vehicle, bicycle, and pedestrian transportation safety issues along the Holly Street corridor adjacent to Northwest Nazarene University (NNU) in the City of Nampa. The project will also extend bicycle lanes from Roosevelt Avenue to Hawaii Avenue to the south, connecting existing bicycle lane facilities to the area.

Funding So	ource STBG-	U	Pro	gram L	ocal Hwy - Urb	an	Local Match 7.34%			
Cost Year*	Preliminary Engineering	Preliminary Engineering Consulting	Right-of-Way	Utilities	Construction Engineering	Construction	Total	Federal Share	Local Share	
2021	20	0	0	0	0	0	20	19	1	
PD	0	0	0	0	54	286	340	315	25	
Fund Totals:	\$20	\$0	\$0	\$0	\$54	\$286	\$360	\$334	\$26	

# Homedale Road, Curve Improvements, Canyon Highway District

Regionally Significant: Inflated TIP Achievement:

**Key #: 22878** Safety

Requesting Agency: Canyon Highway District

Project Year: 2024

Total Previous Allocations: \$0 Total Programmed Budget: \$999 Total Cost (Prev. + Prog.): \$999

#### **Project Description**

Widen the Deer Flat North Canal bridge and shoulders on Homedale Road near the intersection of Malt Road in Canyon County. Project includes installation of white thermoplastic rumble strips and flattening of the curve slopes to provide drivers visual guidance with an alert of lane departure and an improved recovery area for reduction in overturning potential.

<b>Funding So</b>	ource HSIP (I	Local)	Pro	gram H	wy Safety - Lo	cal	Local Match 7.34%			
Cost Year*	Preliminary Engineering	Preliminary Engineering Consulting	Right-of-Way	Utilities	Construction Engineering	Construction	Total	Federal Share	Local Share	
2021	34	98	0	0	0	0	132	122	10	
2023	0	0	21	0	0	0	21	19	2	
2024	0	0	0	0	197	649	846	784	62	
Fund Totals:	\$34	\$98	\$21	\$0	\$197	\$649	\$999	\$926	\$73	



#### I-184, Orchard Street Underpass Repair, Boise

Regionally Significant: Inflated Inflated IIP Achievement:

Key #: ORN23457
Requesting Agency: ITD
Project Year: 2022

Total Previous Allocations: \$0
Total Programmed Budget: \$100
Total Cost (Prev. + Prog.): \$100

**Project Description** 

Heavy equipment on a trailer was not properly lowered and hit the girders causing damage that now requires repair.

, , ,		•	. ,		J	0 0	•	•	
<b>Funding So</b>	urce NHPP		Pro	gram S	tate Hwy - Brid	lge Restoration		Local Match 10	0.00%
Cost Year*	Preliminary Engineering	Preliminary Engineering Consulting	Right-of-Way	Utilities	Construction Engineering	Construction	Total	Federal Share	Local Share
2022	20	0	0	0	5	75	100	0	100
Fund Totals:	\$20	\$0	\$0	\$0	\$5	\$75	\$100	\$0	\$100

# I-84 and SH-44 Interchange Replacement, Canyon County

Regionally Significant: Inflated Inflated Inflated Asset Management

Key #: 23188

Asset Management

Requesting Agency: ITD Project Year: 2028

Total Previous Allocations: \$0 Total Programmed Budget: \$16,225 Total Cost (Prev. + Prog.): \$16,225

**Project Description** 

Replace the bridge at Interstate 84 and State Highway 44 (Exit 25 to the City of Middleton) in Canyon County. The current bridge was originally built in 1964 and has reached the end of its design life. The bridge will be replaced at current design standards.

<b>Funding So</b>	ource NHPP		Pro	gram S	tate Hwy - Brid	Ige Restoration	Local Match 7.34%			
Cost Year*	Preliminary Engineering	Preliminary Engineering Consulting	Right-of-Way	Utilities	Construction Engineering	Construction	Total	Federal Share	Local Share	
2022	200	25	0	0	0	0	225	208	17	
2023	200	800	0	0	0	0	1,000	927	73	
2028	0	0	0	0	1,000	14,000	15,000	13,899	1,101	
Fund Totals:	\$400	\$825	\$0	\$0	\$1,000	\$14,000	\$16,225	\$15,034	\$1,191	



SH-44

Exit 25

#### I-84. Black's Creek Rest Area Well Replacement, Boise

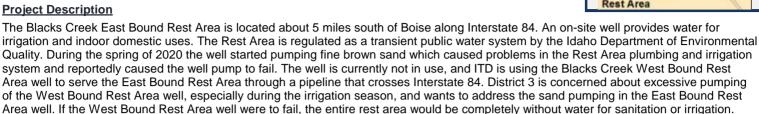
Inflated Regionally Significant: **TIP Achievement:** 

Key #: 23106

Requesting Agency: ITD Project Year: 2021

**Total Previous Allocations: \$0** Total Programmed Budget: \$500 Total Cost (Prev. + Prog.): \$500

#### **Project Description**



Funding S	ource IT Boar	rd Unallocate	gram S	tate Unallocate	ed	Local Match 100.00%			
Cost Year*	Preliminary Engineering	Preliminary Engineering Consulting	Right-of-Way	Utilities	Construction Engineering	Construction	Total	Federal Share	Local Share
2021	0	0	0	0	0	500	500	0	500
Fund Totals:	\$0	\$0	\$0	\$0	\$0	\$500	\$500	\$0	\$500

After exploring all well rehabilitation and replacement options, the recommended option is drilling a new well.

Bridge

#### I-84, Bridge Repairs, District 3 – FY2021

Regionally Significant: ✓ Inflated **TIP Achievement:** 

Kev#: 20251 Requesting Agency: ITD Project Year: 2021

**Total Previous Allocations: \$115 Total Programmed Budget: \$1,137** Total Cost (Prev. + Prog.): \$1,252

#### **Project Description**

Provide bridge deck preservation and preventative maintenance to the bridges, approaches, and guardrails on bridges on Interstate 84 in the City of Nampa at the following locations: Franklin Boulevard Interchange, Phyllis Canal, Union Pacific Railroad, and 11th Avenue.

<b>Funding So</b>	ource STBG-	State	Pro	gram S	tate Hwy - Brid	ge Preservation	Local Match 7.34%			
Cost Year*	Preliminary Engineering	Preliminary Engineering Consulting	Right-of-Way	Utilities	Construction Engineering	Construction	Total	Federal Share	Local Share	
2021	-58	0	0	0	195	1,000	1,137	1,054	83	
Fund Totals:	(\$58)	\$0	\$0	\$0	\$195	\$1,000	\$1,137	\$1,054	\$83	



#### I-84, Bridge Repairs, District 3 – FY2022

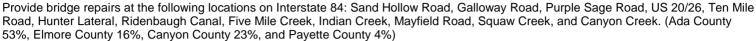
✓ Inflated Regionally Significant: **TIP Achievement:** 

Key #: 20405 Bridge

Requesting Agency: ITD Project Year: 2022

**Total Previous Allocations: \$69** Total Programmed Budget: \$1,704 Total Cost (Prev. + Prog.): \$1,773

#### **Project Description**



Funding S	ource STBG-	State	Pro	gram S	tate Hwy - Brid	ge Preservation	Local Match 7.34%			
Cost Year*	Preliminary Engineering	Preliminary Engineering Consulting	Right-of-Way	Utilities	Construction Engineering	Construction	Total	Federal Share	Local Share	
2022	0	0	0	0	112	1,592	1,704	1,579	125	
Fund Totals:	\$0	\$0	\$0	\$0	\$112	\$1,592	\$1,704	\$1,579	\$125	

#### I-84, Broadway Avenue to Eisenman Road, Seal Coat, Boise

Regionally Significant: ✓ Inflated **TIP Achievement:** 

Key #: 20738 Requesting Agency: ITD Project Year: 2021

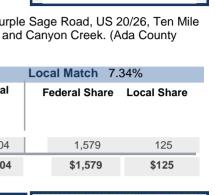
**Total Previous Allocations: \$64** Total Programmed Budget: \$2,712 Total Cost (Prev. + Prog.): \$2,776

#### **Project Description**

Seal coat the pavement surface on Interstate 84 between Broadway Avenue and Eisenman Road in the City of Boise to improve ride quality and extend the life of the pavement.

Pavement

<b>Funding So</b>	ource IM		Pro	gram S	tate Hwy - Pav	ement Preserva	tion	Local Match 7.73%		
Cost Year*	Preliminary Engineering	Preliminary Engineering Consulting	Right-of-Way	Utilities	Construction Engineering	Construction	Total	Federal Share	Local Share	
2021	4	0	0	0	154	2,554	2,712	2,502	210	
Fund Totals:	\$4	\$0	\$0	\$0	\$154	\$2,554	\$2,712	\$2,502	\$210	



# I-84, Centennial Interchange to Franklin Interchange, Caldwell

Regionally Significant: Inflated Inflated IIP Achievement:

Key #: 23437

Requesting Agency: ITD

**Project Year:** 

Total Previous Allocations: \$0
Total Programmed Budget: \$11,100
Total Cost (Prev. + Prog.): \$11,100

#### **Project Description**

Environmental study, design, and right-of-way on Interstate 84 between the Centennial Way Interchange and the Franklin Road Interchange in the City of Caldwell. Design includes an additional lane in each director and select auximillary lanes, widening the 10th Avenue Interchange and ramp improvements, and draining improvements. Construction is currently unfunded.

Funding S	ource TECM		Pro	gram S	tate Hwy - Safe	ety & Capacity (C	apacity)	Local Match 100.00%		
Cost Year*	Preliminary Engineering	Preliminary Engineering Consulting	Right-of-Way	Utilities	Construction Engineering	Construction	Total	Federal Share	Local Share	
2022	1,000	8,000	0	0	0	0	9,000	0	9,000	
2023	0	0	2,100	0	0	0	2,100	0	2,100	
Fund Totals:	\$1,000	\$8,000	\$2,100	\$0	\$0	\$0	\$11,100	\$0	\$11,100	

# I-84, Cole Road and Overland Road Interchange, Lighting Improvements, Boise

Regionally Significant: Inflated <u>TIP Achievement:</u>

**Key #: 22746** Safety

Requesting Agency: ITD Project Year: 2023

Total Previous Allocations: \$0 Total Programmed Budget: \$255 Total Cost (Prev. + Prog.): \$255

**Project Description** 

Upgrade the existing lighting infrastructure at the Cole Road & Overland Road Interchange (Interstate 84, Exit 50B) in the City of Boise.

Funding So	ource State		Pro	gram S	tate Highway -	Safety	Local Match 100.00%			
Cost Year*	Preliminary Engineering	Preliminary Engineering Consulting	Right-of-Way	Utilities	Construction Engineering	Construction	Total	Federal Share	Local Share	
2022	10	0	0	0	0	0	10	0	10	
2023	0	0	0	0	11	234	245	0	245	
Fund Totals:	\$10	\$0	\$0	\$0	\$11	\$234	\$255	\$0	\$255	



Idwell

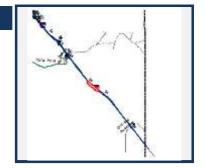
#### I-84, East Boise Port of Entry Ramps, Ada County

Inflated Regionally Significant: **TIP Achievement:** 

Key #: 22237 Pavement

Requesting Agency: ITD Project Year: 2021

**Total Previous Allocations: \$60** Total Programmed Budget: \$486 Total Cost (Prev. + Prog.): \$546



#### **Project Description**

Restore the payement surface at the East Boise Port of Entry (weigh station) ramps to extend the lifespan of the payement. The project is located on the Interstate 84 on and off ramps near milepost 66.

Funding S	ource State		Pro	gram S	tate Hwy - Pav	ement Preserva	tion	Local Match 10	0.00%
Cost Year*	Preliminary Engineering	Preliminary Engineering Consulting	Right-of-Way	Utilities	Construction Engineering	Construction	Total	Federal Share	Local Share
2021	0	0	0	0	100	386	486	0	486
Fund Totals:	\$0	\$0	\$0	\$0	\$100	\$386	\$486	\$0	\$486

# I-84, Eisenman Interchange to Mt. Home Interchange, Ada and Elmore

Regionally Significant: ✓ Inflated **TIP Achievement:** 

Key #: 20203

Requesting Agency: ITD Project Year: 2020

**Total Previous Allocations: \$1,832 Total Programmed Budget: \$191** Total Cost (Prev. + Prog.): \$2,023

#### **Project Description**

Seal coat the pavement surface on Interstate 84 between the Eisenman Interchange (milepost 60) in Ada County to the Mountain Home Interchange (milepost 90) in Elmore County to improve ride quality and extend the life of the pavement. (55% Ada County and 45% Elmore County)

<b>Funding S</b>	ource HB132	and HB312	Pro	gram S	tion	Local Match 100.00%			
Cost Year*	Preliminary Engineering	Preliminary Engineering Consulting	Right-of-Way	Utilities	Construction Engineering	Construction	Total	Federal Share	Local Share
2021	0	0	0	0	0	191	191	0	191
Fund Totals:	\$0	\$0	\$0	\$0	\$0	\$191	\$191	\$0	\$191

# I-84, Franklin Boulevard to Northside Boulevard, Nampa

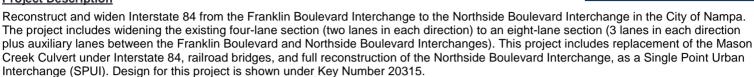
Regionally Significant: Inflated Inflated IIP Achievement:

Key #: 20798

Requesting Agency: ITD Project Year: 2020

Total Previous Allocations: \$76,913 Total Programmed Budget: (\$2,385) Total Cost (Prev. + Prog.): \$74,528

#### **Project Description**



Funding S	ource Restor	ation	Pro	gram S	tate Hwy - Stra	tegic Initiatives	Local Match 100.00%			
Cost Year*	Preliminary Engineering	Preliminary Engineering Consulting	Right-of-Way	Utilities	Construction Engineering	Construction	Total	Federal Share	Local Share	
2021	0	0	0	0	-414	0	-414	0	-414	
Fund Totals:	\$0	\$0	\$0	\$0	(\$414)	\$0	(\$414)	\$0	(\$414)	

Funding S	ource TECM		Pro	gram S	tate Hwy - Stra	tegic Initiatives	Local Match 100.00%			
Cost Year*	Preliminary Engineering	Preliminary Engineering Consulting	Right-of-Way	Utilities	Construction Engineering	Construction	Total	Federal Share	Local Share	
2021	0	0	0	0	-540	0	-540	0	-540	
Fund Totals:	\$0	\$0	\$0	\$0	(\$540)	\$0	(\$540)	\$0	(\$540)	

Funding S	ource INFRA		Pro	gram H	wy - Misc. Fed	eral	Local Match 60.00%			
Cost Year*	Preliminary Engineering	Preliminary Engineering Consulting	Right-of-Way	Utilities	Construction Engineering	Construction	Total	Federal Share	Local Share	
2021	0	0	0	0	-1,431	0	-1,431	-572	-859	
Fund Totals:	\$0	\$0	\$0	\$0	(\$1,431)	\$0	(\$1,431)	(\$572)	(\$859)	

#### I-84, Franklin Interchange to Karcher Interchange, Canyon County

Regionally Significant: ✓ Inflated <u>TIP Achievement:</u>
Key #: 22196 Freight Movement

Requesting Agency: ITD
Project Year: 2020-2021
Total Previous Allocations: \$10,200
Total Programmed Budget: \$672



#### **Project Description**

Total Cost (Prev. + Prog.): \$10,872

Design work on Interstate 84 from the Franklin Interchange in the City of Caldwell to the Karcher Interchange in the City of Nampa in Canyon County. Construction was split into KN 23079, 23080, and 23081.

<b>Funding So</b>	ource State		Pro	gram H	wy GARVEE - :	Authoriz	Local Match 100.00%		
Cost Year*	Preliminary Engineering	Preliminary Engineering Consulting	Right-of-Way	Utilities	Construction Engineering	Construction	Total	Federal Share	Local Share
2021	-378	0	1,000	50	0	0	672	0	672
Fund Totals:	(\$378)	\$0	\$1,000	\$50	\$0	\$0	\$672	\$0	\$672

# I-84, Franklin Interchange to Karcher Interchange, Temporary Widening, Canyon

✓ Inflated Regionally Significant: 🗹

Key #: 23079

Requesting Agency: ITD Project Year: 2021

**Total Previous Allocations: \$0** Total Programmed Budget: \$11.824

Total Cost (Prev. + Prog.): \$11,824

**TIP Achievement:** 

Safety

**NHS-LOTTR** 

Freight Movement



**Project Description** 

Reconstruct and widen eastbound and westbound shoulders on Interstate 84 from the Franklin Road Interchange to the Karcher Road Interchange to provide sufficient pavement sections to temporarily shift traffic during the Interstate 84 reconstruction projects between the City of Caldwell and the City of Nampa in Canyon County. Design was programmed under Key Number 22196.

Funding So	ource State		Pro	gram H	wy GARVEE - I	Future Authoriz	ation	Local Match 10	0.00%
Cost Year*	Preliminary Engineering	Preliminary Engineering Consulting	Right-of-Way	Utilities	Construction Engineering	Construction	Total	Federal Share	Local Share
2021	0	0	0	0	1,500	7,324	8,824	0	8,824
Fund Totals:	\$0	\$0	\$0	\$0	\$1,500	\$7,324	\$8,824	\$0	\$8,824
<b>Funding So</b>	ource TECM		Pro	gram St		Local Match 10	0.00%		
Cost Year*	Preliminary Engineering	Preliminary Engineering Consulting	Right-of-Way	Utilities	Construction Engineering	Construction	Total	Federal Share	Local Share
2021	0	0	0	0	100	2,900	3,000	0	3,000
Fund Totals:	\$0	\$0	\$0	\$0	\$100	\$2,900	\$3,000	\$0	\$3,000

#### I-84, Franklin Interchange to Karcher Interchange, Widen Eastbound, Nampa

Regionally Significant: <a href="#">Inflated</a> <a href="#">TIP Achievement:</a>

Key #: 23081 Pavement
Requesting Agency: ITD Safety

Project Year: 2021
Total Previous Allocations: \$0

Total Programmed Budget: \$46.519

Freight Movement

Total Cost (Prev. + Prog.): \$46,519

**Project Description** 

Narther Interchange Nampa

Reconstruct and widen the eastbound lanes of Interstate 84 from the Franklin Interchange to the Karcher/Midland Road Interchange between the City of Caldwell and the City of Nampa in Canyon County. The project includes widening the existing four-lane section (two-lanes each direction) to a six-lane section (three-lanes each direction). This project includes replacement of the Notus Canal bridge structure just west of Ustick Road. Design was programmed under Key Number 22196.

Funding S	ource State		Pro	gram H	wy GARVEE - :	Authoriz	Local Match 100.00%		
Cost Year*	Preliminary Engineering	Preliminary Engineering Consulting	Right-of-Way	Utilities	Construction Engineering	Construction	Total	Federal Share	Local Share
2021	0	0	0	0	4,896	39,833	44,729	0	44,729
Fund Totals:	\$0	\$0	\$0	\$0	\$4,896	\$39,833	\$44,729	\$0	\$44,729
Funding S	ource TECM		Pro	gram S	tate Hwy - Safe	ety & Capacity (0	Capacity)	Local Match 10	0.00%
Cost Year*	Preliminary Engineering	Preliminary Engineering Consulting	Right-of-Way	Utilities	Construction Engineering	Construction	Total	Federal Share	Local Share

Year*	Engineering	Engineering Consulting			Engineering			1 000101 011010	
2021	0	0	0	0	236	1,084	1,320	0	1,320
2022	0	0	0	0	0	470	470	0	470
Fund Totals:	\$0	\$0	\$0	\$0	\$236	\$1,554	\$1,790	\$0	\$1,790

# I-84, Franklin Interchange to Karcher Interchange, Widen Westbound, Nampa

Regionally Significant: <a href="#">Inflated</a> <a href="#">TIP Achievement:</a>

Key #: 23080 Pavement
Requesting Agency: ITD Safety
Project Year: 2021
NHS-LOTTR

Total Previous Allocations: \$0

Total Programmed Budget: \$76,801

Freight Movement

Total Cost (Prev. + Prog.): \$76,801

Project Description



Reconstruct and widen the westbound lanes on Interstate 84 from the Franklin Road Interchange to Karcher/Franklin Road Interchange between the City of Caldwell and the City of Nampa in Canyon County. The project includes widening the existing four-lane section (two-lanes each direction) to a six-lane section (three-lanes each direction). This project includes replacement of the Notus Canal bridge structure just west of Linden Road Overpass, as well as the Linden Road overpass. Design was programmed under Key Number 22196.

Funding S	ource State		Pro	gram H	Local Match 10	ocal Match 100.00%			
Cost Year*	Preliminary Engineering	Preliminary Engineering Consulting	Right-of-Way	Utilities	Construction Engineering	Construction	Total	Federal Share	Local Share
2021	0	0	0	0	6,297	70,504	76,801	0	76,801
Fund Totals:	\$0	\$0	\$0	\$0	\$6,297	\$70,504	\$76,801	\$0	\$76,801

#### I-84, Galloway Road Underpass Repair, Caldwell

Regionally Significant: Inflated TIP Achievement:

Key #: 23270

Requesting Agency: ITD Project Year: 2021

Total Previous Allocations: \$0
Total Programmed Budget: \$500
Total Cost (Prev. + Prog.): \$500

**Project Description** 

The underpass was struck by a truck carrying equipment above the restricted bridge height creating weight limits on the bridge until repaired.

Funding So	Funding Source IT Board Unallocated Funds Program State Unallocated Local Match 100.00%											
Cost Year*	Preliminary Engineering	Preliminary Engineering Consulting	Right-of-Way	Utilities	Construction Engineering	Construction	Total	Federal Share	Local Share			
2021	20	0	0	0	25	455	500	0	500			
Fund Totals:	\$20	\$0	\$0	\$0	\$25	\$455	\$500	\$0	\$500			

# I-84, Garrity Interchange to Ten Mile Interchange, Canyon and Ada Counties

Regionally Significant: Inflated IIP Achievement:

Requesting Agency: ITD

Project Year: 2025

Key #: 20212

Total Previous Allocations: \$90 Total Programmed Budget: \$4,559 Total Cost (Prev. + Prog.): \$4,649

**Project Description** 

Resurface the pavement on Interstate 84 between the Garrity Interchange in the City of Nampa and the Ten Mile Interchange in the City of Meridian. This is a routine procedure to maintain the existing pavement.

Pavement

Funding S	ource IM		Pro	Local Match 7.3	al Match 7.73%				
Cost Year*	Preliminary Engineering	Preliminary Engineering Consulting	Right-of-Way	Utilities	Construction Engineering	Construction	Total	Federal Share	Local Share
2025	0	0	0	0	234	4,325	4,559	4,207	352
Fund Totals:	\$0	\$0	\$0	\$0	\$234	\$4,325	\$4,559	\$4,207	\$352



1-84

Galloway Road

# I-84, Karcher Interchange to Franklin Boulevard Corridor, Nampa (Design)

Regionally Significant: ✓ Inflated **TIP Achievement:** 

Key #: 20315

Requesting Agency: ITD Project Year: 2019

**Total Previous Allocations: \$15,481 Total Programmed Budget: (\$1,972)** Total Cost (Prev. + Prog.): \$13,509

Totals:

Project Des	roject Description												
Expand Interstate 84 to three lanes in each direction between Karcher Interchange (Midland Boulevard) and Franklin Boulevard in the City of Nampa. Construction projects will be split out once the phasing is determined.													
Funding So	Funding Source Restoration Program State Hwy - Strategic Initiatives Local Match 100.00%												
Cost Preliminary Preliminary Right-of-Way Utilities Construction Construction Total Year* Engineering Engineering Consulting													
2021	<b>2021</b> 2 -484 -185 0 0 0 -667 0 -667												
Fund	Fund \$2 (\$484) (\$185) \$0 \$0 (\$667) \$0 (\$667)												

<b>Funding So</b>	ource TECM		Pro	gram S	tate Hwy - Safe	apacity)	Local Match 10	0.00%	
Cost Year*	Preliminary Engineering	Preliminary Engineering Consulting	Right-of-Way	Utilities	Construction Engineering	Construction	Total	Federal Share	Local Share
2021	-97	0	-29	-31	0	0	-157	0	-157
Fund Totals:	(\$97)	\$0	(\$29)	(\$31)	\$0	\$0	(\$157)	\$0	(\$157)

Funding So	ource INFRA		Pro	gram H	wy - Misc. Fed	eral	Local Match 60.00%			
Cost Year*	Preliminary Engineering	Preliminary Engineering Consulting	Right-of-Way	Utilities	Construction Engineering	Construction	Total	Federal Share	Local Share	
2021	-112	-768	-321	53	0	0	-1,148	-459	-689	
Fund Totals:	(\$112)	(\$768)	(\$321)	\$53	\$0	\$0	(\$1,148)	(\$459)	(\$689)	

# I-84, Karcher Overpass, Nampa

Regionally Significant: Inflated TIP Achievement:

Key #: 20797

Requesting Agency: ITD Project Year: 2019

Total Previous Allocations: \$5,034
Total Programmed Budget: (\$398)
Total Cost (Prev. + Prog.): \$4,636



#### **Project Description**

Demolish and reconstruct the Karcher Road Overpass at I-84 in the City of Nampa. The existing five-span bridge will be replaced with a two-span bridge to allow widening of I-84. The new bridge will have two travel lanes with a shoulder on the southeast side and a bike lane and sidewalk on the northwest side. The project includes minor roadway reconstruction for the approaches on each side of the bridge. Design for this project is shown under Key Number 20315.

Funding S	ource TECM		Pro	gram S	tate Hwy - Safe	ety & Capacity (C	Capacity)	y) Local Match 100.00%		
Cost Year*	Preliminary Engineering	Preliminary Engineering Consulting	Right-of-Way	Utilities	Construction Engineering	Construction	Total	Federal Share	Local Share	
2021	0	0	0	0	-56	-103	-159	0	-159	
Fund Totals:	\$0	\$0	\$0	\$0	(\$56)	(\$103)	(\$159)	\$0	(\$159)	
Funding S	ource INFRA		Program Hwy - Misc. Federal					Local Match 60	.00%	
Cost Year*	Preliminary Engineering	Preliminary Engineering Consulting	Right-of-Way	Utilities	Construction Engineering	Construction	Total	Federal Share	Local Share	
2021	0	0	0	0	-84	-155	-239	-96	-143	

(\$84)

(\$155)

(\$239)

# I-84, Karcher Road Interchange in the City of Nampa to the City of Caldwell

\$0

\$0

Regionally Significant: <a href="#">Inflated</a> <a href="#">TIP Achievement:</a>

\$0

Key #: 20351

Fund

Totals:

Requesting Agency: ITD Project Year: 2019

Total Previous Allocations: \$3,970 Total Programmed Budget: \$9 Total Cost (Prev. + Prog.): \$3,979

\$0

# dwell Caldwell Karcher Road

(\$143)

(\$96)

#### **Project Description**

Environmental study, design, and right-of-way on Interstate 84 between the Karcher Road Interchange from Karcher Road in the City of Nampa to the City of Caldwell. Actual termini and improvements will be determined through the environmental process. Construction projects will be split out once the phasing is determined.

<b>Funding S</b>	ource State		Pro	gram S	tate Hwy - Res	toration	Local Match 100.00%			
Cost Year*	Preliminary Engineering	Preliminary Engineering Consulting	Right-of-Way	Utilities	Construction Engineering	Construction	Total	Federal Share	Local Share	
2021	0	11	0	0	0	0	11	0	11	
2022	0	-2	0	0	0	0	-2	0	-2	
Fund Totals:	\$0	\$9	\$0	\$0	\$0	\$0	\$9	\$0	\$9	

#### I-84, Karcher Road Interchange to Northside Boulevard, Nampa

Regionally Significant: Inflated IIP Achievement:

Key #: 20799

Requesting Agency: ITD Project Year: 2021

Total Previous Allocations: \$29,192 Total Programmed Budget: (\$642) Total Cost (Prev. + Prog.): \$28,550



#### **Project Description**

Reconstruct and widen- I8 4from Northside Boulevard Interchange to the Karcher Road Interchange (Midland Boulevard) in the City of Nampa. The project includes widening the existing four-lane section (two lanes each direction) to an eight-lane section (three lanes each direction plus auxiliary lanes between Northside Boulevard and the Karcher Road Interchanges). Design for this project is shown under Key Number 20315.

runding 5	ource TECM		Pro	gram S	Local Match 100.00%				
Cost Year*	Preliminary Engineering	Preliminary Engineering Consulting	Right-of-Way	Utilities	Construction Engineering	Construction	Total	Federal Share	Local Share
2021	0	0	0	0	-259	11	-248	0	-248
Fund Totals:	\$0	\$0	\$0	\$0	(\$259)	\$11	(\$248)	\$0	(\$248)
<b>Funding S</b>	ource INFRA		Pro	gram H	Local Match 60.00%				
Cost Year*	Preliminary Engineering	Preliminary Engineering Consulting	Right-of-Way	Utilities	Construction Engineering	Construction	Total	Federal Share	Local Share
	•	Engineering	Right-of-Way	<b>Utilities</b> 0		Construction -5	Total	Federal Share	Local Share

# I-84, Karcher Road Interchange, Nampa

Regionally Significant: Inflated TIP Achievement:

Key #: 23336
Requesting Agency: ITD

Project Year: 2023

Total Previous Allocations: \$0 Total Programmed Budget: \$4,350 Total Cost (Prev. + Prog.): \$4,350

**Project Description** 

SH-65 (Karpher Rood)

Numpri

Preliminary engineering and right-of-way acquisition to widen the Karcher Interchange on Interstate 84 in the City of Nampa. Work includes adding a free running right turn lane on the westbound to southbound off-ramp and continue the additional lane across the Interstate 84 and Union Pacific Railroad/Indian Creek structures The third westbound lane on State Highway 55 to be terminated prior to Middleton Road. Construction is currently unfunded.

Transit Asset Management

Funding Source TECM			Pro	gram S	Local Match 100.00%				
Cost Year*	Preliminary Engineering	Preliminary Engineering Consulting	Right-of-Way	Utilities	Construction Engineering	Construction	Total	Federal Share	Local Share
2022	250	2,000	0	0	0	0	2,250	0	2,250
2023	0	1,000	1,100	0	0	0	2,100	0	2,100
Fund Totals:	\$250	\$3,000	\$1,100	\$0	\$0	\$0	\$4,350	\$0	\$4,350

# I-84, Middleton Road and Ustick Road Overpasses, Canyon County (Design)

Regionally Significant: Inflated IIP Achievement:

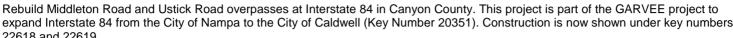
Key #: 22154

Requesting Agency: City of Caldwell

Project Year: 2020 ITD

Total Previous Allocations: \$5,804 Total Programmed Budget: (\$1,322) Total Cost (Prev. + Prog.): \$4,482

# Project Description



expand Inte 22618 and		the City of Na	mpa to the City	of Caldw	ell (Key Numbe	er 20351). Constru	uction is no	w shown under ke	y numbers		
Funding So	ource State		Pro	gram St	tate Hwy - Res	toration		Local Match 100.00%			
Cost Year*	Preliminary Engineering	Preliminary Engineering Consulting	Right-of-Way	Utilities	Construction Engineering	Construction	Total	Federal Share	Local Share		
2021	0	274	0	0	0	0	274	0	274		
Fund Totals:	\$0	\$274	\$0	\$0	\$0	\$0	\$274	\$0	\$274		
Funding Source TECM Program State Hwy - Safety & Capacity (Capacity							apacity)	Local Match 10	0.00%		
Cost Year*	Preliminary Engineering	Preliminary Engineering Consulting	Right-of-Way	Utilities	Construction Engineering	Construction	Total	Federal Share	Local Share		
2021	1	0	-348	34	0	0	-313	0	-313		
Fund Totals:	\$1	\$0	(\$348)	\$34	\$0	\$0	(\$313)	\$0	(\$313)		
Funding So	ource INFRA		Pro	gram H	wy - Misc. Fed	eral		Local Match 60.00%			
Cost Year*	Preliminary Engineering	Preliminary Engineering Consulting	Right-of-Way	Utilities	Construction Engineering	Construction	Total	Federal Share	Local Share		
2021	-28	-61	-872	-48	0	0	-1,009	-404	-605		
Fund Totals:	(\$28)	(\$61)	(\$872)	(\$48)	\$0	\$0	(\$1,009)	(\$404)	(\$605)		
Funding So	ource Strateg	jic Initiatives	Pro	gram St	tate Hwy - Mob	oility		Local Match 10	0.00%		
Cost Year*	Preliminary Engineering	Preliminary Engineering Consulting	Right-of-Way	Utilities	Construction Engineering	Construction	Total	Federal Share	Local Share		
2021	-40	-1	-233	0	0	0	-274	0	-274		
Fund Totals:	(\$40)	(\$1)	(\$233)	\$0	\$0	\$0	(\$274)	\$0	(\$274)		

#### I-84, Middleton Road Overpass, Canyon County

Regionally Significant: <a href="#">Inflated</a> Inflated TIP Achievement:

Key #: 22618

Requesting Agency: ITD Project Year: 2020

Total Previous Allocations: \$7,747 Total Programmed Budget: (\$814) Total Cost (Prev. + Prog.): \$6,933

#### **Project Description**

Rebuild Middleton Road overpass at Interstate 84 in Canyon County. This project is part of the GARVEE project to expand Interstate 84 from the City of Nampa to the City of Caldwell (Key Number 20351). Design for this project is shown under Key Number 22154.

Funding S	ource TECM		Pro	gram S	tate Hwy - Safe	ety & Capacity (	Capacity)	Local Match 10	0.00%	
Cost Year*	Preliminary Engineering	Preliminary Engineering Consulting	Right-of-Way	Utilities	Construction Engineering	Construction	Total	Federal Share	Local Share	
2021	0	0	0	0	-87	-483	-570	0	-570	
Fund Totals:	\$0	\$0	\$0	\$0	(\$87)	(\$483)	(\$570)	\$0	(\$570)	
Funding S	ource INFRA		Pro	gram H	wy - Misc. Fed	eral		Local Match 60.00%		
Cost Year*	Preliminary Engineering	Preliminary Engineering Consulting	Right-of-Way	Utilities	Construction Engineering	Construction	Total	Federal Share	Local Share	
2021	0	0	0	0	-130	-114	-244	-98	-146	
Fund										

#### I-84, Robinson Road Underpass Repair, Nampa

Regionally Significant: Inflated TIP Achievement:

Key #: ORN23455

Requesting Agency: ITD Project Year: 2022

Total Previous Allocations: \$0
Total Programmed Budget: \$200
Total Cost (Prev. + Prog.): \$200

**Project Description** 

An excavator being towed on I 84 struck the Bridge on Oct 5, 2021. The accident damaged two girders. Shoulder restrictions will be implemented on Robinson Road and repairs will require a closure of the interstate.

Funding Source NHPP Program State Hwy - Bridge Restoration						Local Match 100.00%			
Cost Year*	Preliminary Engineering	Preliminary Engineering Consulting	Right-of-Way	Utilities	Construction Engineering	Construction	Total	Federal Share	Local Share
2022	20	0	0	0	30	150	200	0	200
Fund Totals:	\$20	\$0	\$0	\$0	\$30	\$150	\$200	\$0	\$200



Image

Coming

Soon

#### I-84, Sand Hollow Interchange to Farmers Sebree Canal, Seal Coat, Canyon

Regionally Significant: Inflated IIP Achievement:

Key #: 20060 Requesting Agency: ITD

Total Previous Allocations: \$26 Total Programmed Budget: \$1,821 Total Cost (Prev. + Prog.): \$1,847



**Project Description** 

Project Year: 2021

Seal coat the pavement surface on Interstate 84 from the Sand Hollow Interchange at the Canyon County border to Farmers Sebree Canal (near the Parma exit). The project will improve ride quality and extend the life of the pavement.

Pavement

<b>Funding S</b>	ource IM		Pro	gram S	tate Hwy - Pav	ement Preserva	tion	Local Match 7.73%		
Cost Year*	Preliminary Engineering	Preliminary Engineering Consulting	Right-of-Way	Utilities	Construction Engineering	Construction	Total	Federal Share	Local Share	
2021	0	0	0	0	156	1,665	1,821	1,680	141	
Fund Totals:	\$0	\$0	\$0	\$0	\$156	\$1,665	\$1,821	\$1,680	\$141	

#### I-84, SH-44, Westbound Ramp Improvements, Canyon County

Regionally Significant: <a href="#">Inflated</a> <a href="#">TIP Achievement:</a>

Key #: 23099

Requesting Agency: ITD Project Year: 2021

Total Previous Allocations: \$0 Total Programmed Budget: \$1,300 Total Cost (Prev. + Prog.): \$1,300

# SH-44

**Project Description** 

Widen the westbound Interstate 84 off-ramp at State Highway 44 (Exit 25), just west of the City of Caldwell, also known as the Middleton Exit, to reestablish uniform shoulder width, install a traffic signal and queue detection on the westbound off-ramp, and excavate the slope to improve sight distance.

<b>Funding S</b>	Funding Source State			gram S	Capacity)	Local Match 100.00%			
Cost Year*	Preliminary Engineering	Preliminary Engineering Consulting	Right-of-Way	Utilities	Construction Engineering	Construction	Total	Federal Share	Local Share
2021	0	0	0	0	0	1,300	1,300	0	1,300
Fund Totals:	\$0	\$0	\$0	\$0	\$0	\$1,300	\$1,300	\$0	\$1,300

# I-84, Temporary Paving Shoulder Widening, Karcher to Franklin, Nampa

Regionally Significant: Inflated Inflated IIP Achievement:

Key #: 20796

Requesting Agency: ITD Project Year: 2019

Total Previous Allocations: \$5,843 Total Programmed Budget: (\$157) Total Cost (Prev. + Prog.): \$5,686



#### **Project Description**

Reconstruct and widen the eastbound and westbound shoulders o Interstate 84 from the Karcher Road Interchange (Midland Boulevard) to the Franklin Boulevard Interchange in the City of Nampa to provide sufficient pavement to temporarily shift traffic during the Interstate 84 reconstruction projects. Design for this project is shown under Key Number 20315.

<b>Funding So</b>	ource TECM		Pro	gram St	ate Hwy - Safe	ety & Capacity (	Capacity)	Local Match 100.00%		
Cost Year*	Preliminary Engineering	Preliminary Engineering Consulting	Right-of-Way	Utilities	Construction Engineering	Construction	Total	Federal Share	Local Share	
2021	0	0	0	0	-42	-21	-63	0	-63	
Fund Totals:	\$0	\$0	\$0	\$0	(\$42)	(\$21)	(\$63)	\$0	(\$63)	
<b>Funding So</b>	ource INFRA		Pro	gram H	wy - Misc. Fed	eral		Local Match 60.00%		
Cost Year*	Preliminary Engineering	Preliminary Engineering Consulting	Right-of-Way	Utilities	Construction Engineering	Construction	Total	Federal Share	Local Share	
2021	0	0	0	0	-63	-31	-94	-38	-56	
Fund Totals:	\$0	\$0	\$0	\$0	(\$63)	(\$31)	(\$94)	(\$38)	(\$56)	

## I-84, Ustick Road Overpass, Canyon County

Regionally Significant: 🗹

✓ Inflated

**TIP Achievement:** 

Key #: 22619

Requesting Agency: City of Caldwell

Freight Movement

Project Year: 2020-2022

NHS-LOTTR

Total Previous Allocations: \$2,702 Total Programmed Budget: \$12,882 Total Cost (Prev. + Prog.): \$15,584 Bridge



#### **Project Description**

Rebuild Ustick Road overpass at Interstate 84 in Canyon County. The overpass will be widened to five lanes and include pedestrian facilities. This project is part of the GARVEE project to expand Interstate 84 from the City of Nampa to the City of Caldwell. (Key Number 20351). Design of this project is included in Key Number 22154.

Funding S	ource State		Pro	gram S	tate Hwy - Res	toration		Local Match 10	0.00%
Cost Year*	Preliminary Engineering	Preliminary Engineering Consulting	Right-of-Way	Utilities	Construction Engineering	Construction	Total	Federal Share	Local Share
2021	0	0	0	0	0	59	59	0	59
2022	0	0	0	0	0	2	2	0	2
Fund Totals:	\$0	\$0	\$0	\$0	\$0	\$61	\$61	\$0	\$61
Funding S	ource Local l	Participating	Pro	gram H	wy - Local Par	tnerships	٨	Local Match 10	0.00%
Cost Year*	Preliminary Engineering	Preliminary Engineering Consulting	Right-of-Way	Utilities	Construction Engineering	Construction	Total	Federal Share	Local Share
2021	0	0	0	0	0	3,507	3,507	0	3,507
Fund Totals:	\$0	\$0	\$0	\$0	\$0	\$3,507	\$3,507	\$0	\$3,507
Funding S	ource TECM		Pro	gram S	tate Hwy - Safe	ety & Capacity (0	Capacity)	Local Match 10	0.00%
Cost Year*	Preliminary Engineering	Preliminary Engineering Consulting	Right-of-Way	Utilities	Construction Engineering	Construction	Total	Federal Share	Local Share
2021	0	0	0	0	320	1,067	1,387	0	1,387
Fund Totals:	\$0	\$0	\$0	\$0	\$320	\$1,067	\$1,387	\$0	\$1,387
Funding S	ource INFRA		Pro	gram S	tate Hwy - Safe	ety & Capacity (0	Capacity)	Local Match 0.0	00%
Cost Year*	Preliminary Engineering	Preliminary Engineering Consulting	Right-of-Way	Utilities	Construction Engineering	Construction	Total	Federal Share	Local Share
2021	0	0	0	0	793	6,416	7,209	7,209	0
Fund Totals:	\$0	\$0	\$0	\$0	\$793	\$6,416	\$7,209	\$7,209	\$0
Funding S	ource Strateg	gic Initiatives	Pro	gram S	tate Hwy - Mok	oility		Local Match 10	0.00%
Cost Year*	Preliminary Engineering	Preliminary Engineering Consulting	Right-of-Way	Utilities	Construction Engineering	Construction	Total	Federal Share	Local Share
2021	0	0	0	0	0	718	718	0	718

\$0

\$0

\$0

\$0

Fund

Totals:

\$0

\$718

\$718

\$718

\$0

## I-84B (Garrity Boulevard) and Stamm Lane Intersection Improvements, Nampa

Regionally Significant: <a href="#">Inflated</a> <a href="#">TIP Achievement:</a>

**Key #**: **22712** Safety

Requesting Agency: ITD Project Year: 2027

Total Previous Allocations: \$0
Total Programmed Budget: \$2,011
Total Cost (Prev. + Prog.): \$2,011



Widen Interstate 84B (Garrity Boulevard) at the Stamm Lane intersection in the City of Nampa to improve safety and mobility.

Funding S	Funding Source State Program State Hwy - Safety & Capacity (Capacity)								Local Match 100.00%		
Cost Year*	Preliminary Engineering	Preliminary Engineering Consulting	Right-of-Way	Utilities	Construction Engineering	Construction	Total	Federal Share	Local Share		
2022	141	0	0	0	0	0	141	0	141		
2027	0	0	0	0	168	1,309	1,477	0	1,477		
Fund Totals:	\$141	\$0	\$0	\$0	\$168	\$1,309	\$1,618	\$0	\$1,618		

Funding S	ource Local I	Participating	Program Hwy - Local Partnerships					Local Match 100.00%		
Cost Year*	Preliminary Engineering	Preliminary Engineering Consulting	Right-of-Way	Utilities	Construction Engineering	Construction	Total	Federal Share	Local Share	
2023	0	0	393	0	0	0	393	0	393	
Fund Totals:	\$0	\$0	\$393	\$0	\$0	\$0	\$393	\$0	\$393	

## Indiana and Orchard Shared Roadway, Canyon County

Regionally Significant: Inflated Inflated IIP Achievement:

**Key # : 22602** Safety

Requesting Agency: Canyon Highway District

Project Year: 2024

Total Previous Allocations: \$0
Total Programmed Budget: \$5,303
Total Cost (Prev. + Prog.): \$5,303

**Project Description** 

Add four-foot paved shoulders on Indiana Avenue from Roosevelt Avenue to Orchard Avenue and on Orchard Avenue from Indiana Avenue to Riverside Road in Canyon County (approximately 1.5 miles) using Federal Lands Access Program funds. Project managed by Western Federal Lands.

Funding S	ource FLAP		Pro	gram H	wy - Federal L	ands Access		Local Match 7.3	34%
Cost Year*	Preliminary Engineering	Preliminary Engineering Consulting	Right-of-Way	Utilities	Construction Engineering	Construction	Total	Federal Share	Local Share
2021	0	13	0	0	0	0	13	12	1
2022	0	119	0	0	0	0	119	110	9
2023	0	249	0	0	0	0	249	231	18
2024	0	0	0	0	0	4,547	4,547	4,213	334
2025	0	0	0	0	375	0	375	347	28
Fund Totals:	\$0	\$381	\$0	\$0	\$375	\$4,547	\$5,303	\$4,914	\$389



## Lake Hazel Road, Cloverdale Road to Five Mile Road, Ada County

Inflated Regionally Significant: **TIP Achievement:** 

Key #: RD207-29

Safety

Requesting Agency: ACHD

Project Year: 2025

**Total Previous Allocations: \$0 Total Programmed Budget: \$6.666** Total Cost (Prev. + Prog.): \$6,666



Widen Lake Hazel Road from Cloverdale Road to Five Mile Road in Ada County to five lanes with curb, gutter, and multi-use pathways.

Funding S	ource Local (		Local Match 100.00%						
Cost Year*	Preliminary Engineering	Preliminary Engineering Consulting	Right-of-Way	Utilities	Construction Engineering	Construction	Total	Federal Share	Local Share
2021	0	444	6	0	0	0	450	0	450
2022	0	22	400	0	0	0	422	0	422
2023	0	0	801	0	0	0	801	0	801
2025	0	0	0	194	299	4,500	4,993	0	4,993
Fund Totals:	\$0	\$466	\$1,207	\$194	\$299	\$4,500	\$6,666	\$0	\$6,666

## Lake Hazel Road, Eagle Road to Cloverdale Road, Ada County

Regionally Significant:

Inflated

**TIP Achievement:** 

Key #: RD209-18

Safety

Requesting Agency: ACHD

Project Year: 2024

**Total Previous Allocations: \$0 Total Programmed Budget: \$8,186** Total Cost (Prev. + Prog.): \$8,186

**Project Description** 

Widen Lake Hazel Road from Eagle Road to Cloverdale Road in Ada County to five lanes with curb, gutter, and multi-use pathways.

Funding S	ource Local (	(Regionally Si	gnificant) Pro	gram H	wy - Local Par	tnerships		Local Match 100.00%			
Cost Year*	Preliminary Engineering	Preliminary Engineering Consulting	Right-of-Way	Utilities	Construction Engineering	Construction	Total	Federal Share	Local Share		
2022	0	360	4	0	0	0	364	0	364		
2023	0	15	201	0	0	0	216	0	216		
2024	0	0	0	10	309	7,287	7,606	0	7,606		
Fund Totals:	\$0	\$375	\$205	\$10	\$309	\$7,287	\$8,186	\$0	\$8,186		



## Lake Hazel Road, Five Mile Road to Maple Grove Road, Ada County

Regionally Significant: <a href="#">Inflated</a> <a href="#">TIP Achievement:</a>

Key #: RD207-30

Requesting Agency: ACHD

Project Year: PD

Total Previous Allocations: \$0 Total Programmed Budget: \$4,889 Total Cost (Prev. + Prog.): \$4,889

**Project Description** 

Widen Lake Hazel Road from Five Mile Road to Maple Grove Road in Ada County to five lanes with curb, gutter, and multi-use pathways.

Funding S	ource Local (		Local Match 100.00%						
Cost Year*	Preliminary Engineering	Preliminary Engineering Consulting	Right-of-Way	Utilities	Construction Engineering	Construction	Total	Federal Share	Local Share
2022	0	416	5	0	0	0	421	0	421
2023	0	0	246	0	0	0	246	0	246
PD	0	0	0	60	62	4,100	4,222	0	4,222
Fund Totals:	\$0	\$416	\$251	\$60	\$62	\$4,100	\$4,889	\$0	\$4,889

## Lake Hazel Road, Maple Grove Road to Cole Road, Ada County

Regionally Significant: <a href="#">Inflated</a> <a href="#">TIP Achievement:</a>

Key #: RD216-05

Requesting Agency: ACHD

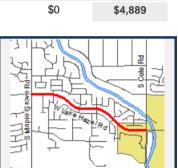
Project Year: PD

Total Previous Allocations: \$0 Total Programmed Budget: \$4,061 Total Cost (Prev. + Prog.): \$4,061

**Project Description** 

Widen Lake Hazel Road from Maple Grove Road to Cole Road in Ada County to five lanes with curb, gutter, and ten-foot multi-use pathway facility.

Funding S	ource Local (	Regionally Si	gnificant) Pro	gram H	wy - Local Par	tnerships	Local Match 100.00%			
Cost Year*	Preliminary Engineering	Preliminary Engineering Consulting	Right-of-Way	Utilities	Construction Engineering	Construction	Total	Federal Share	Local Share	
2023	0	332	4	0	0	0	336	0	336	
2024	0	0	60	0	0	0	60	0	60	
PD	0	0	0	0	0	3,665	3,665	0	3,665	
Fund Totals:	\$0	\$332	\$64	\$0	\$0	\$3,665	\$4,061	\$0	\$4,061	



## Linder Road and Deer Flat Road Intersection, Kuna

Regionally Significant: Inflated IIP Achievement:

Key #: 13492

Requesting Agency: ACHD

Project Year: 2020

Total Previous Allocations: \$4,859 Total Programmed Budget: \$53 Total Cost (Prev. + Prog.): \$4,912

**Project Description** 

Improve the intersection at Linder Road and Deer Flat Road in the City of Kuna, including the addition of curb, gutter, sidewalk, and bike

lanes.

Funding So	ource STBG-	U	Pro	gram L	ocal Hwy - Urb	Local Match 7.34%			
Cost Year*	Preliminary Engineering	Preliminary Engineering Consulting	Right-of-Way	Utilities	Construction Engineering	Construction	Total	Federal Share	Local Share
2021	0	-16	0	0	69	0	53	49	4
Fund Totals:	\$0	(\$16)	\$0	\$0	\$69	\$0	\$53	\$49	\$4

### Linder Road, Overland Road to Franklin Road, Widen and Add Overpass, Meridi

Regionally Significant: Inflated IIP Achievement:

Key#: NEW10

Requesting Agency: ACHD

Project Year: 0 City of Meridian

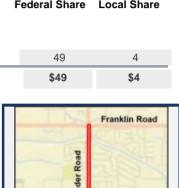
ITD

Total Previous Allocations: \$0
Total Programmed Budget: \$1,010
Total Cost (Prev. + Prog.): \$1,010

**Project Description** 

Design work to widen Linder Road, from Overland Road to Franklin Road in the City of Meridian. The project includes adding an overpass over Interstate 84. The project is a partnership between the Ada County Highway District, Idaho Transportation Department, and City of Meridian. Right-of-way acquisition and construction, estimated at \$20.3 million, are currently unfunded. (Federal = \$0).

Funding So	ource Non-Pa	articipating (L	ocal) Pro	gram H	wy - Local Par	tnerships		Local Match 100.00%		
Cost Year*	Preliminary Engineering	Preliminary Engineering Consulting	Right-of-Way	Utilities	Construction Engineering	Construction	Total	Federal Share	Local Share	
2022	10	300	0	0	0	0	310	0	310	
2023	0	700	0	0	0	0	700	0	700	
Fund Totals:	\$10	\$1,000	\$0	\$0	\$0	\$0	\$1,010	\$0	\$1,010	



Overland Road

## Linder Road, SH-44 (State Street) to Floating Feather Road, Eagle

Regionally Significant: <a href="#">Inflated</a> <a href="#">TIP Achievement:</a>

Key #: RD209-28

Safety

Requesting Agency: ACHD

Project Year: 2024

Total Previous Allocations: \$6 Total Programmed Budget: \$7,699 Total Cost (Prev. + Prog.): \$7,705

**Project Description** 

Widen Linder Road from State Highway 44 (State Street) to Floating Feather Road in the City of Eagle to five lanes with curb, gutter, sidewalk, and multi-use pathways. Project includes improvements on two bridges.

unding S	ource Local (	Regionally Si		Local Match 100.00%					
Cost Year*	Preliminary Engineering	Preliminary Engineering Consulting	Right-of-Way	Utilities	Construction Engineering	Construction	Total	Federal Share	Local Share
2021	0	392	239	0	0	0	631	0	631
2022	0	0	700	0	0	0	700	0	700
2023	0	16	0	0	0	0	16	0	16
2024	0	0	0	0	72	6,280	6,352	0	6,352
Fund Totals:	\$0	\$408	\$939	\$0	\$72	\$6,280	\$7,699	\$0	\$7,699

## Linder Road, US 20/26 (Chinden) to SH-44 (State), Ada County

Regionally Significant: <a href="#">Inflated</a> <a href="#">Inflated</

Key #: RD207-19

Requesting Agency: ACHD

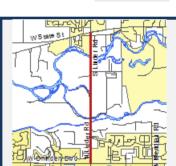
Project Year: PD

Total Previous Allocations: \$141
Total Programmed Budget: \$20,766
Total Cost (Prev. + Prog.): \$20,907

**Project Description** 

Widen Linder Road from US 20/26 (Chinden Boulevard) to State Highway 44 (State Street) in Ada County to five lanes with detached multiuse pathways on Linder Road from Chinden Boulevard to 1,000 feet north of Artesian Road. Right-of-way will be acquired for an ultimate seven-lane buildout. Project includes widening three bridges.

Funding S	ource Local (	(Regionally Si	gnificant) Pro	gram H	wy - Local Par	tnerships		Local Match 100.00%		
Cost Year*	Preliminary Engineering	Preliminary Engineering Consulting	Right-of-Way	Utilities	Construction Engineering	Construction	Total	Federal Share	Local Share	
2024	0	824	5	5	0	0	834	0	834	
2025	0	431	0	0	0	0	431	0	431	
PD	0	0	1,651	0	0	17,850	19,501	0	19,501	
Fund Totals:	\$0	\$1,255	\$1,656	\$5	\$0	\$17,850	\$20,766	\$0	\$20,766	



## Lone Star Road and Middleton Road, Intersection Improvements, Nampa

Regionally Significant: ✓ Inflated **TIP Achievement:** 

Key #: 20613

Requesting Agency: City of Nampa

Project Year: 2020

**Total Previous Allocations: \$2,656 Total Programmed Budget: \$3** Total Cost (Prev. + Prog.): \$2,659

**Project Description** 

Install a traffic signal and sidewalk at the intersection of Lone Star Road and Middleton Road in the City of Nampa.

Funding So	ource HSIP (I	Local)	Pro	gram L	ocal Hwy - HSI	Р	Local Match 7.34%			
Cost Year*	Preliminary Engineering	Preliminary Engineering Consulting	Right-of-Way	Utilities	Construction Engineering	Construction	Total	Federal Share	Local Share	
2021	3	0	0	0	67	-67	3	3	0	
Fund Totals:	\$3	\$0	\$0	\$0	\$67	(\$67)	\$3	\$3	\$0	

## Microseals, Front/Myrtle/Broadway, Boise

Regionally Significant: ✓ Inflated **TIP Achievement:** 

Key #: 22677 Pavement

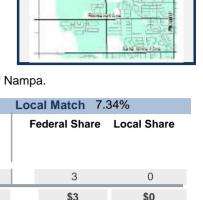
Requesting Agency: ITD Project Year: 2022

**Total Previous Allocations: \$0 Total Programmed Budget: \$1,589** Total Cost (Prev. + Prog.): \$1,589

**Project Description** 

Microseal approximately 25 lane-miles of US-20/26 (Front Street, Myrtle Street, and Broadway Avenue) in the City of Boise to improve ride quality and extend the pavement lifespan.

Funding S	ource State		Pro	Local Match 10	I Match 100.00%				
Cost Year*	Preliminary Engineering	Preliminary Engineering Consulting	Right-of-Way	Utilities	Construction Engineering	Construction	Total	Federal Share	Local Share
2022	0	0	0	0	128	1,461	1,589	0	1,589
Fund Totals:	\$0	\$0	\$0	\$0	\$128	\$1,461	\$1,589	\$0	\$1,589



## Microseals, State/Glenwood/Chinden, Ada County

✓ Inflated Regionally Significant: **TIP Achievement:** 

Key #: 20536 Pavement

Requesting Agency: ITD Project Year: 2022

**Total Previous Allocations: \$75** Total Programmed Budget: \$2,455 Total Cost (Prev. + Prog.): \$2,530





Microseal approximately 35 miles of arterial roadways in Ada County to seal asphalt and preserve the road surface. Roadway segments include State Highway 44 (State Street) from State Highway 55 (Eagle Road) to Glenwood Street; State Street, north of Glenwood Street, to US Highway 20/26 (Chinden Boulevard); Chinden Boulevard from Eagle Road to the Interstate 84B connector ramps; Myrtle Street, Front Street; US Highway 20/26, Broadway Avenue, between Myrtle Street and Front Street; and US Highway 20/26, Broadway Avenue, from Myrtle Street to the New York Canal, excluding the Boise River Bridge.

Funding S	ource State		Pro	gram S	tate Hwy - Pav	ement Preserva	tion	Local Match 100.00%		
Cost Year*	Preliminary Engineering	Preliminary Engineering Consulting	Right-of-Way	Utilities	Construction Engineering	Construction	Total	Federal Share	Local Share	
2022	0	0	0	0	198	2,257	2,455	0	2,455	
Fund Totals:	\$0	\$0	\$0	\$0	\$198	\$2,257	\$2,455	\$0	\$2,455	

### Middleton Road and Cornell Street, Intersection Improvements, Middleton

✓ Inflated Regionally Significant: **TIP Achievement:** 

Key #: 20430 **NHS-LOTTR** Requesting Agency: City of Middleton Safety

Project Year: 2021

**Total Previous Allocations: \$62 Total Programmed Budget: \$491** Total Cost (Prev. + Prog.): \$553

**Project Description** 

Convert the intersection of Middleton Road and Cornell Street in the City of Middleton to a "mini-roundabout" to improve safety.

<b>Funding S</b>	ource HSIP (I	₋ocal)	Pro	gram H	wy Safety - Lo	cal	Local Match 7.34%			
Cost Year*	Preliminary Engineering	Preliminary Engineering Consulting	Right-of-Way	Utilities	Construction Engineering	Construction	Total	Federal Share	Local Share	
2021	0	0	0	0	175	316	491	455	36	
Fund Totals:	\$0	\$0	\$0	\$0	\$175	\$316	\$491	\$455	\$36	



## Middleton Road and Ustick Road, Roundabout, Caldwell

Regionally Significant: Inflated <u>TIP Achievement:</u>

Key #: 13487 NHS-LOTTR

Requesting Agency: City of Caldwell

Project Year: 2025

Total Previous Allocations: \$317
Total Programmed Budget: \$2,706
Total Cost (Prev. + Prog.): \$3,023



**Project Description** 

Construct a roundabout to help traffic flow and congestion at the Middleton Road and Ustick Road intersection in the City of Caldwell.

Safety

Funding S	ource STBG-	U	Pro	gram L	ocal Hwy – CR	RSAA 2021	Local Match 7.34%			
Cost Year*	Preliminary Engineering	Preliminary Engineering Consulting	Right-of-Way	Utilities	Construction Engineering	Construction	Total	Federal Share	Local Share	
2021	0	0	560	0	0	0	560	519	41	
Fund Totals:	\$0	\$0	\$560	\$0	\$0	\$0	\$560	\$519	\$41	

Funding So	ource STBG-	U	Pro	gram L	ocal Hwy - Urb	an	Local Match 7.34%			
Cost Year*	Preliminary Engineering	Preliminary Engineering Consulting	Right-of-Way	Utilities	Construction Engineering	Construction	Total	Federal Share	Local Share	
2021	20	0	0	11	0	0	31	29	2	
2025	0	0	0	0	344	1,771	2,115	1,960	155	
Fund Totals:	\$20	\$0	\$0	\$11	\$344	\$1,771	\$2,146	\$1,988	\$158	

## Midway Road, SH-55 (Karcher Road) to I-84B, Rehabilitation, Canyon County

Regionally Significant: Inflated IIP Achievement:

Key #: 22016

Requesting Agency: Canyon Highway District

Project Year: PD City of Caldwell

Total Previous Allocations: \$266
Total Programmed Budget: \$1,362
Total Cost (Prev. + Prog.): \$1,628

**Project Description** 

Rehabilitate pavement and construct shared-use shoulders on Midway Road between State Highway 55 (Karcher Road) and Interstate 84B (Caldwell Boulevard) in Canyon County.

Funding S	ource STBG-	U	Pro	gram L	ocal Hwy - Urb	an	Local Match 7.34%			
Cost Year*	Preliminary Engineering	Preliminary Engineering Consulting	Right-of-Way	Utilities	Construction Engineering	Construction	Total	Federal Share	Local Share	
2021	25	145	0	0	0	0	170	158	12	
PD	0	0	0	0	284	908	1,192	1,105	87	
Fund Totals:	\$25	\$145	\$0	\$0	\$284	\$908	\$1,362	\$1,262	\$100	



## Old Highway 30, Plymouth Street Bridge, Caldwell

Regionally Significant: Inflated IIP Achievement:

Key #: 13494

Requesting Agency: Canyon Highway District

Project Year: 2023 City of Caldwell

Total Previous Allocations: \$2,321 Total Programmed Budget: \$9,605 Total Cost (Prev. + Prog.): \$11,926

**Project Description** 

Totals:

Replace the Plymouth Street Bridge in the City of Caldwell with a new two-lane structure, leaving the existing bridge in place for use as a bicycle and pedestrian bridge.

,	7 · · · · ·   · · · · · · · · · · · · ·										
Funding So	ource Bridge	(Local)	Pro	gram L	ocal Hwy - Brid	dge	Local Match 7.34%				
Cost Year*	Preliminary Engineering	Preliminary Engineering Consulting	Right-of-Way	Utilities	Construction Engineering	Construction	Total	Federal Share	Local Share		
2021	50	0	0	0	0	0	50	46	4		
2022	0	0	152	0	0	0	152	141	11		
2023	0	0	0	0	863	5,763	6,626	6,140	486		
Fund	\$50	\$0	\$152	\$0	\$863	\$5.763	\$6.828	\$6 327	\$501		

<b>Funding So</b>	ource STBG-	U	Pro	gram L	ocal Hwy - Urb	an	Local Match 7.34%			
Cost Year*	Preliminary Engineering	Preliminary Engineering Consulting	Right-of-Way	Utilities	Construction Engineering	Construction	Total	Federal Share	Local Share	
2021	50	640	0	0	0	0	690	639	51	
2022	0	0	174	0	0	0	174	161	13	
2023	0	0	0	0	313	1,600	1,913	1,773	140	
Fund Totals:	\$50	\$640	\$174	\$0	\$313	\$1,600	\$2,777	\$2,573	\$204	

## Orchard Street Realignment, Gowen Road to Victory Road, Boise

Regionally Significant: <a href="#">Inflated</a> <a href="#">TIP Achievement:</a>

Key #: RD207-01 Safety

Requesting Agency: ACHD
Project Year: 2024-2025
Total Previous Allocations: \$177
Total Programmed Budget: \$19,587
Total Cost (Prev. + Prog.): \$19,764

**Project Description** 

Realign and widen Orchard Street from Gowen Road to Victory Road in the City of Boise to five lanes with curb, gutter, sidewalk, and a level three bicycle facility.

unding S	ource Local (	(Regionally Si	gnificant) Pro	gram H	wy - Local Par	tnerships		Local Match 100.00%		
Cost Year*	Preliminary Engineering	Preliminary Engineering Consulting	Right-of-Way	Utilities	Construction Engineering	Construction	Total	Federal Share	Local Share	
2021	0	557	0	0	0	0	557	0	557	
2022	0	35	676	0	0	0	711	0	711	
2023	0	0	742	0	0	11,003	11,745	0	11,745	
2024	0	0	0	0	0	6,574	6,574	0	6,574	
Fund Totals:	\$0	\$592	\$1,418	\$0	\$0	\$17,577	\$19,587	\$0	\$19,587	



## Pathway, Federal Way and Broadway Avenue Multi-Use Pathway, Boise

Regionally Significant: 🗹 ✓ Inflated

Key #: 23307

Requesting Agency: City of Boise

Project Year: PD

**Total Previous Allocations: \$0** Total Programmed Budget: \$1.428 Total Cost (Prev. + Prog.): \$1,428

**Project Description** 

**TIP Achievement:** 

Health

**Active Transportation** 



Construct a 10-foot separated, concrete, low-stress multi-use pathway at the interchange of Broadway Avenue (US 20/26) and Federal Way in the City of Boise. Project will provide bicycle and pedestrian connectivity and make the area compliant with Americans with Disabilities Act requirements.

<b>Funding S</b>	ource TAP-Ti	MA	Pro	gram L	ocal Hwy - Tra	nsportation Alte	ernatives	s Local Match 7.34%		
Cost Year*	Preliminary Engineering	Preliminary Engineering Consulting	Right-of-Way	Utilities	Construction Engineering	Construction	Total	Federal Share	Local Share	
2022	42	137	0	0	0	0	179	166	13	
Fund Totals:	\$42	\$137	\$0	\$0	\$0	\$0	\$179	\$166	\$13	
0	0=00			_	–				0.407	

<b>Funding S</b>	ource STBG-	TMA	Pro	gram L	ocal Hwy - Tra	nagement	Local Match 7.34%		
Cost Year*	Preliminary Engineering	Preliminary Engineering Consulting	Right-of-Way	Utilities	Construction Engineering	Construction	Total	Federal Share	Local Share
PD	0	0	107	49	179	914	1,249	1,157	92
Fund Totals:	\$0	\$0	\$107	\$49	\$179	\$914	\$1,249	\$1,157	\$92

## Pathway, Greenbelt Completion, Boise State

Regionally Significant: ✓ Inflated **TIP Achievement:** 

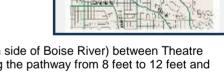
Kev#: 22385

Requesting Agency: Boise State University

Project Year: PD

**Total Previous Allocations: \$0 Total Programmed Budget: \$439** Total Cost (Prev. + Prog.): \$439

**Project Description** 



Design and construct improvements to the Boise River Greenbelt along Cesar Chavez Road (south side of Boise River) between Theatre Lane and Broadway Avenue on the Boise State University campus. Improvements include widening the pathway from 8 feet to 12 feet and adding a well-defined landscaped buffer between the pathway and the street.

Funding So	ource TAP-TI	MA	Pro	gram Lo	ocal Hwy - Tra	nsportation Alte	ernatives	Local Match 7.34%		
Cost Year*	Preliminary Engineering	Preliminary Engineering Consulting	Right-of-Way	Utilities	Construction Engineering	Construction	Total	Federal Share	Local Share	
2024	11	40	0	0	0	0	51	47	4	
PD	0	0	0	0	40	348	388	360	28	
Fund Totals:	\$11	\$40	\$0	\$0	\$40	\$348	\$439	\$407	\$32	

## Pathway, Grimes City Pathway Extension, Nampa

Regionally Significant: <a href="#">Inflated</a> <a href="#">TIP Achievement:</a>

Key #: 23025

Requesting Agency: City of Nampa

Project Year: PD

Total Previous Allocations: \$0 Total Programmed Budget: \$470 Total Cost (Prev. + Prog.): \$470

**Project Description** 

Extend Grimes City Pathway from McDonagh Park to Birch Elementary in the City of Nampa. Project includes 1/2 mile of 12-foot asphalt pathway, lighting, and crosswalk improvements.

Funding So	ource STBG-	U	Pro	gram Lo	ocal Hwy - Urb	an	Local Match 7.34%			
Cost Year*	Preliminary Engineering	Preliminary Engineering Consulting	Right-of-Way	Utilities	Construction Engineering	Construction	Total	Federal Share	Local Share	
2021	11	66	0	0	0	0	77	71	6	
PD	0	0	0	0	52	341	393	364	29	
Fund Totals:	\$11	\$66	\$0	\$0	\$52	\$341	\$470	\$436	\$34	

## Pathway, Grimes Pathway, Nampa

Regionally Significant: Inflated IIP Achievement:

Key #: 22076

Requesting Agency: City of Nampa

Project Year: 2020

Total Previous Allocations: \$264
Total Programmed Budget: \$33
Total Cost (Prev. + Prog.): \$297

**Project Description** 

Add two sections to the Grimes City Pathway in the City of Nampa. A new southern section extending northeast from Karcher Road to between McDonagh Park and the railroad tracks. A new northern section connecting to an existing pathway in Sunset Oaks Park, then extend north to Birch Lane.

Funding S	ource TAP-U	rban	Pro	gram L	ocal Hwy - Trai	rnatives	Local Match 7.34%		
Cost Year*	Preliminary Engineering	Preliminary Engineering Consulting	Right-of-Way	Utilities	Construction Engineering	Construction	Total	Federal Share	Local Share
2021	2	0	0	0	31	0	33	31	2
Fund Totals:	\$2	\$0	\$0	\$0	\$31	\$0	\$33	\$31	\$2



## Pathway, Indian Creek, Taffy Drive to Peppermint Drive, Nampa

Regionally Significant: Inflated TIP Achievement:

Key #: 20141

Requesting Agency: City of Nampa

**Project Year:** 

Total Previous Allocations: \$598 Total Programmed Budget: (\$32) Total Cost (Prev. + Prog.): \$566

**Project Description** 

Construct approximately 633 feet of 8-foot-wide, multi-use, asphalt trail for the Indian Creek Pathway from Taffy Drive to Peppermint Drive in the City of Nampa.

Funding S	ource TAP-U	rban	Pro	gram L	ocal Hwy - Tra	nsportation Alte	rnatives	Local Match 7.	34%
Cost Year*	Preliminary Engineering	Preliminary Engineering Consulting	Right-of-Way	Utilities	Construction Engineering	Construction	Total	Federal Share	Local Share
2021	0	0	0	0	0	-32	-32	-30	-2
Fund Totals:	\$0	\$0	\$0	\$0	\$0	(\$32)	(\$32)	(\$30)	(\$2)



Regionally Significant: <a href="#">Inflated</a> <a href="#">TIP Achievement:</a>

**Key #: 13918** Safety

Requesting Agency: City of Meridian

Project Year: 2022

Total Previous Allocations: \$75 Total Programmed Budget: \$662 Total Cost (Prev. + Prog.): \$737

**Project Description** 

Construct a multi-use pathway in the City of Meridian parallel to the railroad tracks for approximately  $\frac{1}{2}$  mile west towards Linder Road from Meridian Road.

Funding	g Source Local	Participating	Pro	gram H	wy - Local Par	tnerships	Local Match 100.00%			
Cos Yea		Preliminary Engineering Consulting	Right-of-Way	Utilities	Construction Engineering	Construction	Total	Federal Share	Local Share	
202	22 0	0	122	0	0	0	122	0	122	
Fund Totals	\$0	\$0	\$122	\$0	\$0	\$0	\$122	\$0	\$122	

Funding S	ource STBG-	TMA	Pro	gram L	ocal Hwy – CR	RSAA 2021	Local Match 7.34%			
Cost Year*	Preliminary Engineering	Preliminary Engineering Consulting	Right-of-Way	Utilities	Construction Engineering	Construction	Total	Federal Share	Local Share	
2024	0	0	0	0	0	540	540	500	40	
Fund Totals:	\$0	\$0	\$0	\$0	\$0	\$540	\$540	\$500	\$40	



#### Pavement Preservation and ADA, Phase 1, Boise Area – FY2022

Regionally Significant:

✓ Inflated

**TIP Achievement:** 

Key #: 19465

Pavement

Requesting Agency: ACHD

Project Year: 2022 Total Previous Allocations: \$543

Total Programmed Budget: \$6,225 Total Cost (Prev. + Prog.): \$6,768 Safety

#### **Project Description**

Supplement the local pavement preservation program to complete pavement improvements on federal-aid roadways in the Boise Urbanized Area. Work includes improvements to adjoining sidewalks to meet Americans with Disabilities Act (ADA) requirements. Segments include: 9th Street, Idaho Street to Bannock Street; 20th Street, Lemp Street to Irene Street; 26th Street, State Street to Heron Street; Bluegrass Way, Ellens Ferry Drive to Drawbridge Drive; Drawbridge Drive, Crimson to Castle Hills Way; Turret Way, Drawbridge Drive to Castle Drive; Morris Hill Road, Liberty Street to Hartman Road; Spaulding Street, Phillippi Street to Orchard Street; Roosevelt Street, Emerald Street to Irving Street; Maple Grove Road, Interstate 84 bridge deck to Franklin Road; Amity Road, Enterprise Street to Production Street; and Enterprise Street, Amity Road to Commerce Avenue.

<b>Funding S</b>	ource TAP-TI	MA	Pro	gram L	ocal Hwy - Tra	nsportation Alte	rnatives	Local Match 7.34%		
Cost Year*	Preliminary Engineering	Preliminary Engineering Consulting	Right-of-Way	Utilities	Construction Engineering	Construction	Total	Federal Share	Local Share	
2021	0	38	0	0	0	0	38	35	3	
Fund Totals:	\$0	\$38	\$0	\$0	\$0	\$0	\$38	\$35	\$3	

<b>Funding S</b>	ource Local I	Participating	Pro	gram H	wy - Local Par	tnerships	Local Match 100.00%			
Cost Year*	Preliminary Engineering	Preliminary Engineering Consulting	Right-of-Way	Utilities	Construction Engineering	Construction	Total	Federal Share	Local Share	
2021	0	142	0	0	0	0	142	0	142	
2022	0	0	0	0	66	186	252	0	252	
Fund Totals:	\$0	\$142	\$0	\$0	\$66	\$186	\$394	\$0	\$394	

Funding S	ource STBG-	TMA	Pro	gram L	ocal Hwy - Trai	nsportation Mai	nagement	Local Match 7.34%		
Cost Year*	Preliminary Engineering	Preliminary Engineering Consulting	Right-of-Way	Utilities	Construction Engineering	Construction	Total	Federal Share	Local Share	
2022	0	0	0	0	722	5,071	5,793	5,368	425	
Fund Totals:	\$0	\$0	\$0	\$0	\$722	\$5,071	\$5,793	\$5,368	\$425	

## Pavement Preservation and ADA, Phase 2, Boise Area - FY2022

Regionally Significant:

✓ Inflated

**TIP Achievement:** 

Key #: 20122

Pavement

Requesting Agency: ACHD

Project Year: 2022

Safety

**Total Previous Allocations: \$233** Total Programmed Budget: \$2,382 Total Cost (Prev. + Prog.): \$2,615

**Project Description** 

Supplement the local pavement preservation program to complete pavement improvements on a federal-aid roadway in the Boise Urbanized Area. Work includes improvements to adjoining sidewalks to meet Americans with Disabilities Act (ADA) requirements. Segment: Collister Drive. Quail Ridge Drive to North Deadend.

Funding S	ource TAP-TI	MA	Pro	gram L	ocal Hwy - Tra	nsportation Alte	rnatives	Local Match 7.3	34%
Cost Year*	Preliminary Engineering	Preliminary Engineering Consulting	Right-of-Way	Utilities	Construction Engineering	Construction	Total	Federal Share	Local Share
2021	0	0	10	0	0	0	10	9	1
Fund Totals:	\$0	\$0	\$10	\$0	\$0	\$0	\$10	\$9	\$1
Funding S									
i dildilig o	ource STBG-	TMA	Pro	gram L	ocal Hwy - Tra	nsportation Mar	agement	Local Match 7.3	34%
Cost Year*	ource STBG- Preliminary Engineering	TMA Preliminary Engineering Consulting	Pro Right-of-Way	gram Lo Utilities	ocal Hwy - Tra Construction Engineering	nsportation Mar Construction	Total	Federal Share	34% Local Share
Cost	Preliminary	Preliminary Engineering		_	Construction	-	1		

## Pavement Preservation and ADA, Phase 3, Boise Area – FY2022

Regionally Significant:

✓ Inflated

**TIP Achievement:** 

Kev#: 20006 Requesting Agency: ACHD

Pavement

Safety

Project Year: 2022

**Total Previous Allocations: \$80 Total Programmed Budget: \$306** Total Cost (Prev. + Prog.): \$386

**Project Description** 

Supplement the local pavement preservation program to complete pavement improvements on federal-aid roadways in the Boise Urbanized Area. Work includes improvements to adjoining sidewalks to meet Americans with Disabilities Act (ADA) requirements. This project could convert to federal-aid if funds become available. Segments include: Resseguie Street, 16th Street to 13th Street and 13th Street to 8th Street; and Fort Street, 16th Street to 15th Street.

Funding So	ource Local I	Participating	Pro	gram H	wy - Local Part	tnerships	Local Match 100.00%			
Cost Year*	Preliminary Engineering	Preliminary Engineering Consulting	Right-of-Way	Utilities	Construction Engineering	Construction	Total	Federal Share	Local Share	
2022	0	0	0	0	0	224	224	0	224	
Fund Totals:	\$0	\$0	\$0	\$0	\$0	\$224	\$224	\$0	\$224	

<b>Funding S</b>	ource STBG-	TMA	Pro	gram L	agement	Local Match 7.34%			
Cost Year*	Preliminary Engineering	Preliminary Engineering Consulting	Right-of-Way	Utilities	Construction Engineering	Construction	Total	Federal Share	Local Share
2022	0	0	0	0	0	82	82	76	6
Fund Totals:	\$0	\$0	\$0	\$0	\$0	\$82	\$82	\$76	\$6



## Peckham Road Intersections, Canyon County

Regionally Significant: Inflated Inflated IIP Achievement:

**Key #: 22101** Safety

Requesting Agency: Golden Gate HD

Project Year: 2022

Total Previous Allocations: \$63 Total Programmed Budget: \$494 Total Cost (Prev. + Prog.): \$557



#### **Project Description**

Reconstruct three intersections on Peckham Road at Travis Road, Allendale Road, and Van Slyke Road, between the Cities of Wilder and Greenleaf in Canyon County. Each intersection is substandard for truck turning movements. The reconstruction will provide larger turning radii to eliminate truck off-tracking and reduce edge breakup. The intersection improvements will also allow trucks to maintain their own travel lane while making turns. All construction will adhere to current Association of Canyon County Highway District (ACCHD) standards.

<b>Funding So</b>	ource STBG-	R	Pro	gram S	tate Hwy - Safe	ety & Capacity (	Capacity)	Local Match 7.34%		
Cost Year*	Preliminary Engineering	Preliminary Engineering Consulting	Right-of-Way	Utilities	Construction Engineering	Construction	Total	Federal Share	Local Share	
2022	35	0	0	80	0	379	494	458	36	
Fund Totals:	\$35	\$0	\$0	\$80	\$0	\$379	\$494	\$458	\$36	

## Peckham Road, US-95 to Notus Road, Canyon County

Regionally Significant: Inflated <u>TIP Achievement:</u>

**Key #: 13964** Safety

Requesting Agency: Golden Gate HD

Project Year: 2022

Total Previous Allocations: \$706 Total Programmed Budget: \$3,682 Total Cost (Prev. + Prog.): \$4,388



#### **Project Description**

Provide improvements on Peckham Road from US-95 in the City of Wilder to Notus Road in the City of Greenleaf in Canyon County, including: roadway rehabilitation, as well as curb, gutter, and sidewalk improvements within the city limits.

<b>Funding So</b>	ource STBG-	R	Pro	gram L	ocal Hwy - Rur	al	Local Match 7.34%			
Cost Year*	Preliminary Engineering	Preliminary Engineering Consulting	Right-of-Way	Utilities	Construction Engineering	Construction	Total	Federal Share	Local Share	
2021	15	0	0	0	0	0	15	14	1	
2022	0	0	0	0	793	2,874	3,667	3,398	269	
Fund Totals:	\$15	\$0	\$0	\$0	\$793	\$2,874	\$3,682	\$3,412	\$270	

## Pedestrian Improvements and Widening, Montana Avenue, Caldwell

Regionally Significant: Inflated IIP Achievement:

Key #: 22018

Requesting Agency: City of Caldwell

Project Year: PD

Total Previous Allocations: \$89
Total Programmed Budget: \$578
Total Cost (Prev. + Prog.): \$667

**Project Description** 

Construct sidewalk from Syringa Middle School to Spruce Street on the west side of Montana Avenue in the City of Caldwell. Project includes pedestrian crossings and rectangular rapid flashing beacons at the Alder Street and the Spruce Street intersections across Montana Avenue.

Funding S	ource STBG-	U	Pro	gram L	ocal Hwy - Urb	an	Local Match 7.34%			
Cost Year*	Preliminary Engineering	Preliminary Engineering Consulting	Right-of-Way	Utilities	Construction Engineering	Construction	Total	Federal Share	Local Share	
PD	0	0	0	0	91	487	578	536	42	
Fund Totals:	\$0	\$0	\$0	\$0	\$91	\$487	\$578	\$536	\$42	

# Pedestrian Improvements, SH-55 (Eagle Road), Meridian

Regionally Significant: <a href="#">Inflated</a> <a href="#">TIP Achievement:</a>

**Key # : 20542** Safety

Requesting Agency: City of Meridian

Project Year: 2025

Total Previous Allocations: \$0 Total Programmed Budget: \$633 Total Cost (Prev. + Prog.): \$633



#### **Project Description**

Construct a lighted ten-foot-wide concrete multi-use pathway along the east side of State Highway 55 (Eagle Road), from Franklin Road to Pine Avenue in the City of Meridian. Reconstruct the existing sidewalk adjacent to the Shell gas station to the ten-foot width. The project will include an eight-foot separation between the roadway and pathway where possible.

Funding So	ource TAP-TI	MA	Pro	gram L	ocal Hwy - Tra	nsportation Alte	rnatives	s Local Match 7.34%		
Cost Year*	Preliminary Engineering	Preliminary Engineering Consulting	Right-of-Way	Utilities	Construction Engineering	Construction	Total	Federal Share	Local Share	
2022	11	80	0	0	0	0	91	84	7	
2023	0	0	98	0	0	0	98	91	7	
2025	0	0	0	0	33	393	426	395	31	
Fund Totals:	\$11	\$80	\$98	\$0	\$33	\$393	\$615	\$570	\$45	

Funding So	ource Local I	Participating	Pro	gram H	wy - Local Part	tnerships		Local Match 100.00%		
Cost Year*	Preliminary Engineering	Preliminary Engineering Consulting	Right-of-Way	Utilities	Construction Engineering	Construction	Total	Federal Share	Local Share	
2022	10	0	0	0	0	0	10	0	10	
2025	0	0	0	0	0	4	4	0	4	
Fund Totals:	\$10	\$0	\$0	\$0	\$0	\$4	\$14	\$0	\$14	

Funding S	ource STBG-	TMA	Pro	gram L	nagement	Local Match 7.34%			
Cost Year*	Preliminary Engineering	Preliminary Engineering Consulting	Right-of-Way	Utilities	Construction Engineering	Construction	Total	Federal Share	Local Share
2025	0	0	0	0	0	4	4	4	0
Fund Totals:	\$0	\$0	\$0	\$0	\$0	\$4	\$4	\$4	\$0

## Pedestrian Improvements, SH-55, Bristol Heights to US 20/26, Boise

Inflated Regionally Significant: **TIP Achievement:** 

Key #: 22931


Requesting Agency: City of Boise

Project Year: PD

**Total Previous Allocations: \$0** Total Programmed Budget: \$345 Total Cost (Prev. + Prog.): \$345

**Project Description** 

Design and construct a ten-foot shared pedestrian and bicycle pathway on the west side of State Highway 55 (Eagle Road), from Bristol Heights to US 20/26 (Chinden Boulevard) in the City of Boise.



Funding So	ource TAP-St	tate	Pro	ogram L	ocal Hwy - Tra	nsportation Alte	ernatives	Local Match 7.34%		
Cost Year*	Preliminary Engineering	Preliminary Engineering Consulting	Right-of-Way	Utilities	Construction Engineering	Construction	Total	Federal Share	Local Share	
2025	11	23	0	0	0	0	34	32	2	
PD	0	0	0	0	38	247	285	264	21	
Fund Totals:	\$11	\$23	\$0	\$0	\$38	\$247	\$319	\$296	\$23	

Safety

## Pedestrian Improvements, Stoddard Pathway, Nampa

Inflated Regionally Significant: **TIP Achievement:** Key#: 22944

Requesting Agency: City of Nampa

Project Year: 2022

**Total Previous Allocations: \$0 Total Programmed Budget: \$492** Total Cost (Prev. + Prog.): \$492

**Project Description** 

Extend the Stoddard Pathway from Sherman Avenue to 2nd Street South in the City of Nampa.



W Chinden Blvd

Funding So	ource TAP-St	tate	Pro	gram L	rnatives	Local Match 7.34%			
Cost Year*	Preliminary Engineering	Preliminary Engineering Consulting	Right-of-Way	Utilities	Construction Engineering	Construction	Total	Federal Share	Local Share
2021	20	58	0	0	0	0	78	72	6
2022	12	44	0	0	358	0	414	384	30
Fund Totals:	\$32	\$102	\$0	\$0	\$358	\$0	\$492	\$456	\$36

## Pedestrian Improvements, US 20/26 (Chinden) at 43rd Street, Garden City

Regionally Significant: Inflated Inflated IIP Achievement:

Key #: 20549

Safety

Requesting Agency: ACHD

Project Year: 2023

Total Previous Allocations: \$0 Total Programmed Budget: \$223 Total Cost (Prev. + Prog.): \$223



Install a pedestrian hybrid beacon-controlled crossing on US 20/26 (Chinden Boulevard) at 43rd Street in the City of Garden City.

Funding S	ource TAP-TI	MA	Pro	gram L	ocal Hwy - Tra	ernatives	Local Match 7.34%		
Cost Year*	Preliminary Engineering	Preliminary Engineering Consulting	Right-of-Way	Utilities	Construction Engineering	Construction	Total	Federal Share	Local Share
2021	8	48	0	0	0	0	56	52	4
2023	0	0	0	0	36	131	167	155	12
Fund Totals:	\$8	\$48	\$0	\$0	\$36	\$131	\$223	\$207	\$16

## Planning and Mobility Implementation, Boise Area, VRT

Regionally Significant: Inflated <u>TIP Achievement:</u>

Key #: 18854

Requesting Agency: Valley Regional Transit

Project Year: 2021-2026 Total Previous Allocations: \$0 Total Programmed Budget: \$7,311 Total Cost (Prev. + Prog.): \$7,311

**Project Description** 

Provide program support administration, short-range transit planning, and the implementation of mobility management programs for Valley Regional Transit in the Boise Urbanized Area. See Valley Regional Transit's Program of Projects for more details.

Funding S	ource FTA 53	807 LU	Pro	gram T	ransit Capital		Local Match 20.00%			
Cost Year*	Preliminary Engineering	Preliminary Engineering Consulting	Right-of-Way	Utilities	Construction Engineering	Construction	Total	Federal Share	Local Share	
2021	0	0	0	0	0	1,144	1,144	915	229	
2022	0	0	0	0	0	1,173	1,173	938	235	
2023	0	0	0	0	0	1,203	1,203	962	241	
2024	0	0	0	0	0	1,233	1,233	986	247	
2025	0	0	0	0	0	1,263	1,263	1,010	253	
2026	0	0	0	0	0	1,295	1,295	1,036	259	
Fund Totals:	\$0	\$0	\$0	\$0	\$0	\$7,311	\$7,311	\$5,849	\$1,462	



## Planning and Mobility Implementation, Nampa Area, VRT

Regionally Significant: Inflated Inflated IIP Achievement:

Key #: 18842

Requesting Agency: Valley Regional Transit

Project Year: 2021-2026 Total Previous Allocations: \$0 Total Programmed Budget: \$6,661 Total Cost (Prev. + Prog.): \$6,661



**Project Description** 

Provide program support administration, short-range transit planning, and the implementation of a mobility management program in the Nampa Urbanized Area. See Valley Regional Transit's Program of Projects for more details.

<b>Funding S</b>	ource FTA 53	807 SU	Pro	gram T	ransit Capital		Local Match 80.00%			
Cost Year*	Preliminary Engineering	Preliminary Engineering Consulting	Right-of-Way	Utilities	Construction Engineering	Construction	Total	Federal Sha	e Local Share	
2021	0	0	0	0	0	1,043	1,043	209	834	
2022	0	0	0	0	0	1,069	1,069	214	855	
2023	0	0	0	0	0	1,095	1,095	219	876	
2024	0	0	0	0	0	1,123	1,123	225	898	
2025	0	0	0	0	0	1,151	1,151	230	921	
2026	0	0	0	0	0	1,180	1,180	236	944	
Fund Totals:	\$0	\$0	\$0	\$0	\$0	\$6,661	\$6,661	\$1,332	\$5,329	

## Planning, Communities in Motion Update, COMPASS

Regionally Significant: Inflated TIP Achievement:


Key #: 20271

Requesting Agency: COMPASS
Project Year: 2023-2025
Total Previous Allocations: \$0
Total Programmed Budget: \$636
Total Cost (Prev. + Prog.): \$636

**Project Description** 

Update the regional long-range transportation plan. Includes: Treasure Valley Transportation Operations, Management, and ITS Plan Update; public involvement; graphics and editing; and printing.

Funding S	ource STBG-	TMA	Pro	Program Local Hwy - Transportation Management Local Match 7.34%						
Cost Year*	Preliminary Engineering	Preliminary Engineering Consulting	Right-of-Way	Utilities	Construction Engineering	Construction	Total	Federal	Share	Local Share
2023	0	30	0	0	0	0	30	2	28	2
2024	0	253	0	0	0	0	253	2	34	19
2025	0	78	0	0	0	0	78	7	72	6
PD	0	275	0	0	0	0	275	2	55	20
Fund Totals:	\$0	\$636	\$0	\$0	\$0	\$0	\$636	\$5	89	\$47



## Planning, COMPASS

Regionally Significant: Inflated Inflated IIP Achievement:

Key#: CPA1

Requesting Agency: COMPASS

Project Year: PD

Total Previous Allocations: \$331 Total Programmed Budget: \$1,655 Total Cost (Prev. + Prog.): \$1,986

**Project Description** 

Assist COMPASS in meeting federal transportation planning responsibilities. These projects tie to Idaho Transportation Department key numbers 19920, 20560, 21889, 22387, 22800, and ORN23327.

Funding S	ource STBG-	TMA	Pro	gram L	agement	Local Match 7.34%			
Cost Year*	Preliminary Engineering	Preliminary Engineering Consulting	Right-of-Way	Utilities	Construction Engineering	Construction	Total	Federal Share	Local Share
2022	0	232	0	0	0	0	232	215	17
2023	0	232	0	0	0	0	232	215	17
2024	0	232	0	0	0	0	232	215	17
2025	0	232	0	0	0	0	232	215	17
2026	0	232	0	0	0	0	232	215	17
Fund Totals:	\$0	\$1,160	\$0	\$0	\$0	\$0	\$1,160	\$1,075	\$85

Funding S	ource STBG-	U	Pro	gram L	ocal Hwy - Urb	an	Local Match 7.34%			
Cost Year*	Preliminary Engineering	Preliminary Engineering Consulting	Right-of-Way	Utilities	Construction Engineering	Construction	Total	Federal Share	Local Share	
2022	0	198	0	0	0	0	198	183	15	
2024	0	99	0	0	0	0	99	92	7	
2025	0	99	0	0	0	0	99	92	7	
2026	0	99	0	0	0	0	99	92	7	
Fund Totals:	\$0	\$495	\$0	\$0	\$0	\$0	\$495	\$459	\$36	

## Planning, High Capacity Corridor Alternatives Analysis, COMPASS

Regionally Significant: <a href="#">Inflated</a> TIP Achievement:

Key #: 13046

Requesting Agency: COMPASS

Project Year: PD

Total Previous Allocations: \$0
Total Programmed Budget: \$1,000
Total Cost (Prev. + Prog.): \$1,000

**Project Description** 

Study to identify and analyze options to improve mobility in a priority corridor to be determined in the regional long-range transportation plan. The study will evaluate all reasonable public transportation alternatives for high capacity service.

<b>Funding S</b>	ource STBG-	TMA	Pro	gram L	agement	Local Match 7.34%			
Cost Year*	Preliminary Engineering	Preliminary Engineering Consulting	Right-of-Way	Utilities	Construction Engineering	Construction	Total	Federal Share	Local Share
PD	0	1,000	0	0	0	0	1,000	927	73
Fund Totals:	\$0	\$1,000	\$0	\$0	\$0	\$0	\$1,000	\$927	\$73



## Planning, Metropolitan Planning Funds, COMPASS

Regionally Significant: Inflated IIP Achievement:

Key #: CPA2

Requesting Agency: COMPASS
Project Year: 2021-2026
Total Previous Allocations: \$0
Total Programmed Budget: \$7,666
Total Cost (Prev. + Prog.): \$7,666

**Project Description** 

Metropolitan planning organization (MPO) planning funds from the Federal Highway Administration and Federal Transit Administration. These projects tie to Idaho Transportation Department key numbers 19144, 20640, 22108, 22494, 22998 and 23401.

Funding S	ource FTA 53	303	Pro	gram T	ransit Capital			Local Match 7.3	34%
Cost Year*	Preliminary Engineering	Preliminary Engineering Consulting	Right-of-Way	Utilities	Construction Engineering	Construction	Total	Federal Share	Local Share
2021	0	337	0	0	0	0	337	312	25
2022	0	337	0	0	0	0	337	312	25
2023	0	337	0	0	0	0	337	312	25
2024	0	337	0	0	0	0	337	312	25
2025	0	337	0	0	0	0	337	312	25
Fund Totals:	\$0	\$1,685	\$0	\$0	\$0	\$0	\$1,685	\$1,561	\$124

Funding S	ource Metrop	olitan Planni	ng Pro	gram H	wy - Metropoli	tan Planning	Local Match 7.34%			
Cost Year*	Preliminary Engineering	Preliminary Engineering Consulting	Right-of-Way	Utilities	Construction Engineering	Construction	Total	Federal Share	Local Share	
2021	0	1,185	0	0	0	0	1,185	1,098	87	
2022	0	1,199	0	0	0	0	1,199	1,111	88	
2023	0	1,199	0	0	0	0	1,199	1,111	88	
2024	0	1,199	0	0	0	0	1,199	1,111	88	
2025	0	1,199	0	0	0	0	1,199	1,111	88	
Fund Totals:	\$0	\$5,981	\$0	\$0	\$0	\$0	\$5,981	\$5,542	\$439	

## Planning, Travel Survey Data Collection, COMPASS

Regionally Significant: Inflated Inflated IIP Achievement:

Key #: 19303

Requesting Agency: COMPASS Project Year: 2020-2021 Total Previous Allocations: \$150

Total Programmed Budget: \$700 Total Cost (Prev. + Prog.): \$850

**Project Description** 

Collect local travel data from households and bus riders to update and recalibrate the regional travel demand model.

Funding S	ource STBG-	TMA	Pro	gram L	ocal Hwy - Tra	agement	Local Match 7.34%		
Cost Year*	Preliminary Engineering	Preliminary Engineering Consulting	Right-of-Way	Utilities	Construction Engineering	Construction	Total	Federal Share	Local Share
2021	0	700	0	0	0	0	700	649	51
Fund Totals:	\$0	\$700	\$0	\$0	\$0	\$0	\$700	\$649	\$51



## Railroad Crossing, Benjamin Lane, Boise

Regionally Significant: Inflated Inflated IIP Achievement:

**Key #: 20537** Safety

Requesting Agency: ACHD

Project Year: 2022

Total Previous Allocations: \$0 Total Programmed Budget: \$336 Total Cost (Prev. + Prog.): \$336



Install crossing signal, including constant warning detection, at the Boise Valley Railroad crossing at Benjamin Lane in the City of Boise. Local match from State Rail Protection Account.

Funding So	ource Fed RF	RX	Pro	gram H	wy Safety - Fe	deral Rail	Local Match 10.00%			
Cost Year*	Preliminary Engineering	Preliminary Engineering Consulting	Right-of-Way	Utilities	Construction Engineering	Construction	Total	Federal Share	Local Share	
2021	20	0	0	0	0	0	20	18	2	
2022	0	0	0	0	0	316	316	284	32	
Fund Totals:	\$20	\$0	\$0	\$0	\$0	\$316	\$336	\$302	\$34	

## Railroad Crossing, Lemp Lane, Canyon County

Regionally Significant: Inflated IIP Achievement:

**Key #: 20358** Safety

Requesting Agency: Notus-Parma Highway District

Project Year: 2024

Total Previous Allocations: \$0 Total Programmed Budget: \$260 Total Cost (Prev. + Prog.): \$260

**Project Description** 

Install signals and gates at the Union Pacific railroad crossing at Lemp Lane in Canyon County between the Cities of Parma and Notus. Local match from State Rail Protection Account.

Funding S	Source Fed RF	RX	Pro	gram H	wy Safety - Fed	deral Rail	Local Match 10.00%			
Cost Year*	Preliminary Engineering	Preliminary Engineering Consulting	Right-of-Way	Utilities	Construction Engineering	Construction	Total	Federal Share	Local Share	
2024	5	0	0	0	0	255	260	234	26	
Fund Totals:	\$5	\$0	\$0	\$0	\$0	\$255	\$260	\$234	\$26	



## Railroad Crossing, Look Lane, near Caldwell

Regionally Significant: Inflated IIP Achievement:

Key #: 20355

Requesting Agency: Notus-Parma Highway District

Project Year: 2022

Total Previous Allocations: \$90 Total Programmed Budget: \$724 Total Cost (Prev. + Prog.): \$814

**Project Description** 

Relocate and realign the Union Pacific Railroad crossing at Look Lane near the City of Caldwell. Work includes adding a signal, gates, planking, and a cabinet for electronics. Local match from State Rail Protection Account.

Funding So	ource Fed RF	RX	Pro	gram H	wy Safety - Fed	deral Rail	Local Match 10.00%			
Cost Year*	Preliminary Engineering	Preliminary Engineering Consulting	Right-of-Way	Utilities	Construction Engineering	Construction	Total	Federal Share	Local Share	
2021	35	179	0	0	0	0	214	193	21	
2022	0	0	0	0	0	510	510	459	51	
Fund Totals:	\$35	\$179	\$0	\$0	\$0	\$510	\$724	\$652	\$72	

## Railroad Crossing, Milwaukee Street, Boise

Regionally Significant: Inflated IIP Achievement:

**Key #: 23389** Safety

Requesting Agency: ITD Project Year: 2022

Total Previous Allocations: \$0 Total Programmed Budget: \$407 Total Cost (Prev. + Prog.): \$407

**Project Description** 

Resurface the railroad crossing on Milwaukee Street in the City of Boise. Work will also include improvements to the concrete planking, ballasts, ties, and rails at the intersection. Costs will be shared with the railroad.

Funding So	Funding Source State Program State Hwy - Strategic Initiatives Local Match 100.00%										
Cost Year*	Preliminary Engineering	Preliminary Engineering Consulting	Right-of-Way	Utilities	Construction Engineering	Construction	Total	Federal Share	Local Share		
2022	7	0	0	0	0	200	207	0	207		
Fund Totals:	\$7	\$0	\$0	\$0	\$0	\$200	\$207	\$0	\$207		
<b>Funding So</b>	ource Private	Developer	Program External to ITD Financials					Local Match 10	0.00%		
Cost Year*	Preliminary Engineering	Preliminary Engineering Consulting	Right-of-Way	Utilities	Construction Engineering	Construction	Total	Federal Share	Local Share		
							1	I			
2022	0	0	0	0	0	200	200	0	200		



## Railroad Crossing, Old Fort Boise Road, Canyon County

Regionally Significant: Inflated IIP Achievement:

**Key #: 20606** Safety

Requesting Agency: Notus-Parma Highway District

Project Year: 2023

Total Previous Allocations: \$0 Total Programmed Budget: \$255 Total Cost (Prev. + Prog.): \$255

#### **Project Description**

Install signals and gates at the Union Pacific railroad crossing at Old Fort Boise Road in Canyon County, west of the City of Parma. Local match from State Rail Protection Account.

Funding So	ource Fed RF	RX	Pro	gram H	wy Safety - Fed	deral Rail	Local Match 10.00%			
Cost Year*	Preliminary Engineering	Preliminary Engineering Consulting	Right-of-Way	Utilities	Construction Engineering	Construction	Total	Federal Share	Local Share	
2022	10	0	0	10	0	0	20	18	2	
2023	0	0	0	0	0	235	235	212	24	
Fund Totals:	\$10	\$0	\$0	\$10	\$0	\$235	\$255	\$230	\$26	

## Roadway and ADA Improvements, Boise Area – FY2024

Regionally Significant: Inflated IIP Achievement:

Key #: 20674
Requesting Agency: ACHD

Requesting Agency: ACHD

Project Year: 2024

Total Previous Allocations: \$0
Total Programmed Budget: \$8,343
Total Cost (Prev. + Prog.): \$8,343

#### **Project Description**

Supplement the local pavement preservation program to complete pavement improvements on federal-aid roadways in the Boise Urbanized Area. Work includes improvements to adjoining sidewalks to meet Americans with Disabilities Act (ADA) requirements. Segments will be determined prior to the obligation in the design year.

Pavement

Safety

Funding So	ource Local I	Participating	Pro	gram H	wy - Local Par	tnerships	Local Match 100.00%			
Cost Year*	Preliminary Engineering	Preliminary Engineering Consulting	Right-of-Way	Utilities	Construction Engineering	Construction	Total	Federal Share	Local Share	
2022	30	182	0	0	0	0	212	0	212	
2025	0	0	765	0	0	0	765	0	765	
Fund Totals:	\$30	\$182	\$765	\$0	\$0	\$0	\$977	\$0	\$977	

Funding S	ource STBG-	TMA	Pro	gram L	ocal Hwy - Trai	nsportation Mar	nagement	Local Match 7.3	34%
Cost Year*	Preliminary Engineering	Preliminary Engineering Consulting	Right-of-Way	Utilities	Construction Engineering	Construction	Total	Federal Share	Local Share
2022	0	1,076	0	0	0	0	1,076	997	79
2024	0	0	0	0	820	5,470	6,290	5,828	462
Fund Totals:	\$0	\$1,076	\$0	\$0	\$820	\$5,470	\$7,366	\$6,825	\$541



### Roadway and ADA Improvements, Boise Area - FY2025

Regionally Significant: ✓ Inflated **TIP Achievement:** 

Key #: 21896

Safety

Requesting Agency: ACHD

Pavement

Project Year: 2025

**Total Previous Allocations: \$0** Total Programmed Budget: \$8.231 Total Cost (Prev. + Prog.): \$8,231

**Project Description** Supplement the local pavement preservation program to complete pavement improvements on federal-aid roadways in the Boise Urbanized Area. Work includes improvements to adjoining sidewalks to meet Americans with Disabilities Act (ADA) requirements. Segments will be determined prior to the obligation in the design year.

Funding S	ource Local I	Participating	Pro	gram H	wy - Local Par	tnerships	Local Match 100.00%			
Cost Year*	Preliminary Engineering	Preliminary Engineering Consulting	Right-of-Way	Utilities	Construction Engineering	Construction	Total	Federal Share	Local Share	
2022	30	0	0	0	0	0	30	0	30	
2023	0	509	765	0	0	0	1,274	0	1,274	
Fund Totals:	\$30	\$509	\$765	\$0	\$0	\$0	\$1,304	\$0	\$1,304	

Funding S	ource STBG-	TMA	Pro	gram L	ocal Hwy - Tra	nagement	Local Match 7.34%		
Cost Year*	Preliminary Engineering	Preliminary Engineering Consulting	Right-of-Way	Utilities	Construction Engineering	Construction	Total	Federal Share	Local Share
2023	0	730	0	0	0	0	730	676	54
2025	0	0	0	0	808	5,389	6,197	5,742	455
Fund Totals:	\$0	\$730	\$0	\$0	\$808	\$5,389	\$6,927	\$6,419	\$508

### Roadway and ADA Improvements, Boise Area - FY2026

✓ Inflated Regionally Significant: **TIP Achievement:** 

Key #: 22390

Requesting Agency: ACHD

Project Year: 2026

**Total Previous Allocations: \$0 Total Programmed Budget: \$5,621** Total Cost (Prev. + Prog.): \$5,621

**Project Description** 

Supplement the local pavement preservation program to complete pavement improvements on federal-aid roadways in the Boise Urbanized Area. Work includes improvements to adjoining sidewalks to meet Americans with Disabilities Act (ADA) requirements. Segments will be determined prior to the obligation in the design year.

Funding So	ource STBG-	TMA	Pro	gram L	ocal Hwy - Trai	nsportation Man	agement	Local Match 7.34%		
Cost Year*	Preliminary Engineering	Preliminary Engineering Consulting	Right-of-Way	Utilities	Construction Engineering	Construction	Total	Federal Share	Local Share	
	0	0	0	0	0	0	0	0	0	
2024	20	491	0	0	0	0	511	473	38	
2026	0	0	0	0	667	4,443	5,110	4,735	375	
Fund Totals:	\$20	\$491	\$0	\$0	\$667	\$4,443	\$5,621	\$5,208	\$413	



## Roadway and ADA Improvements, Boise Area - FY2027

Regionally Significant: Inflated IIP Achievement:

Key #: 22816

Requesting Agency: ACHD

Project Year: 2027

Total Previous Allocations: \$0 Total Programmed Budget: \$5,624 Total Cost (Prev. + Prog.): \$5,624

**Project Description** 



Supplement the local pavement preservation program to complete pavement improvements on federal-aid roadways in the Boise Urbanized Area. Work includes improvements to adjoining sidewalks to meet Americans with Disabilities Act (ADA) requirements. Segments will be determined prior to the obligation in the design year.

Funding So	ource STBG-	TMA	Pro	gram Lo	ocal Hwy - Tra	nsportation Mar	nagement	Local Match 7.34%		
Cost Year*	Preliminary Engineering	Preliminary Engineering Consulting	Right-of-Way	Utilities	Construction Engineering	Construction	Total	Federal Share	Local Share	
2025	20	494	0	0	0	0	514	476	38	
2027	0	0	0	0	667	4,443	5,110	4,735	375	
Fund Totals:	\$20	\$494	\$0	\$0	\$667	\$4,443	\$5,624	\$5,211	\$413	

## Roadway and ADA Improvements, Part 1, Boise Area – FY2023

Regionally Significant:

✓ Inflated

**TIP Achievement:** 

Key #: 20259

Pavement

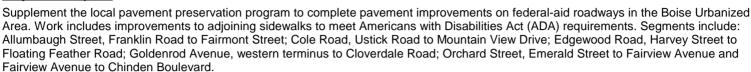
Requesting Agency: ACHD

Safety

Project Year: 2023

Total Previous Allocations: \$538
Total Programmed Budget: \$5,793
Total Cost (Prev. + Prog.): \$6,331

**Project Description** 



<b>Funding So</b>	ource TAP-TI	MA	Pro	gram L	ocal Hwy - Trai	rnatives	Local Match 7.34%		
Cost Year*	Preliminary Engineering	Preliminary Engineering Consulting	Right-of-Way	Utilities	Construction Engineering	Construction	Total	Federal Share	Local Share
2022	0	139	0	0	0	0	139	129	10
Fund Totals:	\$0	\$139	\$0	\$0	\$0	\$0	\$139	\$129	\$10

<b>Funding S</b>	ource Local F	Participating	Pro	gram H	wy - Local Par	tnerships	Local Match 100.00%			
Cost Year*	Preliminary Engineering	Preliminary Engineering Consulting	Right-of-Way	Utilities	Construction Engineering	Construction	Total	Federal Share	Local Share	
2022	0	167	0	0	0	0	167	0	167	
Fund Totals:	\$0	\$167	\$0	\$0	\$0	\$0	\$167	\$0	\$167	

Funding S	ource STBG-	TMA	Pro	gram L	nagement	Local Match 7.34%			
Cost Year*	Preliminary Engineering	Preliminary Engineering Consulting	Right-of-Way	Utilities	Construction Engineering	Construction	Total	Federal Share	Local Share
2023	0	0	0	0	716	4,771	5,487	5,084	403
Fund Totals:	\$0	\$0	\$0	\$0	\$716	\$4,771	\$5,487	\$5,084	\$403

### Roadway and ADA Improvements, Part 2, Boise Area – FY2023

Regionally Significant: ✓ Inflated **TIP Achievement:** 

Key #: 19993

Pavement

Safety

Project Year: 2023

Requesting Agency: ACHD

**Total Previous Allocations: \$231** Total Programmed Budget: \$2.154

Total Cost (Prev. + Prog.): \$2,385

**Project Description** 

Supplement the local pavement preservation program to complete pavement improvements on federal-aid roadways in the Boise Urbanized Area. Work includes improvements to adjoining sidewalks to meet Americans with Disabilities Act (ADA) requirements. Segment includes: Beacon Light Road, State Highway 16 to Ballentyne Lane.

Funding S	ource STBG-	ТМА	Pro	gram L	ocal Hwy - Tra	agement	Local Match 7.34%		
Cost Year*	Preliminary Engineering	Preliminary Engineering Consulting	Right-of-Way	Utilities	Construction Engineering	Construction	Total	Federal Share	Local Share
2021	0	-197	0	0	0	0	-197	-183	-14
2023	0	0	0	0	306	2,045	2,351	2,178	173
Fund Totals:	\$0	(\$197)	\$0	\$0	\$306	\$2,045	\$2,154	\$1,996	\$158

## Roadway and ADA Improvements, Part 2, Boise Area – FY2026

Regionally Significant: ✓ Inflated **TIP Achievement:** 

Key #: 22391

Requesting Agency: ACHD

Project Year: 2026

**Total Previous Allocations: \$0** Total Programmed Budget: \$2,419 Total Cost (Prev. + Prog.): \$2,419

**Project Description** 

Supplement the local pavement preservation program to complete pavement improvements on federal-aid roadways in the Boise Urbanized Area. Work includes improvements to adjoining sidewalks to meet Americans with Disabilities Act (ADA) requirements. Segments will be determined prior to the obligation in the design year.

<b>Funding So</b>	ource STBG-	TMA	Pro	gram L	ocal Hwy - Tra	nsportation Mar	agement	Local Match 7.3	34%
Cost Year*	Preliminary Engineering	Preliminary Engineering Consulting	Right-of-Way	Utilities	Construction Engineering	Construction	Total	Federal Share	Local Share
2024	9	210	0	0	0	0	219	203	16
2026	0	0	0	0	286	1,914	2,200	2,039	161
Fund Totals:	\$9	\$210	\$0	\$0	\$286	\$1,914	\$2,419	\$2,241	\$178



### Roadway and ADA Improvements, Part 2, Boise Area – FY2027

Regionally Significant: Inflated Inflated Inflated IIP Achievement:

Key #: 22817

Requesting Agency: ACHD

Project Year: 2027

Total Previous Allocations: \$0
Total Programmed Budget: \$2,410
Total Cost (Prev. + Prog.): \$2,410

#### **Project Description**



<b>Funding So</b>	ource STBG-	TMA	Pro	gram L	ocal Hwy - Tra	nsportation Mar	nagement	Local Match 7.34%		
Cost Year*	Preliminary Engineering	Preliminary Engineering Consulting	Right-of-Way	Utilities	Construction Engineering	Construction	Total	Federal Share	Local Share	
2025	9	211	0	0	0	0	220	204	16	
PD	0	0	0	0	286	1,904	2,190	2,029	161	
Fund Totals:	\$9	\$211	\$0	\$0	\$286	\$1,904	\$2,410	\$2,233	\$177	

Pavement

Safety

## Roadway and ADA Improvements, Part 3, Boise Area - FY2023

Regionally Significant: Inflated <u>TIP Achievement:</u>

Key #: 20080 Requesting Agency: ACHD

Project Year: 2023

Total Previous Allocations: \$80 Total Programmed Budget: \$306 Total Cost (Prev. + Prog.): \$386

#### **Project Description**

Supplement the local pavement preservation program to complete pavement improvements on federal-aid roadways in the Boise Urbanized Area. Work includes improvements to adjoining sidewalks to meet Americans with Disabilities Act (ADA) requirements. Segments include: Idaho Street, 16th Street to Broadway Avenue; 16th Street, Front Street to State Street; Bannock Street, 16th Street to 15th Street and 9th to 2nd; and 15th Street, Front Street to State Street.

Funding S	ource Local I	Participating	Pro	gram H	wy - Local Par	Local Match 100.00%			
Cost Year*	Preliminary Engineering	Preliminary Engineering Consulting	Right-of-Way	Utilities	Construction Engineering	Construction	Total	Federal Share	Local Share
2023	0	0	0	0	0	306	306	0	306
Fund Totals:	\$0	\$0	\$0	\$0	\$0	\$306	\$306	\$0	\$306



### Roadway and ADA Improvements, Part 3, Boise Area - FY2024

Regionally Significant: ✓ Inflated **TIP Achievement:** 

Key #: 20683

Safety

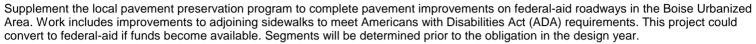
Requesting Agency: ACHD Project Year: 2024

Pavement

**Total Previous Allocations: \$0 Total Programmed Budget: \$387** 

Total Cost (Prev. + Prog.): \$387

**Project Description** 



<b>Funding So</b>	Funding Source Local Participating			gram H	wy - Local Par	tnerships	Local Match 100.00%		
Cost Year*	Preliminary Engineering	Preliminary Engineering Consulting	Right-of-Way	Utilities	Construction Engineering	Construction	Total	Federal Share	Local Share
2022	5	76	0	0	0	0	81	0	81
2024	0	0	0	0	0	306	306	0	306
Fund Totals:	\$5	\$76	\$0	\$0	\$0	\$306	\$387	\$0	\$387

## Roadway and ADA Improvements, Part 3, Boise Area - FY2025

Regionally Significant: ✓ Inflated **TIP Achievement:** 

Key #: 21902

Safety

Requesting Agency: ACHD

Pavement

Project Year: 2025

**Total Previous Allocations: \$0 Total Programmed Budget: \$387** Total Cost (Prev. + Prog.): \$387

**Project Description** 

Supplement the local pavement preservation program to complete pavement improvements on federal-aid roadways in the Boise Urbanized Area. Work includes improvements to adjoining sidewalks to meet Americans with Disabilities Act (ADA) requirements. This project could convert to federal-aid if funds become available. Segments will be determined prior to the obligation in the design year.

<b>Funding So</b>	ource Local F	Participating	Pro	gram H	wy - Local Part	tnerships	Local Match 100.00%		
Cost Year*	Preliminary Engineering	Preliminary Engineering Consulting	Right-of-Way	Utilities	Construction Engineering	Construction	Total	Federal Share	Local Share
2023	5	76	0	0	0	0	81	0	81
2025	0	0	0	0	0	306	306	0	306
Fund Totals:	\$5	\$76	\$0	\$0	\$0	\$306	\$387	\$0	\$387



### Roadway and ADA Improvements, Part 3, Boise Area - FY2026

Regionally Significant: ✓ Inflated **TIP Achievement:** 

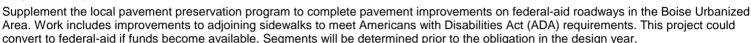
Key #: 22392

Requesting Agency: ACHD

Project Year: 2026

**Total Previous Allocations: \$0 Total Programmed Budget: \$387** Total Cost (Prev. + Prog.): \$387





Funding S	ource Local F	Participating	Pro	gram H	wy - Local Par	Local Match 100.00%			
Cost Year*	Preliminary Engineering	Preliminary Engineering Consulting	Right-of-Way	Utilities	Construction Engineering	Construction	Total	Federal Share	Local Share
2024	5	76	0	0	0	0	81	0	81
2026	0	0	0	0	0	306	306	0	306
Fund Totals:	\$5	\$76	\$0	\$0	\$0	\$306	\$387	\$0	\$387

## Roadway and ADA Improvements, Part 3, Boise Area – FY2027

Regionally Significant: ✓ Inflated **TIP Achievement:** 

Key #: 22927

Requesting Agency: ACHD

Project Year: 2027

**Total Previous Allocations: \$0 Total Programmed Budget: \$387** Total Cost (Prev. + Prog.): \$387

**Project Description** 

Supplement the local pavement preservation program to complete pavement improvements on federal-aid roadways in the Boise Urbanized Area. Work includes improvements to adjoining sidewalks to meet American's with Disabilities Act (ADA) requirements. This project could convert to federal-aid if funds become available. Segments will be determined prior to the obligation in the the design year.

Funding S	ource Local I	Participating	Pro	gram H	wy - Local Par	tnerships	Local Match 100.00%			
Cost Year*	Preliminary Engineering	Preliminary Engineering Consulting	Right-of-Way	Utilities	Construction Engineering	Construction	Total	Federal Share	Local Share	
2025	5	76	0	0	0	0	81	0	81	
2027	0	0	0	0	0	306	306	0	306	
Fund Totals:	\$5	\$76	\$0	\$0	\$0	\$306	\$387	\$0	\$387	



## SH-16, Franklin Road to Ustick Road, Canyon County

Regionally Significant: 🗹

Inflated

**TIP Achievement:** 

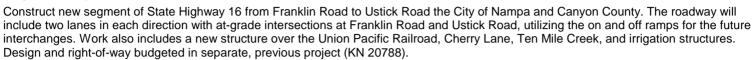
Key #: 23409

System Performance

Requesting Agency: ITD Project Year: 2022

Total Previous Allocations: \$0
Total Programmed Budget: \$55,500
Total Cost (Prev. + Prog.): \$55,500

#### **Project Description**



Funding S	ource TECM		Pro	gram S	apacity)	Local Match 100.00%			
Cost Year*	Preliminary Engineering	Preliminary Engineering Consulting	Right-of-Way	Utilities	Construction Engineering	Construction	Total	Federal Share	Local Share
2022	0	0	0	0	5,500	50,000	55,500	0	55,500
Fund Totals:	\$0	\$0	\$0	\$0	\$5,500	\$50,000	\$55,500	\$0	\$55,500

### SH-16, I-84 to Franklin Road, Nampa

Regionally Significant: <a></a>

Inflated

TIP Achievement:

System Performance

Key #: 23410

Requesting Agency: ITD Project Year: 2022

Total Previous Allocations: \$0
Total Programmed Budget: \$60,500
Total Cost (Prev. + Prog.): \$60,500

#### **Project Description**

Construct new segment of State Highway 16 from Interstate 84 to Franklin Road in the City of Nampa. Improvements include a new interchange across Interstate 84 with on and off ramps from Interstate 84 to Franklin Road and on to State Highway 16. Design and right-of-way budgeted in separate, previous project (KN 20788).

Funding So	ource TECM		Pro	Program State Hwy - Safety & Capacity (Capacity) Local Match 100.00%						
Cost Year*	Preliminary Engineering	Preliminary Engineering Consulting	Right-of-Way	Utilities	Construction Engineering	Construction	Total	Federal Share	Local Share	
2022	0	0	0	0	5,500	55,000	60,500	0	60,500	
Fund Totals:	\$0	\$0	\$0	\$0	\$5,500	\$55,000	\$60,500	\$0	\$60,500	



Ustick Road

## SH-16, I-84 to US 20/26 and SH-44, Ada and Canyon Counties

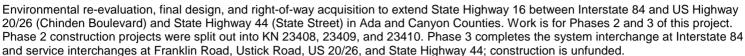
✓ Inflated Regionally Significant: **TIP Achievement:** 


Key #: 20788

Requesting Agency: ITD Project Year: 2019-2021

Total Previous Allocations: \$125,140 Total Programmed Budget: \$23,291 Total Cost (Prev. + Prog.): \$148,431

#### **Project Description**





Funding So	Funding Source State			gram H	tion	Local Match 100.00%			
Cost Year*	Preliminary Engineering	Preliminary Engineering Consulting	Right-of-Way	Utilities	Construction Engineering	Construction	Total	Federal Share	Local Share
2021	100	17,281	-1,790	50	0	0	15,641	0	15,641
Fund Totals:	\$100	\$17,281	(\$1,790)	\$50	\$0	\$0	\$15,641	\$0	\$15,641

## SH-16, Phyllis Canal Bridge & South STG

Regionally Significant: ✓ Inflated **TIP Achievement:** Key #: 12917

Requesting Agency: ITD

**Project Year:** 

**Total Previous Allocations: \$13,105 Total Programmed Budget: \$391** Total Cost (Prev. + Prog.): \$13,496

**Project Description** 

SH 16, SH 44 (State Street) to US 20/26 (Chinden Boulevard) River Crossing. This project includes a bridge over the Phyllis Canal and the South Phase.

Bridge

<b>Funding S</b>	ource STBG-	State	Pro	gram S	tate Hwy - Res	Local Match 7.34%			
Cost Year*	Preliminary Engineering	Preliminary Engineering Consulting	Right-of-Way	Utilities	Construction Engineering	Construction	Total	Federal Share	Local Share
2021	0	0	0	0	0	391	391	362	29
Fund Totals:	\$0	\$0	\$0	\$0	\$0	\$391	\$391	\$362	\$29



### SH-16. Ustick Road to US20/26 and SH-44. Ada County

Inflated Regionally Significant: **TIP Achievement:** Key #: 23408

System Performance

Requesting Agency: ITD Project Year: 2022

**Total Previous Allocations: \$0** Total Programmed Budget: \$55.500 Total Cost (Prev. + Prog.): \$55,500





Funding S	ource TECM	Local Match							
Cost Year*	Preliminary Engineering	Preliminary Engineering Consulting	Right-of-Way	Utilities	Construction Engineering	Construction	Total	Federal Share	Local Share
2022	0	0	0	0	5,500	50,000	55,500	55,500	0
Fund Totals:	\$0	\$0	\$0	\$0	\$5,500	\$50,000	\$55,500	\$55,500	\$0

### SH-21, Technology Way to Surprise Way, Boise

Regionally Significant: ✓ Inflated **TIP Achievement:** 

Key #: 20428 Safety

Requesting Agency: ITD Project Year: 2022

**Total Previous Allocations: \$0 Total Programmed Budget: \$4,332** Total Cost (Prev. + Prog.): \$4,332

#### **Project Description**

Widen State Highway 21 from Technology Way (near Micron) to Surprise Way (just west of the Boise River Bridge) in the City of Boise. The project includes two 12-foot travel lanes, a continuous 14-foot center turn lane, and two 6-foot shoulders.

Funding So	Funding Source HB132 and HB312			gram S	Local Match 100.00%				
Cost Year*	Preliminary Engineering	Preliminary Engineering Consulting	Right-of-Way	Utilities	Construction Engineering	Construction	Total	Federal Share	Local Share
2021	146	4	0	0	0	0	150	0	150
2022	0	0	0	0	612	3,570	4,182	0	4,182
Fund Totals:	\$146	\$4	\$0	\$0	\$612	\$3,570	\$4,332	\$0	\$4,332



#### SH-44 (State Street) and SH-55 (Eagle Road) Intersection Improvements, Eagle

Regionally Significant:

✓ Inflated

**TIP Achievement:** 

Key #: 13476

Safety

Requesting Agency: ITD

**NHS-LOTTR** 

Project Year: 2021

**Total Previous Allocations: \$1,376 Total Programmed Budget: \$8.527** Total Cost (Prev. + Prog.): \$9,903

#### **Project Description**

Expand the current intersection configuration to increase capacity, as well as remove all four existing free-flowing right-turn lanes at State Highway 44 (State Street) and State Highway 55 (Eagle Road) in the City of Eagle. Work includes pavement widening and resurfacing, installation of raised medians, signage and striping improvements, pedestrian access, signalization, Intelligent Transportation System improvements, and localized drainage improvements.

Funding So	ource State		Pro	gram S	tate Hwy - Safe	Capacity)	Local Match 100.00%		
Cost Year*	Preliminary Engineering	Preliminary Engineering Consulting	Right-of-Way	Utilities	Construction Engineering	Construction	Total	Federal Share	Local Share
2021	-70	-1,091	-215	0	0	0	-1,376	0	-1,376
2022	82	1,083	197	0	1,797	6,744	9,903	0	9,903
Fund Totals:	\$12	(\$8)	(\$18)	\$0	\$1,797	\$6,744	\$8,527	\$0	\$8,527

#### SH-44 (State Street), Palmer Lane Intersection Improvements, Star

Regionally Significant: Inflated **TIP Achievement:** 

Key #: 22718

Requesting Agency: Private Developer

Project Year: 2027

**Total Previous Allocations: \$0 Total Programmed Budget: \$850** Total Cost (Prev. + Prog.): \$850

**Project Description** 

Install a traffic signal at the State Highway 44 (State Street) and Palmer Lane intersection in the City of Star to improve safety and mobility.

<b>Funding So</b>	ource Local (	(Regionally Si		Local Match 100.00%					
Cost Year*	Preliminary Engineering	Preliminary Engineering Consulting	Right-of-Way	Utilities	Construction Engineering	Construction	Total	Federal Share	Local Share
2021	70	0	0	0	0	0	70	0	70
2027	0	0	0	0	85	695	780	0	780
Fund Totals:	\$70	\$0	\$0	\$0	\$85	\$695	\$850	\$0	\$850



# SH-44 (State Street), SH-16 to Linder Road, Ada County

Regionally Significant:

✓ Inflated

**TIP Achievement:** 

Key #: 20266

NHS-LOTTR

Requesting Agency: ITD

Safety

Project Year: 2023

**Total Previous Allocations: \$463 Total Programmed Budget: \$8.760** Total Cost (Prev. + Prog.): \$9,223



Add an additional westbound and eastboud lane to improve congestion and reduce crashes along State Highway 44 (State Street), from State Highway 16 to Linder Road near the City of Eagle.

Funding S	ource TECM		Pro	gram S	tate Hwy - Safe	Capacity)	Local Match 100.00%		
Cost Year*	Preliminary Engineering	Preliminary Engineering Consulting	Right-of-Way	Utilities	Construction Engineering	Construction	Total	Federal Share	Local Share
2021	0	90	0	0	0	0	90	0	90
2023	0	0	0	0	765	7,905	8,670	0	8,670
Fund Totals:	\$0	\$90	\$0	\$0	\$765	\$7,905	\$8,760	\$0	\$8,760

# SH-44 (State Street), Star Road to SH-16, Ada County

Regionally Significant:

✓ Inflated

**TIP Achievement:** 

Key #: 20574

Safety

Requesting Agency: ITD

Pavement

Project Year: 2024

**Total Previous Allocations: \$1.400** 

**NHS-LOTTR** 

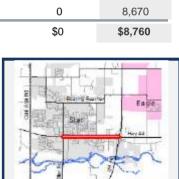
**Total Programmed Budget: \$11,836** 

Total Cost (Prev. + Prog.): \$13,236

#### **Project Description**

Widen State Highway 44 (State Street) from Star Road to State Highway 16 in Ada County. An additional lane in both directions will alleviate congestion issues and improve safety.

Funding So	ource TECM		Pro	Local Match 10	0.00%				
Cost Year*	Preliminary Engineering	Preliminary Engineering Consulting	Right-of-Way	Utilities	Construction Engineering	Construction	Total	Federal Share	Local Share
2021	61	0	1,000	0	0	0	1,061	0	1,061
2024	0	0	0	0	704	10,071	10,775	0	10,775
Fund Totals:	\$61	\$0	\$1,000	\$0	\$704	\$10,071	\$11,836	\$0	\$11,836



#### SH-44, Junction I-84 to Plummer Road in Star, Canyon County

Inflated Regionally Significant: **TIP Achievement:** 

Key #: 13463

Requesting Agency: ITD Project Year: 2016

**Total Previous Allocations: \$6,684** Total Programmed Budget: \$100 Total Cost (Prev. + Prog.): \$6,784



To rehabilitate State Highway 44 from Interstate 84 in Canyon County to Plummer Road in the City of Star. The project will extend the service life of the roadway and improve the riding surface. Other improvements include: guardrail replacement, ensuring accessibility for people with disabilities at intersections, and replacing two failing culverts.

<b>Funding S</b>	ource STBG-	State	Pro	gram S	tate Hwy - Res	Local Match 7.34%			
Cost Year*	Preliminary Engineering	Preliminary Engineering Consulting	Right-of-Way	Utilities	Construction Engineering	Construction	Total	Federal Share	Local Share
2021	0	0	0	0	50	50	100	93	7
Fund Totals:	\$0	\$0	\$0	\$0	\$50	\$50	\$100	\$93	\$7

# SH-45 and Locust Lane Intersection, Nampa

Regionally Significant: ✓ Inflated **TIP Achievement:** 

Key #: 22717

Requesting Agency: ITD Project Year: 2027

**Total Previous Allocations: \$0** Total Programmed Budget: \$2,741 Total Cost (Prev. + Prog.): \$2,741

#### **Project Description**

Totals:

Install a traf	Install a traffic signal at State Highway 45 and Locust Lane in the City of Nampa to improve safety.											
Funding So	ource State		Pro	gram S	tate Hwy - Safe	ety & Capacity (0	Capacity)	Local Match 10	0.00%			
Cost Year*	Preliminary Engineering	Preliminary Engineering Consulting	Right-of-Way Utilities Construction Construction Total Federal Share Local Share Engineering									
2021	20	0	0	0	0	0	20	0	20			
2022	150	0	0	0	0	0	150	0	150			
2023	0	0	150	0	0	0	150	0	150			
2027	0	0	0	0	204	1,585	1,789	0	1,789			
Fund	\$170	\$0	\$150	\$0	\$204	\$1 585	\$2 109	\$0	\$2 109			

Funding S	ource Local I	Participating	Pro	gram H	wy - Local Par	Local Match 100.00%			
Cost Year*	Preliminary Engineering	Preliminary Engineering Consulting	Right-of-Way	Utilities	Construction Engineering	Construction	Total	Federal Share	Local Share
2023	0	0	632	0	0	0	632	0	632
Fund Totals:	\$0	\$0	\$632	\$0	\$0	\$0	\$632	\$0	\$632



#### SH-45, SH-78 to Deer Flat Road, Canyon and Owyhee Counties

✓ Inflated Regionally Significant: **TIP Achievement:** 

Key #: 21849

Requesting Agency: ITD

Pavement

Project Year: 2025

**Total Previous Allocations: \$520 Total Programmed Budget: \$9.637** Total Cost (Prev. + Prog.): \$10,157



#### **Project Description**

Reconstruct State Highway 45 from the junction of State Highway 78, just across the Snake River in Owyhee County, to Melba Road in Canyon County. Work also includes a mill and inlay treatment on State Highway 45 from Melba Road to Deer Flat Road. These treatments will rebuild the structural capacity of the pavement. (82% Canyon County and 17% Owyhee County)

Funding So	ource NHPP		Pro	gram S	tate Hwy - Res	toration	Local Match 7.34%			
Cost Year*	Preliminary Engineering	Preliminary Engineering Consulting	Right-of-Way	Utilities	Construction Engineering	Construction	Total	Federal Share	Local Share	
2021	-131	69	0	0	0	0	-62	-57	-5	
2022	0	0	0	0	271	9,428	9,699	8,987	712	
Fund Totals:	(\$131)	\$69	\$0	\$0	\$271	\$9,428	\$9,637	\$8,930	\$707	

#### SH-55 (Eagle Road), I-84 to SH-44, Meridian to Eagle

Regionally Significant: ✓ Inflated **TIP Achievement:** 

Key #: 22665

Requesting Agency: ITD Project Year: 2027

**Total Previous Allocations: \$0 Total Programmed Budget: \$10,035** Total Cost (Prev. + Prog.): \$10,035

#### **Project Description**

Rehabilitate the pavement on State Highway 55 (Eagle Road), from Interstate 84 in the City of Meridian to State Highway 44 (State Street) in the City of Eagle, to improve ride quality and extend pavement life.

<b>Funding So</b>	ource NHPP		Pro	gram S	tate Hwy - Res	toration	Local Match 7.34%			
Cost Year*	Preliminary Engineering	Preliminary Engineering Consulting	Right-of-Way	Utilities	Construction Engineering	Construction	Total	Federal Share	Local Share	
2021	50	700	0	0	0	0	750	695	55	
2022	0	0	0	0	1,125	8,160	9,285	8,603	682	
Fund Totals:	\$50	\$700	\$0	\$0	\$1,125	\$8,160	\$10,035	\$9,298	\$737	



#### SH-55 (Eagle Road), Meridian Towne Center, Meridian

Regionally Significant:

Inflated

**TIP Achievement:** 

Key #: 13349

**NHS-LOTTR** 

Safety

Requesting Agency: Private Developer

Project Year: 2021

**Total Previous Allocations: \$176** 

Total Programmed Budget: \$5.300

Total Cost (Prev. + Prog.): \$5,476 **Project Description** 

Funding S	ource STAR		Pro	gram H	wy - Local Par	tnerships		Local Match 10	0.00%
Cost Year*	Preliminary Engineering	Preliminary Engineering Consulting	Right-of-Way	Utilities	Construction Engineering	Construction	Total	Federal Share	Local Share
2021	0	0	0	0	300	5,000	5,300	0	5,300
Fund Totals:	\$0	\$0	\$0	\$0	\$300	\$5,000	\$5,300	\$0	\$5,300

Add one lane southbound from River Valley Street to Franklin Road in the City of Meridian. The project will be constructed by the developer

of the Meridian Towne Center shopping center (The Village at Meridian) using State Tax Anticipated Revenue (STAR) financing.

#### SH-55 (Karcher Road), 10th Avenue to Middleton Road, Construction, Canyon

Regionally Significant:

✓ Inflated

**TIP Achievement:** 

Key#: 23184

System Performance

Requesting Agency: ITD

Safety

Project Year: 2027

**Total Previous Allocations: \$0** Total Programmed Budget: \$39,270 Total Cost (Prev. + Prog.): \$39,270



Widen State Highway 55 (Karcher Road) from 10th Avenue to Middleton Road in Canyon County to improve safety and mobility. Project includes intelligent transportation system improvements (ITS). Design and right-of-way for Farmway Road to Middleton Road is shown under Key Number 22715.

Funding S	ource State		Pro	gram S	tate Hwy - Safe	Capacity)	Local Match 100.00%		
Cost Year*	Preliminary Engineering	Preliminary Engineering Consulting	Right-of-Way	Utilities	Construction Engineering	Construction	Total	Federal Share	Local Share
2027	0	0	0	0	3,570	35,700	39,270	0	39,270
Fund Totals:	\$0	\$0	\$0	\$0	\$3,570	\$35,700	\$39,270	\$0	\$39,270



#### SH-55 (Karcher Road), Farmway Road to Middleton Road, Canyon

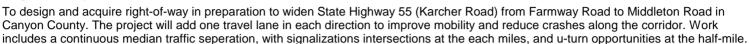
✓ Inflated Regionally Significant: **TIP Achievement:** 

Key #: 22715

Requesting Agency: ITD Project Year: 2027

**Total Previous Allocations: \$0** Total Programmed Budget: \$42.840 Total Cost (Prev. + Prog.): \$42,840

**Project Description** 



Funding S	ource State		Pro	gram S	tate Hwy - Safe	ety & Capacity (C	apacity)	ty) Local Match 100.00%		
Cost Year*	Preliminary Engineering	Preliminary Engineering Consulting	Right-of-Way	Utilities	Construction Engineering	Construction	Total	Federal Share	Local Share	
2022	1,020	10,200	0	0	0	0	11,220	0	11,220	
2023	0	0	26,520	0	0	0	26,520	0	26,520	
2024	0	0	5,100	0	0	0	5,100	0	5,100	
Fund Totals:	\$1,020	\$10,200	\$31,620	\$0	\$0	\$0	\$42,840	\$0	\$42,840	

#### SH-55 (Karcher Road), Indiana Avenue to Middleton Road, Design, Canyon

Regionally Significant: ✓ Inflated **TIP Achievement:** 

Kev#: 21867

Requesting Agency: ITD

Project Year: 2025

**Total Previous Allocations: \$0** Total Programmed Budget: \$2 Total Cost (Prev. + Prog.): \$2

**Project Description** 

Pavement NHS-LOTTR

Safety



Widen State Highway 55 (Karcher Road) from Indiana Avenue to Lake Avenue to Middleton Road in the Cities of Caldwell and Nampa. The project will add one travel lane in each direction to improve mobility and reduce crashes along the corridor. Construction is shown under Key Number 22715.

<b>Funding So</b>	ource TECM		Pro	gram S	tate Hwy - Safe	apacity)	Local Match 100.00%		
Cost Year*	Preliminary Engineering	Preliminary Engineering Consulting	Right-of-Way	Utilities	Construction Engineering	Construction	Total	Federal Share	Local Share
2021	2	0	0	0	0	0	2	0	2
Fund Totals:	\$2	\$0	\$0	\$0	\$0	\$0	\$2	\$0	\$2

# SH-55, Pear Lane to Farmway Road, Canyon County

Inflated Regionally Significant: **TIP Achievement:** Key #: 23335 Asset Management

Requesting Agency: ITD

**Project Year:** 

**Total Previous Allocations: \$0** Total Programmed Budget: \$15,000 Total Cost (Prev. + Prog.): \$15,000

#### **Project Description**

Preliminary engineering and right-of-way acquisition to improve safety and mobility on SH-55 by widening the corridor from two lanes to five lanes (two through lanes each direction and a center turn lane) from Pear Lane to Indiana Avenue in Canyon County. Construction is currently unfunded.

Funding S	ource State		Pro	gram S	tate Hwy - Pav	ement Preservat	ion	Local Match 100.00%		
Cost Year*	Preliminary Engineering	Preliminary Engineering Consulting	Right-of-Way	Utilities	Construction Engineering	Construction	Total	Federal Share	Local Share	
2025	0	5,000	0	0	0	0	5,000	0	5,000	
2026	0	0	10,000	0	0	0	10,000	0	10,000	
Fund Totals:	\$0	\$5,000	\$10,000	\$0	\$0	\$0	\$15,000	\$0	\$15,000	

#### SH-55, SH-44 (State Street) to Payette River Bridge, Rehabilitation

Regionally Significant: ✓ Inflated **TIP Achievement:** Key #: 20506

Requesting Agency: ITD Project Year: 2023

**Total Previous Allocations: \$200** Total Programmed Budget: \$11,744 Total Cost (Prev. + Prog.): \$11,944

#### **Project Description**

Rehabilitate approximately 18 miles of pavement on State Highway 55 from State Highway 44 (State Street) to the Payette River Bridge in Ada and Boise Counties. (45% Ada County and 55% Boise County)

Pavement

Funding S	ource NHPP		Pro	gram S	tate Hwy - Res	toration		Local Match 7.34%			
Cost Year*	Preliminary Engineering	Preliminary Engineering Consulting	Right-of-Way	Utilities	Construction Engineering	Construction	Total	Federal Share	Local Share		
2023	0	0	0	0	920	10,824	11,744	10,882	862		
Fund Totals:	\$0	\$0	\$0	\$0	\$920	\$10,824	\$11,744	\$10,882	\$862		



# SH-55, Snake River Bridge, Marsing

Regionally Significant: Inflated Inflated TIP Achievement:

Key #: 13387

Requesting Agency: ITD Project Year: 2019-2020

Total Previous Allocations: \$17,964
Total Programmed Budget: \$115
Total Cost (Prev. + Prog.): \$18,079

**Project Description** 

Replace bridge on State Highway 55 over the Snake River near the City of Marsing. (69% Canyon County and 31% Owyhee County).

Funding S	ource HB132	and HB312	Pro	gram S	tate Hwy - Brid	ge Restoration	Local Match 100.00%			
Cost Year*	Preliminary Engineering	Preliminary Engineering Consulting	Right-of-Way	Utilities	Construction Engineering	Construction	Total	Federal Share	Local Share	
2021	0	20	5	0	95	-5	115	0	115	
Fund Totals:	\$0	\$20	\$5	\$0	\$95	(\$5)	\$115	\$0	\$115	

#### SH-69, Pavement Preservation, Kuna to Meridian

Regionally Significant: Inflated IIP Achievement:

Key #: 22699

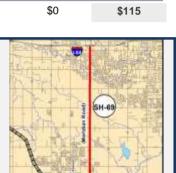
Requesting Agency: ITD Project Year: 2027

Total Previous Allocations: \$0 Total Programmed Budget: \$2,593 Total Cost (Prev. + Prog.): \$2,593

**Project Description** 

Sealcoat the pavement surface on State Highway 69 (Meridian Road), from Orchard Avenue in the City of Kuna to Interstate 84 in the City of Meridian, to improve ride quality and extend the pavement lifespan.

<b>Funding So</b>	ource STBG-	State	Pro	gram S	tate Hwy - Pav	ement Preserva	tion	Local Match 7.34%		
Cost Year*	Preliminary Engineering	Preliminary Engineering Consulting	Right-of-Way	Utilities	Construction Engineering	Construction	Total	Federal Share	Local Share	
2022	92	0	0	0	0	0	92	85	7	
2027	0	0	0	0	184	2,317	2,501	2,317	184	
Fund Totals:	\$92	\$0	\$0	\$0	\$184	\$2,317	\$2,593	\$2,403	\$190	



Symms Rd

SH-55

#### South 4th Avenue, Indian Creek Bridge, Caldwell

Regionally Significant: Inflated Inflated IIP Achievement:

Key #: 22593

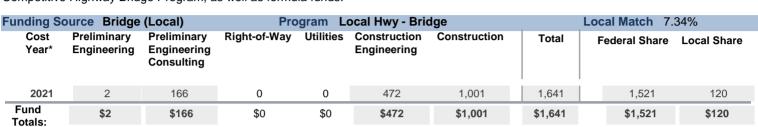
Requesting Agency: City of Caldwell

Project Year: 2021

Total Previous Allocations: \$278
Total Programmed Budget: \$2,540
Total Cost (Prev. + Prog.): \$2,818

**Project Description** 

Improve bridge on South 4th Avenue over Indian Creek in the City of Caldwell. The bridge is in poor condition. Funds will come from the Competitive Highway Bridge Program, as well as formula funds.



Funding S	ource Bridge	(Discretionar	ry) Pro	gram B	ridge - Discret	ionary	Local Match 7.34%			
Cost Year*	Preliminary Engineering	Preliminary Engineering Consulting	Right-of-Way	Utilities	Construction Engineering	Construction	Total	Federal Share	Local Share	
2021	0	0	0	0	0	899	899	833	66	
Fund Totals:	\$0	\$0	\$0	\$0	\$0	\$899	\$899	\$833	\$66	

#### South Cemetery Road, Highland Drive to Willow Creek, Middleton

Regionally Significant: Inflated IIP Achievement:

Key #: 12048

Requesting Agency: City of Middleton

Project Year: 2021

Total Previous Allocations: \$762
Total Programmed Budget: \$3,921
Total Cost (Prev. + Prog.): \$4,683

**Project Description** 

Construct a new 0.284 mile roadway segment linking State Highway 44 and Middleton Road by way of Highland Drive and Sawtooth Lake Drive in the City of Middleton.

Funding So	ource STBG-	U	Pro	gram L	ocal Hwy - Urb	an	Local Match 7.34%			
Cost Year*	Preliminary Engineering	Preliminary Engineering Consulting	Right-of-Way	Utilities	Construction Engineering	Construction	Total	Federal Share	Local Share	
2021	12	28	0	0	456	3,425	3,921	3,633	288	
Fund Totals:	\$12	\$28	\$0	\$0	\$456	\$3,425	\$3,921	\$3,633	\$288	



ES Implot Blvd

#### SR2S, VRT, Ada County - FY2021 and FY2022

Regionally Significant: Inflated IIP Achievement:

**Key #: 20245** Safety

Requesting Agency: Valley Regional Transit

Project Year: 2021-2022 Total Previous Allocations: \$0 Total Programmed Budget: \$344 Total Cost (Prev. + Prog.): \$344



**Project Description** 

Support up to three full-time staff for Safe Routes to Schools (SR2S) coordination serving school in Ada County with a focus on the Boise and West Ada School Districts for service years FY2021 and FY2022.

<b>Funding S</b>	ource TAP-TI	MA	Pro	gram L	ocal Hwy - Tra	nsportation Alte	ernatives	Local Match 7.34%		
Cost Year*	Preliminary Engineering	Preliminary Engineering Consulting	Right-of-Way	Utilities	Construction Engineering	Construction	Total	Federal Share	Local Share	
2021	0	0	0	0	0	288	288	267	21	
Fund Totals:	\$0	\$0	\$0	\$0	\$0	\$288	\$288	\$267	\$21	
<b>Funding S</b>	ource STBG-	ТМА	Pro	gram L	ocal Hwy - Tra	nsportation Alte	ernatives	Local Match 7.3	34%	
Cost	Preliminary	Preliminary	Right-of-Way	Utilities	Construction	Construction	Total	Federal Share	Local Share	
Year*	Engineering	Engineering Consulting			Engineering					
Year <sup>2</sup>	Engineering 0		0	0	Engineering 0	56	56	52	4	

#### SR2S, VRT, Ada County - FY2023

Regionally Significant: Inflated IIP Achievement:

Key #: 20493 Safety

Requesting Agency: Valley Regional Transit

Project Year: 2023

Total Previous Allocations: \$0 Total Programmed Budget: \$171 Total Cost (Prev. + Prog.): \$171

**Project Description** 

Support up to three full-time staff for Safe Routes to School (SR2S) coordination serving schools in Ada County, with a focus on Boise and West Ada School Districts for service year FY2023.

Funding S	ource TAP-TI	MA	Pro	gram Lo	rnatives	Local Match 7.34%			
Cost Year*	Preliminary Engineering	Preliminary Engineering Consulting	Right-of-Way	Utilities	Construction Engineering	Construction	Total	Federal Share	Local Share
2023	0	0	0	0	0	171	171	158	13
Fund Totals:	\$0	\$0	\$0	\$0	\$0	\$171	\$171	\$158	\$13



#### SR2S, VRT, Ada County - FY2024 and FY2025

Regionally Significant: Inflated Inflated IIP Achievement:

**Key #: 21910** Safety

Requesting Agency: Valley Regional Transit

Project Year: 2024-2025 Total Previous Allocations: \$0 Total Programmed Budget: \$405 Total Cost (Prev. + Prog.): \$405



**Project Description** 

Support up to three full-time and one part-time staff for Safe Routes to School (SR2S) coordination serving schools in Ada County, with a focus on the Boise and West Ada School Districts for service years FY2024 and FY2025.

Funding S	ource TAP-TI	MA	Pro	gram L	ocal Hwy - Tra	nsportation Alte	rnatives	ves Local Match 7.34%		
Cost Year*	Preliminary Engineering	Preliminary Engineering Consulting	Right-of-Way	Utilities	Construction Engineering	Construction	Total	Federal Share	Local Share	
2024	0	0	0	0	0	405	405	375	30	
Fund Totals:	\$0	\$0	\$0	\$0	\$0	\$405	\$405	\$375	\$30	

#### SR2S, VRT, Ada County - FY2026

Regionally Significant: Inflated IIP Achievement:

Key #: 22993

Requesting Agency: Valley Regional Transit

Project Year: 2026

Total Previous Allocations: \$0 Total Programmed Budget: \$218 Total Cost (Prev. + Prog.): \$218

Project Description



Support up to three full-time and one part-time staff for Safe Routes to School (SR2S) coordination serving schools in Ada County, with a focus on the Boise and West Ada School Districts for service year FY2026.

Funding S	ource TAP-TI	MA	Pro	gram L	rnatives	Local Match 7.34%			
Cost Year*	Preliminary Engineering	Preliminary Engineering Consulting	Right-of-Way	Utilities	Construction Engineering	Construction	Total	Federal Share	Local Share
2026	0	0	0	0	0	218	218	202	16
Fund Totals:	\$0	\$0	\$0	\$0	\$0	\$218	\$218	\$202	\$16

#### SR2S, VRT, Canyon County - FY2021

Regionally Significant: **TIP Achievement:** 

Key #: 22031 Safety

Requesting Agency: Valley Regional Transit

Project Year: 2021

**Total Previous Allocations: \$0 Total Programmed Budget: \$65** Total Cost (Prev. + Prog.): \$65

**Project Description** 

Provides for Safe Routes to School program personnel, education materials, encouragement incentives, special events, and indirect costs in Canyon County.

Funding S	ource TAP-St	ate	Pro	gram L	ocal Hwy - Trai	nsportation Alte	ernatives	Local Match 7.34%		
Cost Year*	Preliminary Engineering	Preliminary Engineering Consulting	Right-of-Way	Utilities	Construction Engineering	Construction	Total	Federal Share	Local Share	
2021	0	0	0	0	0	65	65	60	5	
Fund Totals:	\$0	\$0	\$0	\$0	\$0	\$65	\$65	\$60	\$5	

#### SR2S, VRT, Canyon County – FY2022

Regionally Significant: Inflated **TIP Achievement:** 

Key #: 22922 Safety

Requesting Agency: Valley Regional Transit

Project Year: 2022

**Total Previous Allocations: \$0 Total Programmed Budget: \$65** Total Cost (Prev. + Prog.): \$65

**Project Description** 

Provides for Safe Routes to School program personnel, education materials, encouragement incentives, special events, and indirect costs in Canyon County.

Funding S	ource TAP-St	ate	Pro	gram L	ocal Hwy - Tra	rnatives	Local Match 7.34%		
Cost Year*	Preliminary Engineering	Preliminary Engineering Consulting	Right-of-Way	Utilities	Construction Engineering	Construction	Total	Federal Share	Local Share
2022	0	0	0	0	0	65	65	60	5
Fund Totals:	\$0	\$0	\$0	\$0	\$0	\$65	\$65	\$60	\$5



Safe Routes to School

# SR2S, VRT, Canyon County - FY2023

Regionally Significant: Inflated <u>TIP Achievement:</u>

**Key #: 22924** Safety

Requesting Agency: Valley Regional Transit

Project Year: 2023

Total Previous Allocations: \$0 Total Programmed Budget: \$65 Total Cost (Prev. + Prog.): \$65



Provides for Safe Routes to School program personnel, education materials, encouragement incentives, special events, and direct costs in Canyon County.

Funding S	ource TAP-St	ate	Pro	gram L	ocal Hwy - Trai	rnatives	Local Match 7.34%		
Cost Year*	Preliminary Engineering	Preliminary Engineering Consulting	Right-of-Way	Utilities	Construction Engineering	Construction	Total	Federal Share	Local Share
2023	0	0	0	0	0	65	65	60	5
Fund Totals:	\$0	\$0	\$0	\$0	\$0	\$65	\$65	\$60	\$5

#### State Street and Collister Drive Intersection, Boise

Regionally Significant: Inflated IIP Achievement:

Key #: 13481

Requesting Agency: ACHD

Project Year: 2018

Total Previous Allocations: \$13,820 Total Programmed Budget: (\$115) Total Cost (Prev. + Prog.): \$13,705

**Project Description** 

Improve the intersection of State Street and Collister Drive in the City of Boise.

Funding S	ource STBG-	TMA	Pro	gram L	ocal Hwy - Trai	agement	Local Match 7.34%		
Cost Year*	Preliminary Engineering	Preliminary Engineering Consulting	Right-of-Way	Utilities	Construction Engineering	Construction	Total	Federal Share	Local Share
2021	0	0	290	0	0	-405	-115	-107	-8
Fund Totals:	\$0	\$0	\$290	\$0	\$0	(\$405)	(\$115)	(\$107)	(\$8)



#### State Street Lighting, 16th Street to 23rd Street, Boise

Regionally Significant: Inflated IIP Achievement:

Key #: 20275

Requesting Agency: ACHD

**Project Year:** 

Total Previous Allocations: \$480 Total Programmed Budget: \$10 Total Cost (Prev. + Prog.): \$490

**Project Description** 

Install street lighting on State Street between 16th Street and 23rd Street in the City of Boise.



Funding S	ource HSIP (I	_ocal)	Pro	gram S	tate Highway -	Safety	Local Match 7.34%			
Cost Year*	Preliminary Engineering	Preliminary Engineering Consulting	Right-of-Way	Utilities	Construction Engineering	Construction	Total	Federal Share	Local Share	
2021	0	0	0	0	10	0	10	9	1	
Fund Totals:	\$0	\$0	\$0	\$0	\$10	\$0	\$10	\$9	\$1	

# Study, Big Data Purchase, COMPASS

Regionally Significant: Inflated IIP Achievement:

Key#: 22394

Requesting Agency: COMPASS

Project Year: 2025

Total Previous Allocations: \$0
Total Programmed Budget: \$150
Total Cost (Prev. + Prog.): \$150

**Project Description** 

Purchase data from vendor(s) to supplement the COMPASS Household Travel Survey data (2021) and census data. The data will be used to update the "external" trip (trip to/from the surrounding counties) rates and characteristics in the regional travel demand model; analyze non-motorized travel; and allow for review of trips, travel time, time of day, and mode to and from sub-areas (smaller than cities) in the region to help refine specific parameters in the regional model.

Funding S	ource STBG-	TMA	Pro	gram L	ocal Hwy - Tra	nsportation Man	agement	Local Match 7.34%		
Cost Year*	Preliminary Engineering	Preliminary Engineering Consulting	Right-of-Way	Utilities	Construction Engineering	Construction	Total	Federal Share	Local Share	
2025	0	150	0	0	0	0	150	139	11	
Fund Totals:	\$0	\$150	\$0	\$0	\$0	\$0	\$150	\$139	\$11	

#### Study, Fiscal Impact Analysis, COMPASS

Regionally Significant: Inflated **TIP Achievement:** 

Key #: 22395

Requesting Agency: COMPASS

Project Year: 2025

**Total Previous Allocations: \$0 Total Programmed Budget: \$60** Total Cost (Prev. + Prog.): \$60



#### **Project Description**

To better implement the goals of Communities in Motion, this project will provide information on the fiscal impact of various growth patterns. Work will update the fiscal impact analysis calculator, develop a web-based interface to help analyze the public costs and revenues of various land use patterns, build an economic model that can be used in the COMPASS development checklist for highlighting the costs of development, and conduct outreach and training for local decision-makers so that fiscal analysis can be used in local land use decisionmaking.

F	unding S	ource STBG-	TMA	Pro	gram L	agement	t Local Match 7.34%			
	Cost Year*	Preliminary Engineering	Preliminary Engineering Consulting	Right-of-Way	Utilities	Construction Engineering	Construction	Total	Federal Share	Local Share
	2025	0	60	0	0	0	0	60	56	4
	Fund Totals:	\$0	\$60	\$0	\$0	\$0	\$0	\$60	\$56	\$4

# Study, I-84, SH-44 to Centennial Way, Caldwell

✓ Inflated Regionally Significant: **TIP Achievement:** 

Key #: 23341 Support

Requesting Agency: ITD

**Project Year:** 

**Total Previous Allocations: \$0** Total Programmed Budget: \$2,142 Total Cost (Prev. + Prog.): \$2,142

**Project Description** 

Corridor study on I-84 from SH-44 (Exit 25) to Centennial Way (Exit 27) in the City of Caldwell to evaluate capacity and safety improvements needed. Design, right-of-way acquisition, and construction projects may be split into separate key numbers when funding is available.

Funding So	ource TECM		Pro	gram S	tate Hwy - Safe	ety & Capacity (S	afety)	Local Match 100.00%		
Cost Year*	Preliminary Engineering	Preliminary Engineering Consulting	Right-of-Way	Utilities	Construction Engineering	Construction	Total	Federal Share	Local Share	
2022	102	2,040	0	0	0	0	2,142	0	2,142	
Fund Totals:	\$102	\$2,040	\$0	\$0	\$0	\$0	\$2,142	\$0	\$2,142	



#### Study, Northside Boulevard, Karcher Road to Birch Lane, NEPA, Nampa

Regionally Significant: <a href="#">Inflated</a> TIP Achievement:</a>

Key #: NAM01

Requesting Agency: City of Nampa

Project Year: 2021

Total Previous Allocations: \$40
Total Programmed Budget: \$250
Total Cost (Prev. + Prog.): \$290



#### **Project Description**

Complete concept and start the National Environmental Policy Act (NEPA) alternatives analysis study to widen Northside Boulevard between Karcher Road and Birch Lane in the City of Nampa. The study includes a possible roundabout at the intersection of Northside Boulevard and Karcher Road and a pathway on the east edge of the roadway. Construction is considered "unfunded."

Funding S	unding Source Local (Regionally Significant) Program Hwy - Local Partnerships Local Match 100.00%											
Cost Year*	Preliminary Engineering	Preliminary Engineering Consulting	Right-of-Way	Utilities	Construction Engineering	Construction	Total	Federal Share	Local Share			
2021	0	250	0	0	0	0	250	0	250			
Fund Totals:	\$0	\$250	\$0	\$0	\$0	\$0	\$250	\$0	\$250			

Support

# Study, SH-44, Junction I-84 in Canyon County to SH-55 in Eagle

Regionally Significant: Inflated IIP Achievement:

Key #: 07827

Requesting Agency: ITD Project Year: 2022

Total Previous Allocations: \$5,506 Total Programmed Budget: \$960 Total Cost (Prev. + Prog.): \$6,466

# Machinery Constitution of the Park Constitutio

#### **Project Description**

Study the SH-44 corridor to recommend possible future improvements from the junction of Interstate 84, north of the City of Caldwell, to State Highway 55 (Eagle Road) in the City of Eagle.

Funding S	ource STBG-	State	Pro	gram H	wy - State Plar	h	Local Match 100.00%		
Cost Year*	Preliminary Engineering	Preliminary Engineering Consulting	Right-of-Way	Utilities	Construction Engineering	Construction	Total	Federal Share	Local Share
2022	0	960	0	0	0	0	960	0	960
Fund Totals:	\$0	\$960	\$0	\$0	\$0	\$0	\$960	\$0	\$960

#### Study, SH-45 Realignment Alternatives Analysis, PEL, Nampa

Regionally Significant: <a href="#">Inflated</a> TIP Achievement:</a>

Key #: 23071

Requesting Agency: City of Nampa

Project Year: 2020-2021 Total Previous Allocations: \$0 Total Programmed Budget: \$405 Total Cost (Prev. + Prog.): \$405



#### **Project Description**

Complete a Planning and Environmental Linkages (PEL) review as a first step to determine possible alternatives to realign State Highway 45 (12th Avenue South) through the City of Nampa from Sheridan Avenue to 1st Street South, with connections to Interstate 84 on Northside Boulevard. Construction is considered "unfunded."

Funding So	funding Source Local (Regionally Significant) Program Hwy - Local Partnerships Local Match 100.00%											
Cost Year*	Preliminary Engineering	Preliminary Engineering Consulting	Right-of-Way	Utilities	Construction Engineering	Construction	Total	Federal Share	Local Share			
2021	5	400	0	0	0	0	405	0	405			
Fund Totals:	\$5	\$400	\$0	\$0	\$0	\$0	\$405	\$0	\$405			

# Study, SH-55, Pear Lane to Middleton Road, Canyon County

Regionally Significant: Inflated TIP Achievement:

Key #: 21906

Requesting Agency: ITD

**Project Year:** 

Total Previous Allocations: \$2,752 Total Programmed Budget: \$20 Total Cost (Prev. + Prog.): \$2,772

# Total St

#### **Project Description**

Evaluate the environmental impacts as a result of widening SH-55 (Karcher Road) from two lanes to five lanes from Pear Lane to Middleton Road in Canyon County south of the City of Nampa.

Funding S	ource TECM		Pro	gram S	tate Hwy - Safe	apacity)	/) Local Match 100.00%		
Cost Year*	Preliminary Engineering	Preliminary Engineering Consulting	Right-of-Way	Utilities	Construction Engineering	Construction	Total	Federal Share	Local Share
2021	0	20	0	0	0	0	20	0	20
Fund Totals:	\$0	\$20	\$0	\$0	\$0	\$0	\$20	\$0	\$20

# Study, Southern Connection to I-84 at SH-16 Interchange, Nampa

Regionally Significant: Inflated <u>TIP Achievement:</u>

Key #: NAM02 Support

Requesting Agency: ITD

Project Year:

Total Previous Allocations: \$0
Total Programmed Budget: \$200
Total Cost (Prev. + Prog.): \$200



#### **Project Description**

Corridor study to determine needs and weigh options for a potential southern connection to the future Interstate 84 Interchange at State Highway 16. A connection to local roads would be between McDermott Road and Robinson Road in the City of Nampa. Community outreach and engagement will be limited to information updates, as no decisions regarding specific design, location, impacts, or mitigation are intended as part of the study.

Funding S	ource Non-Pa		Local Match 7.34%						
Cost Year*	Preliminary Engineering	Preliminary Engineering Consulting	Right-of-Way	Utilities	Construction Engineering	Construction	Total	Federal Share	Local Share
2022	0	200	0	0	0	0	200	185	15
Fund Totals:	\$0	\$200	\$0	\$0	\$0	\$0	\$200	\$185	\$15

#### Study, US 20/26, Junction I-84 to SH-55 (Eagle Road), Caldwell to Boise

Regionally Significant: Inflated IIP Achievement:

Key #: 07826

Requesting Agency: ITD

**Project Year:** 

Total Previous Allocations: \$4,113 Total Programmed Budget: \$1 Total Cost (Prev. + Prog.): \$4,114

#### **Project Description**

Study the US 20/26 corridor to recommend possible future improvements on US 20/26 from the junction of I-84 in the City of Caldwell to SH-55 (Eagle Road) in the City of Boise.

Funding S	ource STP-St	ate	Pro	gram S	tate Hwy - Res	toration	Local Match 7.34%			
Cost Year*	Preliminary Engineering	Preliminary Engineering Consulting	Right-of-Way	Utilities	Construction Engineering	Construction	Total	Federal Share	Local Share	
2021	1	0	0	0	0	0	1	1	0	
Fund Totals:	\$1	\$0	\$0	\$0	\$0	\$0	\$1	\$1	\$0	



#### Ten Mile Road, Victory Road to Overland Road, Meridian

Regionally Significant: <a></a>

Inflated

**TIP Achievement:** 

Key #: RC0299

Pavement

Requesting Agency: ACHD
Project Year: 2022-2023
Total Previous Allocations: \$43

Safety

Total Previous Allocations: \$43
Total Programmed Budget: \$3,137
Total Cost (Prev. + Prog.): \$3,180



**Project Description** 

Widen Ten Mile Road, from Victory Road to Overland Road in the City of Meridian, to five lanes with curb, gutter, sidewalk, and level three bicycle facility.

Funding S	ource Local (	(Regionally Si	Local Match 100.00%						
Cost Year*	Preliminary Engineering	Preliminary Engineering Consulting	Right-of-Way	Utilities	Construction Engineering	Construction	Total	Federal Share	Local Share
2021	0	3	150	0	0	0	153	0	153
2022	0	0	0	4	0	2,830	2,834	0	2,834
2023	0	0	0	0	0	150	150	0	150
Fund Totals:	\$0	\$3	\$150	\$4	\$0	\$2,980	\$3,137	\$0	\$3,137

# Transit - Acquisition of Service, Boise Area, VRT

Regionally Significant: Inflated TIP Achievement:

Key #: 19691

Requesting Agency: Valley Regional Transit

Project Year: 2021-2026 Total Previous Allocations: \$0 Total Programmed Budget: \$2,346 Total Cost (Prev. + Prog.): \$2,346

**Project Description** 

Provide transportation services through local human service organizations who work with the elderly and persons with disabilities in the Boise Urbanized Area. See Valley Regional Transit's Program of Projects for more details.

<b>Funding S</b>	ource FTA 53	310 LU	Pro	gram T	ransit Capital		Local Match 20.00%			
Cost Year*	Preliminary Engineering	Preliminary Engineering Consulting	Right-of-Way	Utilities	Construction Engineering	Construction	Total	Federal Share	Local Share	
2021	0	0	0	0	0	391	391	313	78	
2022	0	0	0	0	0	391	391	313	78	
2023	0	0	0	0	0	391	391	313	78	
2024	0	0	0	0	0	391	391	313	78	
2025	0	0	0	0	0	391	391	313	78	
2026	0	0	0	0	0	391	391	313	78	
Fund Totals:	\$0	\$0	\$0	\$0	\$0	\$2,346	\$2,346	\$1,877	\$469	



# Transit - Acquisition of Service, Canyon County, VRT

Regionally Significant: Inflated Inflated IIP Achievement:

Key #: 19464c

Requesting Agency: Valley Regional Transit

Project Year: 2021-2022
Total Previous Allocations: \$0
Total Programmed Budget: \$126
Total Cost (Prev. + Prog.): \$126



**Project Description** 

Provide transportation services through Valley Regional Transit in rural and urban areas of Ada and Canyon Counties, for services in FY2021 and FY2022. Additional details about this program are included in ITD's programming documents.

Funding S	ource FTA 53	310 R	Pro	gram T	ransit Capital		Local Match 20.00%			
Cost Year*	Preliminary Engineering	Preliminary Engineering Consulting	Right-of-Way	Utilities	Construction Engineering	Construction	Total	Federal Share	Local Share	
2021	0	0	0	0	0	63	63	50	13	
2022	0	0	0	0	0	63	63	50	13	
Fund Totals:	\$0	\$0	\$0	\$0	\$0	\$126	\$126	\$101	\$25	

# Transit - Acquisition of Service, Nampa Area, VRT

Regionally Significant: Inflated Inflated IIP Achievement:

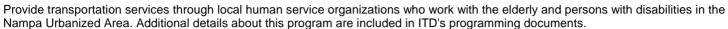
Key #: 19464a

Requesting Agency: Valley Regional Transit

Project Year: 2021-2026

Total Previous Allocations: \$283 Total Programmed Budget: \$2,028 Total Cost (Prev. + Prog.): \$2,311





Funding So	ource FTA 53	10 SU	Pro	gram T	ransit Capital A	ARP 2021	Local Match 20.00%			
Cost Year*	Preliminary Engineering	Preliminary Engineering Consulting	Right-of-Way	Utilities	Construction Engineering	Construction	Total	Federal Share	Local Share	
2022	0	0	0	0	0	45	45	36	9	
Fund Totals:	\$0	\$0	\$0	\$0	\$0	\$45	\$45	\$36	\$9	
<b>Funding So</b>	ource FTA 53	10 SU	Pro	gram T	ransit Capital (	CRRSAA 2021		Local Match 20	.00%	
Cost Year*	Preliminary Engineering	Preliminary Engineering Consulting	Right-of-Way	Utilities	Construction Engineering	Construction	Total	Federal Share	Local Share	
2022	0	0	0	0	0	45	45	36	9	
Fund	\$0	\$0	\$0	\$0	\$0	\$45	\$45	\$36	\$9	

Funding S	ource FTA 53	310 SU	Pro	gram T	ransit Capital		Local Match 20.00%			
Cost Year*	Preliminary Engineering	Preliminary Engineering Consulting	Right-of-Way	Utilities	Construction Engineering	Construction	Total	Federal Share	Local Share	
2021	0	0	0	0	0	323	323	258	65	
2022	0	0	0	0	0	323	323	258	65	
2023	0	0	0	0	0	323	323	258	65	
2024	0	0	0	0	0	323	323	258	65	
2025	0	0	0	0	0	323	323	258	65	
2026	0	0	0	0	0	323	323	258	65	
Fund Totals:	\$0	\$0	\$0	\$0	\$0	\$1,938	\$1,938	\$1,550	\$388	

valleyregionaltransit

# Transit - Fixed Line Service, Rural Areas, TVT

Regionally Significant: Inflated Inflated IIP Achievement:

Key #: 19983

Requesting Agency: Treasure Valley Transit

Project Year: 2021-2022
Total Previous Allocations: \$0
Total Programmed Budget: \$1,600
Total Cost (Prev. + Prog.): \$1,600

# TyT

#### **Project Description**

Fixed line service in rural areas of southwest Idaho, including Ada and Canyon Counties for all groups, including but not limited to, older adults, persons with disabilities, youth, low income, non-drivers, minority groups, veterans, and refugee populations. The project includes required demand response service, as well as administration, operations, preventive maintenance, and capital purchases. Various aspects of the project have different local match rates. The match rate shown is an average of the rates combined. Additional details about this program are included in ITD's programming documents.

<b>Funding S</b>	ource FTA 53	311	Pro	gram Tı	ransit Operatio	ons	Local Match 28.75%			
Cost Year*	Preliminary Engineering	Preliminary Engineering Consulting	Right-of-Way	Utilities	Construction Engineering	Construction	Total	Federal Share	Local Share	
2021	0	0	0	0	0	800	800	570	230	
2022	0	0	0	0	0	800	800	570	230	
Fund Totals:	\$0	\$0	\$0	\$0	\$0	\$1,600	\$1,600	\$1,140	\$460	

# Transit - Fueling Station and Parking Lot, Boise

Regionally Significant: Inflated TIP Achievement:

Key #: 23091

Requesting Agency: Valley Regional Transit

Project Year: 2021

Total Previous Allocations: \$0
Total Programmed Budget: \$2,675
Total Cost (Prev. + Prog.): \$2,675

**Project Description** 

To renovate the compressed natural gas fueling island (installed in 1995) and rehabilitate and expand the parking lot at the Orchard mateinance facilitity in the City of Boise. This project is funded with a nationally-competitive grant for bus and bus facilities.

Funding S	ource FTA 53	39 (b)	Pro	gram Tı	ransit Capital		Local Match 20.00%			
Cost Year*	Preliminary Engineering	Preliminary Engineering Consulting	Right-of-Way	Utilities	Construction Engineering	Construction	Total	Federal Share	Local Share	
2021	0	0	0	0	0	267	267	214	53	
2022	0	0	0	0	0	2,408	2,408	1,926	482	
Fund Totals:	\$0	\$0	\$0	\$0	\$0	\$2,675	\$2,675	\$2,140	\$535	



#### Transit - Nampa Transit-Oriented Development, Design and Property, TVT

Regionally Significant: Inflated Inflated IIP Achievement:

Key #: 19380a

Requesting Agency: Treasure Valley Transit

Project Year: 2020

Total Previous Allocations: \$0 Total Programmed Budget: \$384 Total Cost (Prev. + Prog.): \$384

#### **Project Description**

Design and construct a transit-oriented development using an existing building to create administrative offices for Treasure Valley Transit, and a central transportation and community services hub in an economically depressed area in the City of Nampa. Other aspects of the project include an expanded network of local complete streets, pedestrian and bicycle improvements, and transit linkages. Funds are currently for design and property acquisition only. Construction is considered "unfunded." Construction funding will be added as costs and the location are determined, and funds become available. Companioned with KN 20789 and KN 20136d.

Funding S	ource FTA 53	311	Pro	gram T	ransit Capital		Local Match 20.00%			
Cost Year*	Preliminary Engineering	Preliminary Engineering Consulting	Right-of-Way	Utilities	Construction Engineering	Construction	Total	Federal Share	Local Share	
2021	0	384	0	0	0	0	384	307	77	
Fund Totals:	\$0	\$384	\$0	\$0	\$0	\$0	\$384	\$307	\$77	

#### Transit - Nampa Transit-Oriented Development, Property, TVT

Regionally Significant: Inflated Inflated Inflated IIP Achievement:

Key #: 20136d

Requesting Agency: Treasure Valley Transit

Project Year: 2020

Total Previous Allocations: \$0 Total Programmed Budget: \$1,125 Total Cost (Prev. + Prog.): \$1,125

#### **Project Description**

Design and construct a transit-oriented development using an existing building to create administrative offices for Treasure Valley Transit, and a central transportation and community services hub in an economically depressed area in the City of Nampa. Other aspects of the project include an expanded network of local complete streets, pedestrian and bicycle improvements, and transit linkages. These funds are currently for property acquisition only. Construction is considered "unfunded." Construction funding will be added as costs and the location are determined, and funds become available. Companioned with KN 20789 and KN 19380a.

<b>Funding So</b>	ource FTA 53	39 R	Pro	gram T	ransit Capital		Local Match 20.00%			
Cost Year*	Preliminary Engineering	Preliminary Engineering Consulting	Right-of-Way	Utilities	Construction Engineering	Construction	Total	Federal Share	Local Share	
2021	0	0	1,125	0	0	0	1,125	900	225	
Fund Totals:	\$0	\$0	\$1,125	\$0	\$0	\$0	\$1,125	\$900	\$225	



#### Transit - Operations - Fixed Route and Mobility Management, Nampa Area, VRT

Regionally Significant: Inflated Inflated IIP Achievement:

Key #: 18786

Requesting Agency: Valley Regional Transit

Project Year: 2021-2026
Total Previous Allocations: \$0
Total Programmed Budget: \$10,900
Total Cost (Prev. + Prog.): \$10,900



**Project Description** 

Provide for fixed route and mobility management operations and services in the Nampa Urbanized Area. See Valley Regional Transit's Program of Projects for more details.

Funding S	ource FTA 53	807 SU	Pro	gram T	ransit Operatio	ons	Local Match 50.00%			
Cost Year*	Preliminary Engineering	Preliminary Engineering Consulting	Right-of-Way	Utilities	Construction Engineering	Construction	Total	Federal Share	Local Share	
2021	0	0	0	0	0	1,726	1,726	863	863	
2022	0	0	0	0	0	1,762	1,762	881	881	
2023	0	0	0	0	0	1,796	1,796	898	898	
2024	0	0	0	0	0	1,834	1,834	917	917	
2025	0	0	0	0	0	1,872	1,872	936	936	
2026	0	0	0	0	0	1,910	1,910	955	955	
Fund Totals:	\$0	\$0	\$0	\$0	\$0	\$10,900	\$10,900	\$5,450	\$5,450	

#### Transit - Operations - Mobility Management, Boise Area, VRT

Regionally Significant: Inflated TIP Achievement:

Key #: 19041

Requesting Agency: Valley Regional Transit

Project Year: 2021-2026 Total Previous Allocations: \$0 Total Programmed Budget: \$4,284 Total Cost (Prev. + Prog.): \$4,284

**Project Description** 

Provide operations for mobility management programs in the Boise Urbanized Area. See Valley Regional Transit's Program of Projects for more details.

Funding S	ource FTA 53	807 LU	Pro	gram T	ransit Operatio	ons	Local Match 50.00%			
Cost Year*	Preliminary Engineering	Preliminary Engineering Consulting	Right-of-Way	Utilities	Construction Engineering	Construction	Total	Federal Share	Local Share	
2021	0	0	0	0	0	714	714	357	357	
2022	0	0	0	0	0	714	714	357	357	
2023	0	0	0	0	0	714	714	357	357	
2024	0	0	0	0	0	714	714	357	357	
2025	0	0	0	0	0	714	714	357	357	
2026	0	0	0	0	0	714	714	357	357	
Fund Totals:	\$0	\$0	\$0	\$0	\$0	\$4,284	\$4,284	\$2,142	\$2,142	



# Transit - Preventive Maintenance and Demand Response, Nampa Area, VRT

Regionally Significant: Inflated TIP Achievement:

Key #: 18914

Requesting Agency: Valley Regional Transit

Project Year: 2021-2026 Total Previous Allocations: \$0 Total Programmed Budget: \$3,436 Total Cost (Prev. + Prog.): \$3,436



**Project Description** 

Provide preventive maintenance and complementary paratransit to sustain vehicle and facility safety and security in the Nampa Urbanized Area. See Valley Regional Transit's Program of Projects for more details.

Funding S	ource FTA 53	07 SU	Pro	gram T	ransit Capital	Local Match 20.00%			
Cost Year*	Preliminary Engineering	Preliminary Engineering Consulting	Right-of-Way	Utilities	Construction Engineering	Construction	Total	Federal Sha	re Local Share
2021	0	0	0	0	0	538	538	430	108
2022	0	0	0	0	0	551	551	441	110
2023	0	0	0	0	0	565	565	452	113
2024	0	0	0	0	0	579	579	463	116
2025	0	0	0	0	0	594	594	475	119
2026	0	0	0	0	0	609	609	487	122
Fund Totals:	\$0	\$0	\$0	\$0	\$0	\$3,436	\$3,436	\$2,749	\$687

#### Transit - Preventive Maintenance and Paratransit, Boise Area, VRT

Regionally Significant: Inflated <u>TIP Achievement:</u>

Key #: 19137


Requesting Agency: Valley Regional Transit

Project Year: 2021-2026
Total Previous Allocations: \$0
Total Programmed Budget: \$21,908
Total Cost (Prev. + Prog.): \$21,908

**Project Description** 

Provide preventive maintenance and complementary paratransit operation services to sustain vehicle and facility safety and security in the Boise Urbanized Area. See Valley Regional Transit's Program of Projects for more details.

<b>Funding S</b>	ource FTA 53	807 LU	Pro	gram T	ransit Capital	Local Match 20.00%			
Cost Year*	Preliminary Engineering	Preliminary Engineering Consulting	Right-of-Way	Utilities	Construction Engineering	Construction	Total	Federal Share	Local Share
2021	0	0	0	0	0	3,499	3,499	2,799	700
2022	0	0	0	0	0	3,558	3,558	2,846	712
2023	0	0	0	0	0	3,618	3,618	2,894	724
2024	0	0	0	0	0	3,680	3,680	2,944	736
2025	0	0	0	0	0	3,744	3,744	2,995	749
2026	0	0	0	0	0	3,809	3,809	3,047	762
Fund Totals:	\$0	\$0	\$0	\$0	\$0	\$21,908	\$21,908	\$17,526	\$4,382



#### Transit - Purchase of Service, Rural Areas, TVT

Regionally Significant: Inflated Inflated IIP Achievement:

Key #: 19464b

Requesting Agency: Treasure Valley Transit

Project Year: 2021-2022 Total Previous Allocations: \$0 Total Programmed Budget: \$353 Total Cost (Prev. + Prog.): \$353



**Project Description** 

Provide transportation services through Treasure Valley Transit in rural areas of Southwest Idaho, including Canyon County, for services in FY2021 and FY2022. Additional details about this program are included in ITD's programming documents.

Funding S	ource FTA 53	310 R	Pro	gram Tı	ransit Capital		Local Match 20.00%			
Cost Year*	Preliminary Engineering	Preliminary Engineering Consulting	Right-of-Way	Utilities	Construction Engineering	Construction	Total	Federal Share	Local Share	
2021	0	0	0	0	0	176	176	141	35	
2022	0	0	0	0	0	177	177	142	35	
Fund Totals:	\$0	\$0	\$0	\$0	\$0	\$353	\$353	\$282	\$71	

#### Transit - Rolling Stock and Infrastructure, Boise Area, VRT - FY2020

Regionally Significant: Inflated Inflated IIP Achievement:

Key #: 22509

Requesting Agency: Valley Regional Transit


Project Year: 2020

Total Previous Allocations: \$0
Total Programmed Budget: \$3,750
Total Cost (Prev. + Prog.): \$3,750

**Project Description** 

Funds will be used to replace rolling stock as outlined in the Transit Asset Management Plan, expand rolling stock, and add electric charging stations in the Boise Urbanized Area.

Funding S	ource FTA 53	339 (c)	Pro	gram T	ransit Capital		Local Match 20.00%			
Cost Year*	Preliminary Engineering	Preliminary Engineering Consulting	Right-of-Way	Utilities	Construction Engineering	Construction	Total	Federal Share	Local Share	
2021	0	0	0	0	0	3,750	3,750	3,000	750	
Fund Totals:	\$0	\$0	\$0	\$0	\$0	\$3,750	\$3,750	\$3,000	\$750	



#### Transit - Rolling Stock, Infrastructure, and Technology, Boise Area, VRT

Regionally Significant:

Inflated

**TIP Achievement:** 

Key #: 18788

Transit Asset Management

Requesting Agency: Valley Regional Transit

Project Year: 2021-2026
Total Previous Allocations: \$0
Total Programmed Budget: \$2,270
Total Cost (Prev. + Prog.): \$2,270



**Project Description** 

Fund capital replacement (identified in the Transit Asset Management Plan) or expansion projects, such as rolling stock, infrastructure, and technology, in the Boise Urbanized Area.

Funding S	ource FTA 53	807 LU	Pro	gram T	ransit Capital		Local Match 20.00%			
Cost Year*	Preliminary Engineering	Preliminary Engineering Consulting	Right-of-Way	Utilities	Construction Engineering	Construction	Total	Federal Sha	re Local Share	
2021	0	0	0	0	0	679	679	543	136	
2022	0	0	0	0	0	503	503	402	101	
2023	0	0	0	0	0	413	413	330	83	
2024	0	0	0	0	0	320	320	256	64	
2025	0	0	0	0	0	226	226	181	45	
2026	0	0	0	0	0	129	129	103	26	
Fund Totals:	\$0	\$0	\$0	\$0	\$0	\$2,270	\$2,270	\$1,816	\$454	

#### Transit - Rolling Stock, Infrastructure, and Technology, Boise Area, VRT

Regionally Significant:

Key #: 19122

Inflated

**TIP Achievement:** 

Transit Asset Management

Requesting Agency: Valley Regional Transit


Project Year: 2021-2026

Total Previous Allocations: \$898 Total Programmed Budget: \$5,014 Total Cost (Prev. + Prog.): \$5,912

**Project Description** 

Fund capital replacement (identified in the Transit Asset Management Plan) or expansion projects, such as rolling stock, infrastructure, and technology, in the Boise Urbanized Area.

<b>Funding S</b>	ource FTA 53	39 LU	Pro	gram T	ransit Capital		Local Match 20.00%			
Cost Year*	Preliminary Engineering	Preliminary Engineering Consulting	Right-of-Way	Utilities	Construction Engineering	Construction	Total	Federal Share	Local Share	
2021	0	0	0	0	0	1,544	1,544	1,235	309	
2022	0	0	0	0	0	694	694	555	139	
2023	0	0	0	0	0	694	694	555	139	
2024	0	0	0	0	0	694	694	555	139	
2025	0	0	0	0	0	694	694	555	139	
2026	0	0	0	0	0	694	694	555	139	
Fund Totals:	\$0	\$0	\$0	\$0	\$0	\$5,014	\$5,014	\$4,011	\$1,003	



# Transit - Rolling Stock, Infrastructure, and Technology, Boise Area, VRT - FY202

Regionally Significant:

✓ Inflated

**TIP Achievement:** 

Key #: 18905

Transit Asset Management

Requesting Agency: Valley Regional Transit

Project Year: 2021

Total Previous Allocations: \$0 Total Programmed Budget: \$2,496 Total Cost (Prev. + Prog.): \$2,496

**Project Description** 

Fund capital replacement projects, such as rolling stock, infrastructure, and technology, identified in the Transit Asset Management Plan in FY2021 in the Boise Urbanized Area.

Funding S	ource STBG-	ТМА	Pro	gram Lo	agement	Local Match 7.34%			
Cost Year*	Preliminary Engineering	Preliminary Engineering Consulting	Right-of-Way	Utilities	Construction Engineering	Construction	Total	Federal Share	Local Share
2021	0	0	0	0	0	2,496	2,496	2,313	183
Fund Totals:	\$0	\$0	\$0	\$0	\$0	\$2,496	\$2,496	\$2,313	\$183

#### Transit - Rolling Stock, Infrastructure, and Technology, Boise Area, VRT - FY202

Regionally Significant:

✓ Inflated

**TIP Achievement:** 

Transit Asset Management

Requesting Agency: Valley Regional Transit

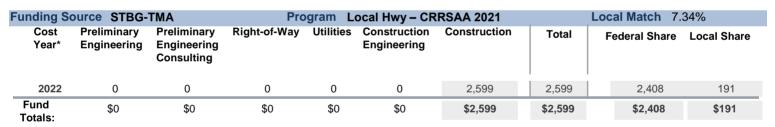
Project Year: 2022

Key#: 19763

Total Previous Allocations: \$0
Total Programmed Budget: \$3,117
Total Cost (Prev. + Prog.): \$3,117

**Project Description** 

Fund capital replacement projects, such as rolling stock, infrastructure, and technology, identified in the Transit Asset Management Plan in FY2022 in the Boise Urbanized Area.



Funding S	ource STBG-	TMA	Program Local Hwy - Transportation Management   Local Match 7.34%						
Cost Year*	Preliminary Engineering	Preliminary Engineering Consulting	Right-of-Way	Utilities	Construction Engineering	Construction	Total	Federal Share	Local Share
2022	0	0	0	0	0	518	518	480	38
Fund Totals:	\$0	\$0	\$0	\$0	\$0	\$518	\$518	\$480	\$38



#### Transit - Rolling Stock, Infrastructure, and Technology, Boise Area, VRT – FY202

Regionally Significant:

✓ Inflated

**TIP Achievement:** 

Key #: 19950

Transit Asset Management Requesting Agency: Valley Regional Transit

Project Year: 2023

**Total Previous Allocations: \$0 Total Programmed Budget: \$0** Total Cost (Prev. + Prog.): \$0

**Project Description** 

Fund capital replacement projects, such as rolling stock, infrastructure, and technology, identified in the Transit Asset Management Plan in FY2023 in the Boise Urbanized Area.

Funding S	ource STBG-	TMA	Pro	gram L	ocal Hwy - Tra	agement	Local Match 7.34%		
Cost Year*	Preliminary Engineering	Preliminary Engineering Consulting	Right-of-Way	Utilities	Construction Engineering	Construction	Total	Federal Share	Local Share
2023	0	0	0	0	0	0	0	0	0
Fund Totals:	\$0	\$0	\$0	\$0	\$0	\$0	\$0	\$0	\$0

#### Transit - Rolling Stock, Infrastructure, and Technology, Boise Area, VRT - FY202

Regionally Significant:

✓ Inflated

**TIP Achievement:** 

Key #: 20659

Transit Asset Management

Requesting Agency: Valley Regional Transit

Project Year: 2024

**Total Previous Allocations: \$0 Total Programmed Budget: \$1,500** Total Cost (Prev. + Prog.): \$1,500

**Project Description** 

Fund capital replacement projects, such as rolling stock, infrastructure, and technology, identified in the Transit Asset Management Plan in FY2024 in the Boise Urbanized Area.

Funding S	ource STBG-	TMA	Pro	gram L	ocal Hwy - Tra	nsportation Mai	nagement	Local Match 7.34%		
Cost Year*	Preliminary Engineering	Preliminary Engineering Consulting	Right-of-Way	Utilities	Construction Engineering	Construction	Total	Federal Share	Local Share	
2024	0	0	0	0	0	1,500	1,500	1,390	110	
Fund Totals:	\$0	\$0	\$0	\$0	\$0	\$1,500	\$1,500	\$1,390	\$110	



#### Transit - Rolling Stock, Infrastructure, and Technology, Boise Area, VRT – FY202

Regionally Significant: Inflated IIP Achievement:

Key #: 21903

Requesting Agency: Valley Regional Transit

Project Year: 2025

Total Previous Allocations: \$0
Total Programmed Budget: \$1,470
Total Cost (Prev. + Prog.): \$1,470

**Project Description** 

Fund capital replacement projects, such as rolling stock, infrastructure, and technology, identified in the Transit Asset Management Plan in FY2025 in the Boise Urbanized Area.

Funding S	ource STBG-	TMA	Pro	gram L	nagement	Local Match 7.34%			
Cost Year*	Preliminary Engineering	Preliminary Engineering Consulting	Right-of-Way	Utilities	Construction Engineering	Construction	Total	Federal Share	Local Share
2025	0	0	0	0	0	1,470	1,470	1,362	108
Fund Totals:	\$0	\$0	\$0	\$0	\$0	\$1,470	\$1,470	\$1,362	\$108

#### Transit - Rolling Stock, Infrastructure, and Technology, Boise Area, VRT - FY202

Regionally Significant: Inflated <u>TIP Achievement:</u>

Key #: 22393

Requesting Agency: Valley Regional Transit

Project Year: 2026

Total Previous Allocations: \$0 Total Programmed Budget: \$1,470 Total Cost (Prev. + Prog.): \$1,470

**Project Description** 

Fund capital replacement projects, such as rolling stock, infrastructure, and technology, identified in the Transit Asset Management Plan in FY2026 in the Boise Urbanized Area.

Funding S	ource STBG-	TMA	Pro	gram L	agement	Local Match 7.34%			
Cost Year*	Preliminary Engineering	Preliminary Engineering Consulting	Right-of-Way	Utilities	Construction Engineering	Construction	Total	Federal Share	Local Share
2026	0	0	0	0	0	1,470	1,470	1,362	108
Fund Totals:	\$0	\$0	\$0	\$0	\$0	\$1,470	\$1,470	\$1,362	\$108



#### Transit - Rolling Stock, Infrastructure, and Technology, Boise Area, VRT – FY202

Regionally Significant: ✓ Inflated **TIP Achievement:** 

Key #: 22815

Requesting Agency: Valley Regional Transit

Project Year: 2027

**Total Previous Allocations: \$0** Total Programmed Budget: \$1.470 Total Cost (Prev. + Prog.): \$1,470

**Project Description** 

Fund capital replacement projects, such as rolling stock, infrastructure, and technology, identified in the Transit Asset Management Plan in 2027 in the Boise Urbanized Area.

Funding S	ource STBG-	TMA	Pro	gram L	nagement	Local Match 7.34%			
Cost Year*	Preliminary Engineering	Preliminary Engineering Consulting	Right-of-Way	Utilities	Construction Engineering	Construction	Total	Federal Share	Local Share
2027	0	0	0	0	0	1,470	1,470	1,362	108
Fund Totals:	\$0	\$0	\$0	\$0	\$0	\$1,470	\$1,470	\$1,362	\$108

#### Transit - Rolling Stock, Infrastructure, and Technology, Nampa Area, VRT

Regionally Significant:

Key #: 18781

☐ Inflated

**TIP Achievement:** 

Requesting Agency: Valley Regional Transit

Project Year: 2021-2026 **Total Previous Allocations: \$0** Total Programmed Budget: \$2,704 Total Cost (Prev. + Prog.): \$2,704

**Project Description** 

Fund capital replacement, identified in the Transit Asset Management Plan, or expansion projects, such as rolling stock, infrastructure, and technology, in the Nampa Urbanized Area.

Transit Asset Management

<b>Funding S</b>	ource FTA 53	307 SU	Pro	gram T	ransit Capital		Local Match 20.00%			
Cost Year*	Preliminary Engineering	Preliminary Engineering Consulting	Right-of-Way	Utilities	Construction Engineering	Construction	Total	Federal Share	Local Share	
2021	0	0	0	0	0	610	610	488	122	
2022	0	0	0	0	0	548	548	438	110	
2023	0	0	0	0	0	485	485	388	97	
2024	0	0	0	0	0	420	420	336	84	
2025	0	0	0	0	0	355	355	284	71	
2026	0	0	0	0	0	286	286	229	57	
Fund Totals:	\$0	\$0	\$0	\$0	\$0	\$2,704	\$2,704	\$2,163	\$541	



# Transit - Rolling Stock, Infrastructure, and Technology, Nampa Area, VRT

Regionally Significant:

Inflated

**TIP Achievement:** 

Key #: 20136e

Transit Asset Management Requesting Agency: Valley Regional Transit

Project Year: 2023-2026 **Total Previous Allocations: \$0** Total Programmed Budget: \$1.544

Total Cost (Prev. + Prog.): \$1,544

**Project Description** 

Fund capital replacement (identified in the Transit Asset Management Plan) or expansion projects, such as rolling stock, infrastructure, and technology, in the Nampa Urbanized Area.

Funding S	ource FTA 53	39 SU	Pro	gram T	ransit Capital		Local Match 20.00%			
Cost Year*	Preliminary Engineering	Preliminary Engineering Consulting	Right-of-Way	Utilities	Construction Engineering	Construction	Total	Federal Share	Local Share	
2023	0	0	0	0	0	386	386	309	77	
2024	0	0	0	0	0	386	386	309	77	
2025	0	0	0	0	0	386	386	309	77	
2026	0	0	0	0	0	386	386	309	77	
Fund Totals:	\$0	\$0	\$0	\$0	\$0	\$1,544	\$1,544	\$1,235	\$309	

#### Transit - State Street Premium Corridor, Part 1, Boise Area, VRT

Regionally Significant: <a></a> Inflated **TIP Achievement:** 

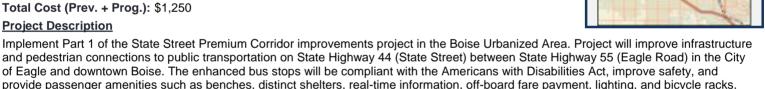
Key #: 23178

Requesting Agency: Valley Regional Transit

Project Year: 2022

**Total Previous Allocations: \$0 Total Programmed Budget: \$1,250** Total Cost (Prev. + Prog.): \$1,250

**Project Description** 



<b>Funding So</b>	ource FTA 53	07 LU	Pro	gram Tı	ransit Capital		Local Match 20.00%			
Cost Year*	Preliminary Engineering	Preliminary Engineering Consulting	Right-of-Way	Utilities	Construction Engineering	Construction	Total	Federal Share	Local Share	
2022	0	250	0	0	0	1,000	1,250	1,000	250	
Fund Totals:	\$0	\$250	\$0	\$0	\$0	\$1,000	\$1,250	\$1,000	\$250	



valley regional transit

# Transit - State Street Premium Corridor, Part 2, Boise Area, VRT

Regionally Significant: <a href="#">Inflated</a> <a href="#">Inflated</a> <a href="#">IIP Achievement:</a>

Key #: 23179

Requesting Agency: Valley Regional Transit

Project Year: 2023

Total Previous Allocations: \$0 Total Programmed Budget: \$5,882 Total Cost (Prev. + Prog.): \$5,882

#### **Project Description**

Implement Part 2 of the State Street Premium Corridor improvements project in the Boise Urbanized Area. Project will include deployment of real-time information, off-board fare payment, reaised platforms, and necessary pullouts to accommodate all bus stops along State Highway 44 (State Street) between State Highway 55 (Eagle Road) in the City of Eagle and downtown Boise. Improvements will also include bus stop and vehicle branding.

Funding S	ource Local F	Participating	Pro	gram T	ransit Capital	Local Match 100.00%				
Cost Year*	Preliminary Engineering	Preliminary Engineering Consulting	Right-of-Way	Utilities	Construction Engineering	Construction	Total	Federal Share	Local Share	
2023	0	0	0	0	0	5,882	5,882	0	5,882	
Fund Totals:	\$0	\$0	\$0	\$0	\$0	\$5,882	\$5,882	\$0	\$5,882	

#### Transit - Vehicle Replacements, Rural Areas, TVT

Regionally Significant: Inflated Inflated IIP Achievement:

Key#: 20136b

Transit Asset Management

Requesting Agency: Treasure Valley Transit

Project Year: 2021

Total Previous Allocations: \$0 Total Programmed Budget: \$473 Total Cost (Prev. + Prog.): \$473

#### **Project Description**

Purchase replacement transit vehicles that are currently operating fixed route and demand response services within rural areas of District 3. Additional details about this program are included in ITD's programming documents.

Funding S	ource FTA 53	39 R	Pro	gram T	ransit Capital		Local Match 20.00%			
Cost Year*	Preliminary Engineering	Preliminary Engineering Consulting	Right-of-Way	Utilities	Construction Engineering	Construction	Total	Federal Share	Local Share	
2021	0	0	0	0	0	473	473	378	95	
Fund Totals:	\$0	\$0	\$0	\$0	\$0	\$473	\$473	\$378	\$95	



Meridian

Bois

#### US 20/26 (Chinden), I-84 to Middleton Road, Canyon County

Regionally Significant: <a href="#">Inflated</a> <a href="#">TIP Achievement:</a>

Key #: 22165
Requesting Agency: ITD
Project Year: 2022

Pavement Safety

NHS-LOTTR

Total Previous Allocations: \$225

**Total Programmed Budget:** \$50,940 **Total Cost (Prev. + Prog.):** \$51,165

**Project Description** 

Widen US 20/26 (Chinden Boulevard) from Interstate 84 to Middleton Road to six lanes in the City of Caldwell. Work includes a continuous median traffic seperator with u-turn opportunities, and installation of two additional traffic signals.

Funding So	ource TECM		Pro	gram S	tate Hwy - Safe	ety & Capacity (	Capacity)	Local Match 100.00%		
Cost Year*	Preliminary Engineering	Preliminary Engineering Consulting	Right-of-Way	Utilities	Construction Engineering	Construction	Total	Federal Share	Local Share	
2021	200	2,000	11,000	0	0	0	13,200	0	13,200	
2022	0	0	0	0	0	37,740	37,740	0	37,740	
Fund Totals:	\$200	\$2,000	\$11,000	\$0	\$0	\$37,740	\$50,940	\$0	\$50,940	

# US 20/26 (Chinden), Linder Road to Locust Grove, Meridian and Eagle

Regionally Significant: Inflated TIP Achievement:

Key #: 20594

Requesting Agency: Private Developer

Project Year: 2020

Total Previous Allocations: \$894
Total Programmed Budget: \$9,480
Total Cost (Prev. + Prog.): \$10,374

**Project Description** 

Widen US 20/26 (Chinden Boulevard) from Linder Road to Locust Grove Road in the Cities of Meridian and Eagle. An additional lane in both directions will improve congestion issues. Work also includes improvements to existing intersections. Project is funded and constructed by a private developer using State Tax Anticipated Revenue (STAR) funds.

Funding S	ource STAR		Pro	gram E	xternal to ITD	Financials		Local Match 100.00%		
Cost Year*	Preliminary Engineering	Preliminary Engineering Consulting	Right-of-Way	Utilities	Construction Engineering	Construction	Total	Federal Share	Local Share	
2021	0	0	1,000	0	0	8,480	9,480	0	9,480	
Fund Totals:	\$0	\$0	\$1,000	\$0	\$0	\$8,480	\$9,480	\$0	\$9,480	



# US 20/26 (Chinden), Phyllis Canal Bridge to SH-16, Ada County

Regionally Significant: <a href="#">Inflated</a> <a href="#">TIP Achievement:</a>

Key #: 20367
Requesting Agency: ITD
Project Year: 2023

Safety
Pavement
NHS-LOTTR

Total Previous Allocations: \$350 Total Programmed Budget: \$12,647 Total Cost (Prev. + Prog.): \$12,997

**Project Description** 

Widen US 20/26 (Chinden Boulevard) from the Phyllis Canal Bridge (just west of Star Road) to State Highway 16 in Ada County. The project will add one additional lane in both directions and add bicycle and pedestrian facilities.

Funding S	ource TECM		Pro	gram S	tate Hwy - Safe	ety & Capacity (	Capacity)	Local Match 100.00%		
Cost Year*	Preliminary Engineering	Preliminary Engineering Consulting	Right-of-Way	Utilities	Construction Engineering	Construction	Total	Federal Share	Local Share	
2021	30	0	3,700	0	0	0	3,730	0	3,730	
2022	153	14	0	0	0	0	167	0	167	
2023	0	0	0	0	794	7,956	8,750	0	8,750	
Fund Totals:	\$183	\$14	\$3,700	\$0	\$794	\$7,956	\$12,647	\$0	\$12,647	

# US 20/26 (Chinden), Phyllis Canal Bridge, Rehabilitation, near Meridian

Regionally Significant: <a href="#">Inflated</a> <a href="#">TIP Achievement:</a>

**Key #: 20227** Bridge

Requesting Agency: ITD Project Year: 2023

Total Previous Allocations: \$750
Total Programmed Budget: \$3,801
Total Cost (Prev. + Prog.): \$4,551

**Project Description** 

Replace a culvert on US 20/26 (Chinden Boulevard) at the Phyllis Canal near the City of Meridian due to restrictions for freight.

Funding S	ource NHPP		Pro	gram S	tate Hwy - Brid	lge Restoration	Local Match 7.34%			
Cost Year*	Preliminary Engineering	Preliminary Engineering Consulting	Right-of-Way	Utilities	Construction Engineering	Construction	Total	Federal Share	Local Share	
2021	0	150	0	0	0	0	150	139	11	
2023	0	0	0	0	285	3,366	3,651	3,383	268	
Fund Totals:	\$0	\$150	\$0	\$0	\$285	\$3,366	\$3,801	\$3,522	\$279	



#### US 20/26 (Chinden), SH-16 to Linder Road, Ada County

Regionally Significant: <a href="#">Inflated</a> Inflated <a href="#">TIP Achievement:</a>

Key #: 21858

Requesting Agency: Private Developer

Project Year: 2019-2021

Total Previous Allocations: \$21,790 Total Programmed Budget: \$3,021 Total Cost (Prev. + Prog.): \$24,811 I IP Achievement:

Pavement Safety

NHS-LOTTR



#### **Project Description**

Widen US Highway 20/26 (Chinden Boulevard) from State Highway 16 to the existing five-lane section, approximately 700 feet to the west of Linder Road to five lanes (two through lanes in each direction and a two way left center turn lane). The project will include turn lanes and raised medians where necessary. Project funded and constructed by the developer of the Costco shopping center using State Tax Anticipated Revenue (STAR) financing.

<b>Funding So</b>	ource STAR		Pro	gram H	wy - Local Par	tnerships		Local Match 100.00%		
Cost Year*	Preliminary Engineering	Preliminary Engineering Consulting	Right-of-Way	Utilities	Construction Engineering	Construction	Total	Federal Share	Local Share	
2021	-5	0	3,026	0	0	0	3,021	0	3,021	
Fund Totals:	(\$5)	\$0	\$3,026	\$0	\$0	\$0	\$3,021	\$0	\$3,021	

#### US 20/26 and SH-44, Culvert Repair, Canyon County

Regionally Significant: Inflated IIP Achievement:

Key #: 22258

Requesting Agency: ITD Project Year: 2021

Total Previous Allocations: \$15 Total Programmed Budget: \$260 Total Cost (Prev. + Prog.): \$275

#### **Project Description**

Clean and line six culverts on US 20/26 (Chinden Boulevard) near Knott Lane, Northside Road, Madison Road, Prescott Lane (2), and CanAda Road in Canyon County; and one culvert on State Highway 44 (Main Street) near Cemetary Road in the City of Middleton to preserve and maintain the roadway infrastructure.

Funding	g Source State		Pro	gram S	tate Highway -	Safety		Local Match 100.00%		
Cos Yea		Preliminary Engineering Consulting	Right-of-Way	Utilities	Construction Engineering	Construction	Total	Federal Share	Local Share	
202	<b>21</b> 0	0	0	0	23	237	260	0	260	
Fund Totals	\$0	\$0	\$0	\$0	\$23	\$237	\$260	\$0	\$260	



#### US 20/26, Intersection Improvements, Canyon County

Regionally Significant: Inflated TIP Achievement:

Key #: 19415

Requesting Agency: ITD

**Project Year:** 

Total Previous Allocations: \$398 Total Programmed Budget: (\$223) Total Cost (Prev. + Prog.): \$175



Add improvements to turning radii for truck movements and minor widening and reestablish draining ditches along the US 20/26 corridor in Canyon County at Northside Boulevard and Franklin Boulevard.

Funding S	ource State		Pro	gram S	tate Highway -	Local Match 100.00%			
Cost Year*	Preliminary Engineering	Preliminary Engineering Consulting	Right-of-Way	Utilities	Construction Engineering	Construction	Total	Federal Share	Local Share
2021	-1	-32	0	0	-78	-112	-223	0	-223
Fund Totals:	(\$1)	(\$32)	\$0	\$0	(\$78)	(\$112)	(\$223)	\$0	(\$223)

#### US 20/26, Middleton Road to Star Road, Ada and Canyon Counties

Regionally Significant:

Inflated

**TIP Achievement:** 

Asset Management

Key #: 23337
Requesting Agency: ITD

**Project Year:** 

Total Previous Allocations: \$0
Total Programmed Budget: \$54,000
Total Cost (Prev. + Prog.): \$54,000

#### **Project Description**

Preliminary engineering and right-of-way acquisition to widen US 20/26 from Middleton Road in the City of Caldwell to Star Road in Ada County. Work will include widening the corridor from two lanes to five lanes (two through lanes each direction and a center turn lane). Intersection improvements will include signalization at the mile. Construction is currently unfunded.

Funding Source TECM			Pro	gram S	tate Hwy - Safe	apacity)	Local Match 100.00%		
Cost Year*	Preliminary Engineering	Preliminary Engineering Consulting	Right-of-Way	Utilities	Construction Engineering	Construction	Total	Federal Share	Local Share
2022	1,000	6,774	0	0	0	0	7,774	0	7,774
2023	0	5,226	28,274	0	0	0	33,500	0	33,500
2024	0	0	12,726	0	0	0	12,726	0	12,726
Fund Totals:	\$1,000	\$12,000	\$41,000	\$0	\$0	\$0	\$54,000	\$0	\$54,000



#### Ustick Road, Lake Avenue to I-84, Caldwell

Regionally Significant: Inflated **TIP Achievement:** 

Key #: CAL01

Requesting Agency: City of Caldwell

Project Year: 2021

**Total Previous Allocations: \$0 Total Programmed Budget: \$5.000** Total Cost (Prev. + Prog.): \$5,000

**NHS-LOTTR** 

Bridge

**Project Description** 

Widen Ustick Road from Lake Avenue to Interstate 84 in the City of Caldwell from three lanes to five lanes. Work includes curb, gutter, sidewalk, and bicycle lanes.

Funding S	ource Local (		Local Match 100.00%						
Cost Year*	Preliminary Engineering	Preliminary Engineering Consulting	Right-of-Way	Utilities	Construction Engineering	Construction	Total	Federal Share	Local Share
2021	0	0	0	0	0	5,000	5,000	0	5,000
Fund Totals:	\$0	\$0	\$0	\$0	\$0	\$5,000	\$5,000	\$0	\$5,000

#### Ustick Road, Ten Mile Road to Linder Road, Meridian

Regionally Significant:

☐ Inflated

**TIP Achievement:** 

Key #: RD207-24

Pavement NHS-LOTTR

Requesting Agency: ACHD

Project Year: 2025

Safety

**Total Previous Allocations: \$0 Total Programmed Budget: \$3,717** Total Cost (Prev. + Prog.): \$3,717

**Project Description** 

Widen Ustick Road from Ten Mile Road to Linder Road in the City of Meridian to five lanes. The projects includes curb, gutter, sidewalk, and a level three bicycle faility. The concept-level design will further clarify the scope of the project.

Funding Source Local (Regionally Significant) Program Hwy - Local Partnerships Local Match 100.00%									
Cost Year*	Preliminary Engineering	Preliminary Engineering Consulting	Right-of-Way	Utilities	Construction Engineering	Construction	Total	Federal Share	Local Share
2021	0	100	0	0	0	0	100	0	100
2022	0	292	0	0	0	0	292	0	292
2023	0	0	140	0	0	0	140	0	140
2025	0	0	0	0	0	3,185	3,185	0	3,185
Fund Totals:	\$0	\$392	\$140	\$0	\$0	\$3,185	\$3,717	\$0	\$3,717



# Western Heritage Byway, Swan Falls Road, ACHD

Regionally Significant: Inflated **TIP Achievement:** 

Key #: 22600

Safety

Requesting Agency: ACHD Project Year: 2024-2025 **Total Previous Allocations: \$0** Total Programmed Budget: \$5,342 Total Cost (Prev. + Prog.): \$5,342

**Project Description** 

Add five-foot shoulders to Swan Falls Road from just north of Initial Point Road to the southern terminus of the roadway using Federal Lands Access Program funds. Project will also improve accessibility to Bureau of Land Management facilities. Project managed by Western Federal Lands.

Funding Source FLAP			Pro	gram H		Local Match 7.34%			
Cost Year*	Preliminary Engineering	Preliminary Engineering Consulting	Right-of-Way	Utilities	Construction Engineering	Construction	Total	Federal Share	Local Share
2021	0	200	0	0	0	0	200	185	15
2022	0	226	0	0	0	0	226	209	17
2023	0	146	0	0	0	0	146	135	11
2024	0	206	0	0	0	3,620	3,826	3,545	281
2025	0	0	0	0	539	405	944	875	69
Fund Totals:	\$0	\$778	\$0	\$0	\$539	\$4,025	\$5,342	\$4,950	\$392